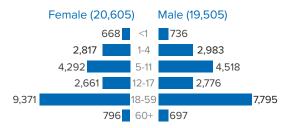


November 2018

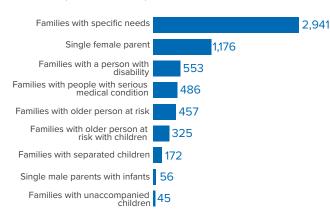
Refugees (individuals) by age and gender breakdown (Source: RRRC/UNHCR)



Trend of new arrivals (individuals) in 2018 (Source: RRRC/UNHCR)



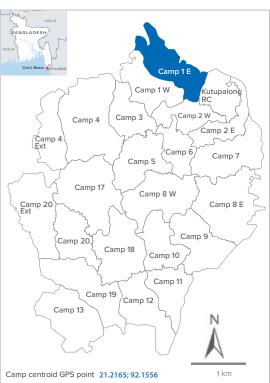
Refugees (HHs) with specific needs (Source: RRRC/UNHCR)



Shamimul Haq Pavel paveladmin24@gmail.com; camp3rrrc@gmail.com +880 17 1331 4757/18 4746 6803 **SMS** Agency **BRAC** Roberts Sila Muthini rs.muthini@brac.net +880 18 4745 5995 Camp area 633,583 sq.m Total households 9.239 Total individuals 40,110 Population density 12 (sq.m per person) Children under 17 yrs. 21,451 2 Elephant watch towers Fire points 30 Information points 2 2 Distribution centers 0 Police posts 238 Refugees (individuals) relocated from the camp

RRRC

Camp in Charge



Site Management (SM) (Source: UNHCR/BRAC)

Camp coordination meeting	Bi-weekly
■ Emergency response coordination meeting	Weekly
Presence of service monitoring agency	Yes
■ Feedback / complaint mechanism functioning	Yes
Safety Unit Volunteer (SUVs) functioning	Yes
 No. of partners reached by CCCM trainings 	22
No. of refugees committees	1

No. of partners' presence by sector (37) Protection (Source: Protection Sector/BRAC)

Source	. Sector/Sub-Sector 4vvs, i	BRAC)
	Site Management	BRAC
	Protection	TAI, HI, COAST, MUKTI, WC, BITA, SCI, CARE, CSI
*1	GBV	RTMI, TAI, MUKTI, COAST
1	Child Protection	COAST, MUKTI
	Shelter	BRAC
7	WASH	BRAC, ACF, CCDB, COAST, TDH, BGS, CARE, ICCO, MoDMR, OBAT, SHED
*	NFIs/CRIs	BDRCS, CCDB
©	Nutrition	TDH, BRAC, GK/MI
***	Health	RTMI, HI, HTN, FRIENDSHIP, BRAC, OH, HF, WHO, PSTC, GO
	Education	CODEC, SS, MUKTI, YPSA, PLAN, COAST
b	Food Security	WFP, MUKTI
· P	Environment	IUCN, BRAC
	Δssessment	HELVETAS/REACH, NPM/IOM

No. of child friendly spaces	10
No. of multipurpose centres	1
No. of community centers	1
No. of women friendly spaces	1
No. of individuals benefitting from life skills and resilience programme	0
No. of individuals at risk of GBV receiving PSS services	4,826
No. of individuals participating in GBV prevention programs	9,121
No. of individuals benefitting from legal assistance/ counselling	14
Presence of camp protection focal point	Yes

Camp Profile focused on the effective & efficient rolling out coordination and good governance at camp level, continuity and measuring of services & its minimum standard as being agreed by the respective sectors.

The data used in the camp profile have been extracted from secondary and tertiary sources such as ISCG/Sector/WGs,

UN Agencies, SMS Agencies and regular or periodic assessment and subject to change

November 2018



Shelter/Site Infrastructure/NFI

(Source: Shelter Sector, UNHCR)

	% of HHs received upgraded shelter kits	106
	No. of HHs received tie-down kits	8,609
	No. of HHs received LPG assistance (Stove+Cylinder)	668
	No. of HHs received solar lamp	1,260
	No. of street lights installed	60
	No. of functioning street lights	19
	Bridge construction (Bamboo/Culvert) (m.)	16
	Retaining wall construction (running m.)	1,416
	Footpath/Pathway construction (running m.)	TBC
	Drainage construction (running m.)	10,238
	Stair construction (running m.)	1,458
-	WASH (Source: REACH-9)	
	No. of water points	882
	No. of functional water points	726
	No. of latrines	1,540
•	No. of functional latrines	1,338

Health	(Source: Health Sector, UNHCR, Protection Sector)
No. of healt	h facilities

No. of health facilities	7
No. of children benefitted from psycho-social activities	10,463
No. of outpatients for medical consultations from the existing total health facility	158,991
No. of Community Health Workers (CHWs)	14

Education (Source: Education Sector)

No. of learning facilities established	134
% of children aged 3-5 enrolled in learning spaces	16
% of children aged 6-14 enrolled in learning spaces	23
% of children aged 15-17 enrolled in learning spaces	0
No. of teachers' received foundational teaching and content	136



No. of HHs received 14,019 general food distribution/e-vouchers

Site management service monitoring

Nutrition (Source: Nutrition Sector, BRAC)

No. of children screened and referred
No. of children treated with severe acute

No. of nutritional facilities

malnutrition

Secto	r	Indicator	Sector standard	October achievement	Current achievement
A	Site Management	Presence of camp manager/administrator	Yes/No	Yes	Yes
	Protection	% of persons benefitted from community based protection	100%	79%	100%
	Shelter	Usable area per person (sq.m)	20	12	12
-	WASH	No. of persons per water point	250	44	45
		No. of persons per latrine	20	23	26
	Health	No. of persons per health facility	6,000	6,680	5,730
	Education	% of children access to teaching & learning centre	100%	15%	39%
	Food Security	% of HHs received general food distribution/e-vouchers	100%	103%	152%

6

7,556

67



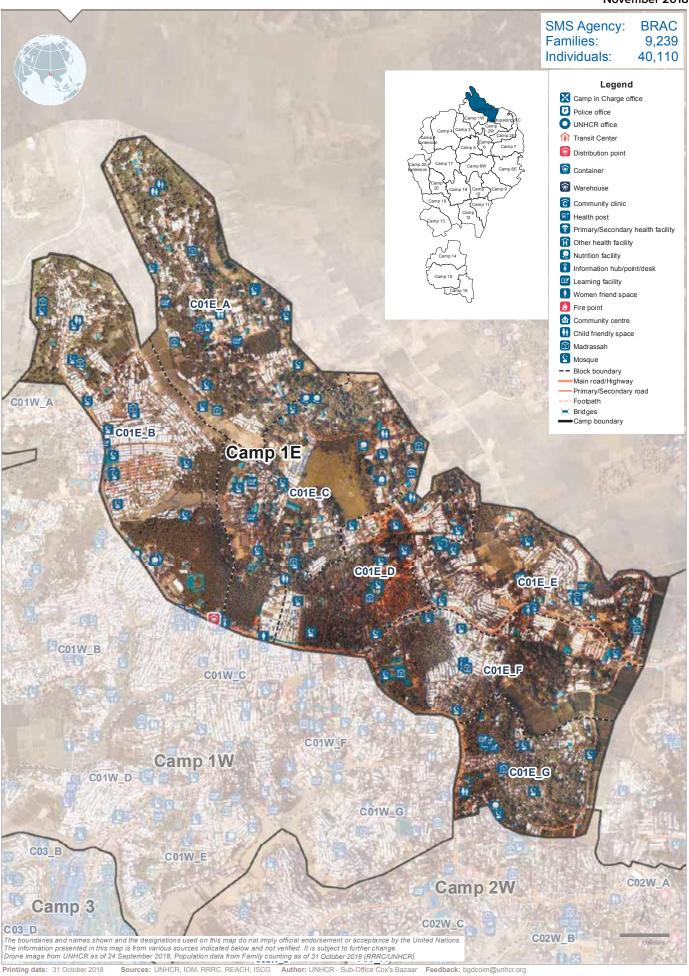
Less than 50%/minimum standard



50-80%/minimum standard

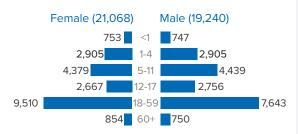




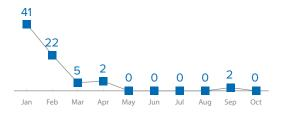


November 2018

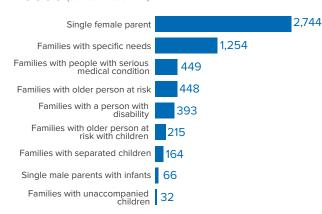
Refugees (individuals) by age and gender breakdown (Source: RRRC/UNHCR)



Trend of new arrivals (individuals) in 2018 (Source: RRRC/UNHCR)

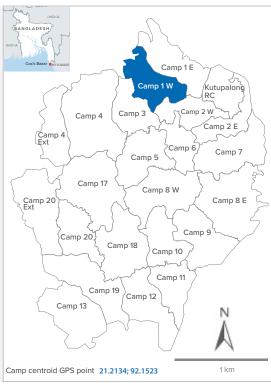


Refugees (HHs) with specific needs (Source: RRRC/UNHCR)



Camp in Charge Shamimul Haq Pavel paveladmin24@gmail.com; camp3rrrc@gmail.com +880 17 1331 4757/18 4746 6803 **SMS** Agency BRAC Joshua Ogola joshua.ogola@brac.net +880 17 0127 0940 534,394 sq.m Camp area 9,306 Total households Total individuals 40,308 Population density 10 (sq.m per person) 21,551 Children under 17 yrs. Elephant watch towers 3 Fire points 30 Information points Distribution centers 0 Police posts 782 Refugees (individuals) relocated from the camp

RRRC



Site Management (SM) (Source: UNHCR/BRAC)

Camp coordination meeting	Bi-weekly
Emergency response coordination meeting	Weekly
Presence of service monitoring agency	Yes
Feedback / complaint mechanism functioning	Yes
Safety Unit Volunteer (SUVs) functioning	Yes
No. of partners reached by CCCM trainings	22
No. of refugees committees	3

No. of partners' presence by sector (33) Protection (Source: Protection Sector, UNHCR/BRAC)

Assessment



No. of child friendly spaces	7
No. of multipurpose centres	0
No. of community centers	0
No. of women friendly spaces	5
No. of individuals benefitting from life skills	2,539
and resilience programme	
No. of individuals at risk of GBV receiving	12,125
PSS services	
No. of individuals participating in GBV	26,939
prevention programs	
No. of individuals benefitting from legal assistance/	38
counselling	
Presence of camp protection focal point	Yes

Camp Profile focused on the effective & efficient rolling out coordination and good governance at camp level, continuity and measuring of services & its minimum standard as being agreed by the respective sectors. The data used in the camp profile have been extracted from secondary and tertiary sources such as ISCG/Sector/WGs.

HELVETAS/REACH, NPM/IOM



November 2018

	Shelter/Site Infrastructure/NFI (Source: Shelter Sector, UNHCR)		***	Health (Source: Health Sector, UNHCR, Protection Sector)	
	% of HHs received upgraded shelter kits	106	•	No. of health facilities	11
	No. of HHs received tie-down kits	9,916	•	No. of children benefitted from psycho-social activities	41,086
	No. of HHs received LPG assistance (Stove+Cylinder)	1,148		No. of outpatients for medical consultations	115,786
	No. of HHs received solar lamp	660		from the existing total health facility	•
	No. of street lights installed	79		No. of Community Health Workers (CHWs)	56
	No. of functional street lights	37			
	Bridge construction (Bamboo/Culvert) (m.)	212	\bigcap	Education (Source: Education Sector)	
	Retaining wall construction (running m)	4,804		(,	
	Footpath/Pathway construction (running m.)	TBC		No. of learning facilities established	149
	Drainage construction (running m.)	10,158		% of children aged 3-5 enrolled in	14
	Stair construction (running m.)	2,446		learning spaces	
-	WASH (Source: REACH-9)			% of children aged 6-14 enrolled in learning spaces	24
	No. of water points	787	•	% of children aged 15-17 enrolled in learning spaces	U
	No. of functional water points	580	•	No. of teachers' received foundational teaching and content	146
	No. of latrines	1,365		teaching and content	
•	No. of functional latrines	1,066		Food Security (Source: WFP)	
6	Nutrition (Source: Nutrition Sector)		•	No. of HHs received general food distribution/e-vouchers	5,437
	No. of nutritional facilities	3			
	No. of children screened and referred	TBC			
•	No. of children treated with severe acute malnutrition	TBC			

Site management service monitoring

Secto	or	Indicator	Sector standard	October achievement	Current achievement
	Site Management	Presence of camp manager/administrator	Yes/No	Yes	Yes
	Protection	% of persons benefitted from community based protection	100%	79%	100%
	Shelter	Usable area per person (sq.m)	20	10	10
-	WASH	No. of persons per water point	250	53	51
		No. of persons per latrine	20	29	30
De	Health	No. of persons per health facility	6,000	3,680	3,664
	Education	% of children access to teaching & learning centre	100%	19%	39%
	Food Security	% of HHs received general food distribution/e-vouchers	100%	100%	58%

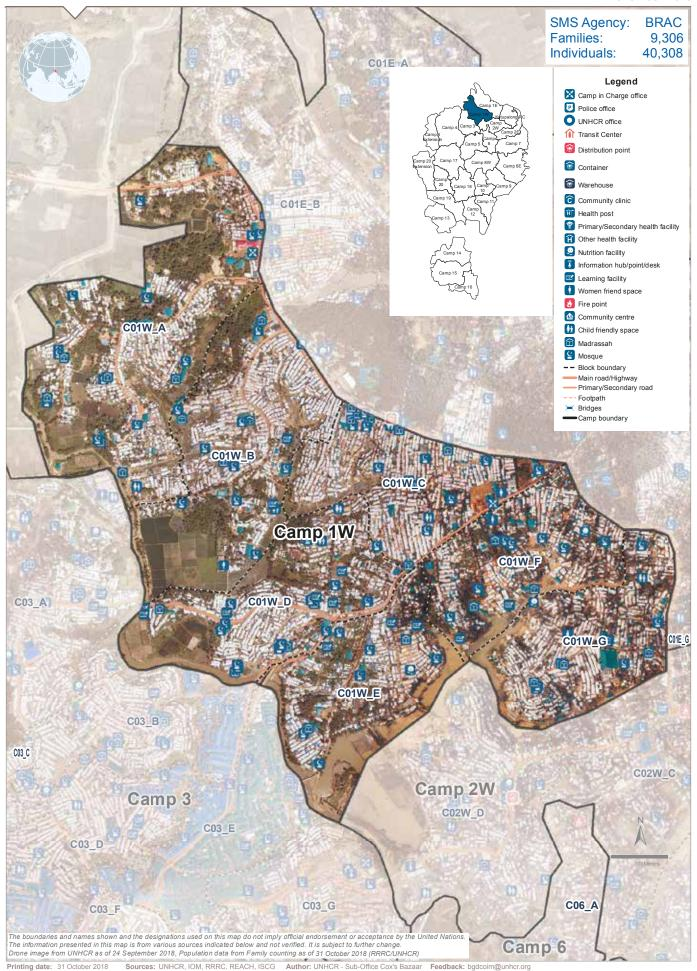


Less than 50%/minimum standard 50-80%/minimum standard



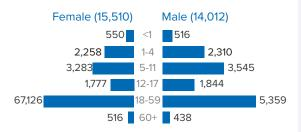






November 2018

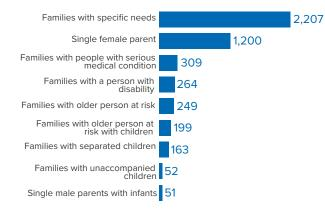
Refugees (individuals) by age and gender breakdown (Source: RRRC/UNHCR)



Trend of new arrivals (individuals) in 2018 (Source: RRRC/UNHCR)



Refugees (HHs) with specific needs (Source: RRRC/UNHCR)



Camp in Charge RRRC Md. Rezaul Karim camp2rrrc@gmail.com +880 18 1935 9953 **SMS** Agency DRC Fazlur Rahman fazlur.rahman@drc.ngo +880 18 6871 0443 389,322 sq.m Camp area Total households 7,106 Total individuals 29,522 Population density 10 (sq.m per person) 16,083 Children under 17 yrs. Elephant watch towers 0 Fire points 194 Information points 2 Distribution centers 0 0 Police posts 253 Refugees (individuals) relocated from the camp



Site Management (SM) (Source: UNHCR/DRC)

Camp coordination meeting	Bi-weekly
Emergency response coordination meeting	Bi-weekly
Presence of service monitoring agency	Yes
Feedback / complaint mechanism functioning	Yes
Safety Unit Volunteer (SUVs) functioning	Yes
No. of partners reached by CCCM trainings	TBC
No. of refugees committees	13

No. of partners' presence by sector (18) Protection (Source: Protection Sector, UNHCR)

(Source.	Sector/Sub-sector 4vvs, D	inc)
M	Site Management	DRC (SMS)
	Protection	TAI, DRC, MoWCA, RTC
*1	GBV	MUKTI, TAI
S [†] iJ	Child Protection	DRC, CODEC
	Shelter	DRC, MUKTI, ACF, WATERAID
-	WASH	BRAC, ACF, MUKTI, WATERAID
*	NFIs/CRIs	BDRCS
	Nutrition	ACF, SAPRV
*	Health	IOM
	Education	COAST, MUKTI, TRUST
	Food Security	MUKTI, BA
	Assessment	HELVETAS/REACH, NPM/IOM, ACF, SHED/IOM

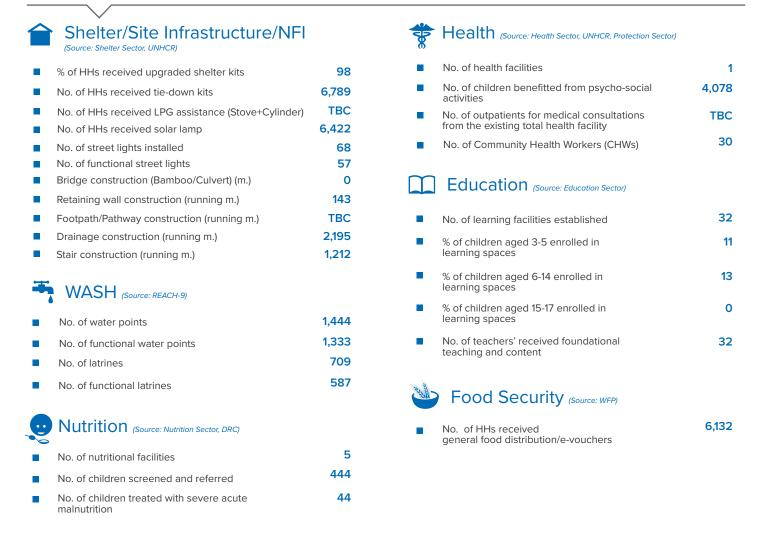
No. of child friendly spaces	3
No. of multipurpose centres	0
No. of community centers	0
No. of women friendly spaces	3
No. of individuals benefitting from life skills and resilience programme	126
No. of individuals at risk of GBV receiving PSS services	1,770
No. of individuals participating in GBV	722
prevention programs	
No. of individuals benefitting from legal assistance/ counselling	28
Presence of camp protection focal point	Yes

Camp Profile focused on the effective & efficient rolling out coordination and good governance at camp level, continuity and measuring of services & its minimum standard as being agreed by the respective sectors.

The data used in the camp profile have been extracted from secondary and tertiary sources such as ISCG/Sector/WGs.

UN Agencies, SMS Agencies and regular or periodic assessment and subject to change

November 2018



Site management service monitoring

Secto	r	Indicator	Sector standard	October achievement	Current achievement
	Site Management	Presence of camp manager/administrator	Yes/No	Yes	Yes
	Protection	% of persons benefitted from community based protection	100%	48%	54%
	Shelter	Usable area per person (sq.m)	20	10	10
-	WASH	No. of persons per water point	250	24	20
		No. of persons per latrine	20	34	42
***	Health	No. of persons per health facility	6,000	28,882	29,522
	Education	% of children access to teaching & learning centre	100%	22%	25%
	Food Security	% of HHs received general food distribution/e-vouchers	100%	110%	86%

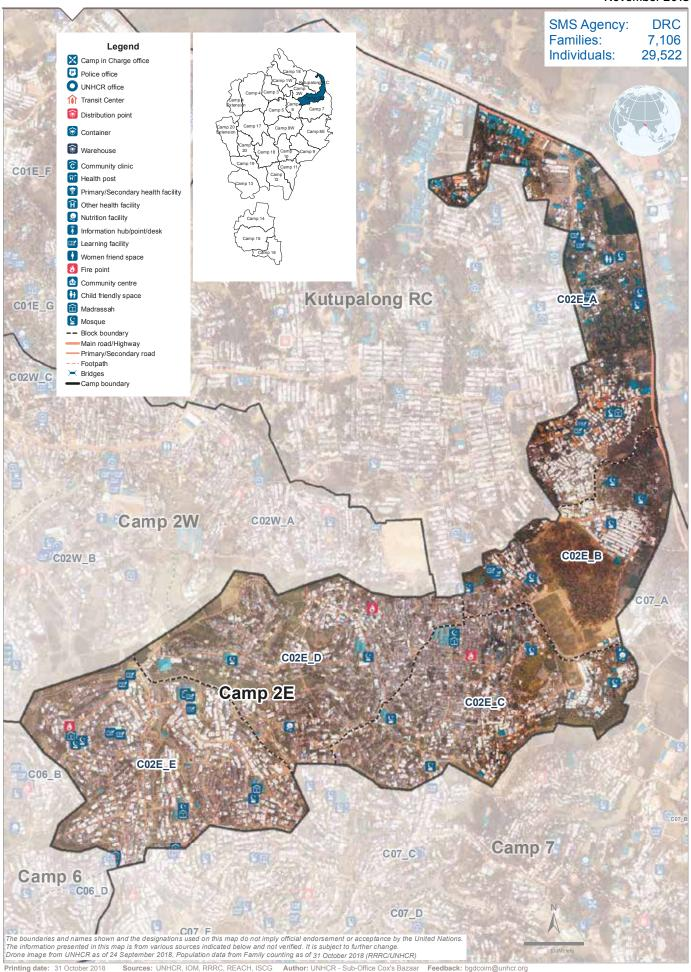


Less than 50%/minimum standard ____ 50-80%/minimum standard



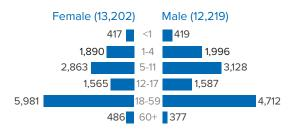




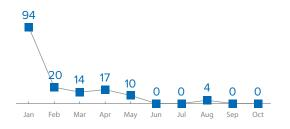


November 2018

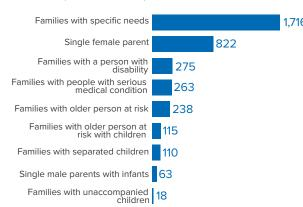
Refugees (individuals) by age and gender breakdown (Source: RRRC/UNHCR)



Trend of new arrivals (individuals) in 2018 (Source: RRRC/UNHCR)



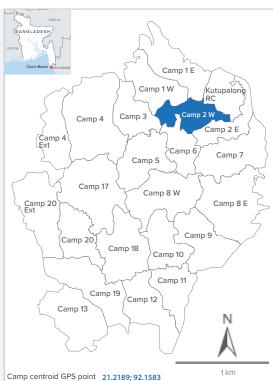
Refugees (HHs) with specific needs (Source: RRRC/UNHCR)



Md. Rezaul Karim camp2rrrc@gmail.com +880 18 1935 9953 **SMS** Agency DRC **Lindsey Grimshaw** Iindsey.grimshaw@drc.ngo +880 18 8598 0242 398,445 sq.m Camp area 5,824 Total households Total individuals 25,421 Population density 11 (sq.m per person) 13,865 Children under 17 yrs. Elephant watch towers 0 188 Fire points 5 Information points Distribution centers 6 0 Police posts Refugees (individuals) 424 relocated from the camp

RRRC

Camp in Charge



Site Management (SM) (Source: UNHCR/DRC)

Camp coordination meeting	Bi-weekly
Emergency response coordination meeting	TBC
Presence of service monitoring agency	Yes
Feedback / complaint mechanism functioning	Yes
Safety Unit Volunteer (SUVs) functioning	Yes
No. of partners reached by CCCM trainings	0
No. of refugees committees	9

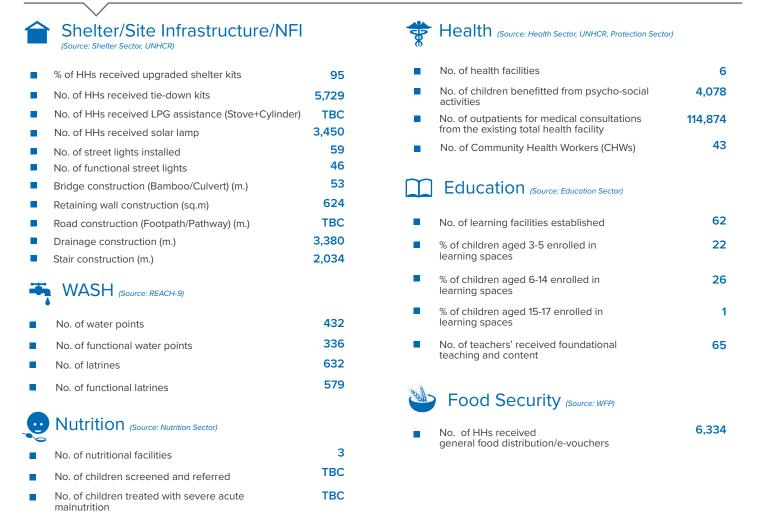
No. of partners' presence by sector (21) Protection (Source: Protection Sector, UNHCR)



No. of child friendly spaces	7
No. of multipurpose centres	1
No. of community centers	2
No. of women friendly spaces	1
No. of individuals benefitting from life skills	126
and resilience programme	
No. of individuals at risk of GBV receiving	1,770
PSS services	
No. of individuals participating in GBV	722
prevention programs	
No. of individuals benefitting from legal assistance/	28
counselling	
Presence of camp protection focal point	Yes

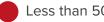
Camp Profile focused on the effective & efficient rolling out coordination and good governance at camp level, continuity and measuring of services & its minimum standard as being agreed by the respective sectors. The data used in the camp profile have been extracted from secondary and tertiary sources such as ISCG/Sector/WGs.

November 2018



Site management service monitoring

Secto	r	Indicator	Sector standard	October achievement	Current achievement
AND	Site Management	Presence of camp manager/administrator	Yes/No	Yes	Yes
	Protection	% of persons benefitted from community based protection	100%	59%	62%
	Shelter	Usable area per person (sq.m)	20	11	11
-	WASH	No. of persons per water point	250	56	59
		No. of persons per latrine	20	34	40
	Health	No. of persons per health facility	6,000	4,188	4,237
	Education	% of children access to teaching & learning centre	100%	41%	50%
	Food Security	% of HHs received general food distribution/e-vouchers	100%	102%	109%

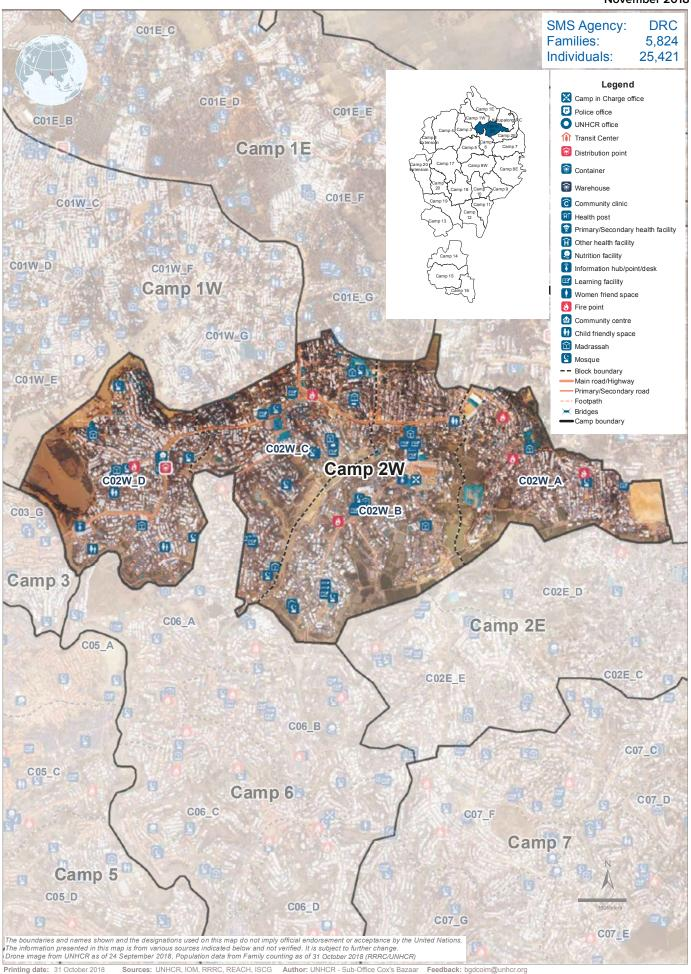


Less than 50%/minimum standard 50-80%/minimum standard



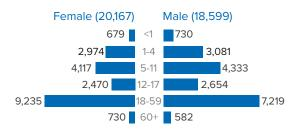






November 2018

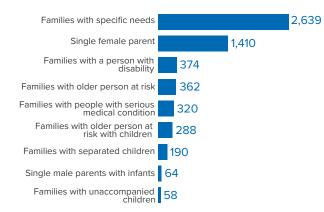
Refugees (individuals) by age and gender breakdown (Source: RRRC/UNHCR)



Trend of new arrivals (individuals) in 2018 (Source: RRRC/UNHCR)



Refugees (HHs) with specific needs (Source: RRRC/UNHCR)



Shamimul Haq Pavel paveladmin24@gmail.com; camp3rrrc@gmail.com +880 17 1331 4757/18 4746 6803 **SMS** Agency **ACTED** Eirini Kakavoulia eirini.kakavoulia@acted.org +880 18 5120 1369 453,561 sq.m Camp area Total households 9,015 Total individuals 38,766 Population density 10 (sq.m per person) 21.038 Children under 17 yrs. Elephant watch towers Fire points 60 Information points 2 Distribution centers Police posts 1,219 Refugees (individuals) relocated from the camp

RRRC

Camp in Charge



Site Management (SM) (Source: UNHCR/ACTED)

Camp coordination meeting	Bi-weekly
Emergency response coordination meeting	Bi-weekly
Presence of service monitoring agency	Yes
Feedback / complaint mechanism functioning	Yes
Safety Unit Volunteer (SUVs) functioning	Yes
No. of partners reached by CCCM trainings	1
No. of refugees committees	3

No. of partners' presence by sector (40) Protection (Source: Protection Sector, UNHCR/ACTED)

Assessment

Sector/Sub-sector 4WS, AC	LIEU)
Site Management	HELVETAS/ACTED (SMS)
Protection	BNWLA, BRAC, OXFAM
GBV	BNWLA, BRAC, RTMI, CCDB, MoWCA, RI, OXFAM
Child Protection	BRAC, RI, HI, MUKTI, ACF
Shelter	BRAC, ACF
WASH	OXFAM, NGOF, ACF, BA, PLAN, SCI, WATERAID, OBAT, CARITAS, MUKTI
NFIs/CRIs	BDRCS, CARITAS, OXFAM
Nutrition	TDH, SARPV, CWW/MEDAIR, KA
Health	RI, RTMI, BRAC, HI, PHD, DALIT, TMSS, FRIENDSHIP, IRC, MSF, IOM, AFF, DAM, RCDS, CI
Education	CODEC, MUKTI, PLAN
Food Security	MUKTI, OXFAM, SCI, YPSA, WFP
Environment	IUCN, BRAC
	Site Management Protection GBV Child Protection Shelter WASH NFIs/CRIs Nutrition Health Education Food Security

No. of child friendly spaces	31
No. of multipurpose centres	0
No. of community centers	1
No. of women friendly spaces	4
No. of individuals benefitting from life skills	25,616
and resilience programme	
No. of individuals at risk of GBV receiving	2,398
PSS services	
No. of individuals participating in GBV	27,474
prevention programs	
No. of individuals benefitting from legal assistance/	2,079
counselling	
Presence of camp protection focal point	Yes

Camp Profile focused on the effective & efficient rolling out coordination and good governance at camp level, continuity and measuring of services & its minimum standard as being agreed by the respective sectors.

The data used in the camp profile have been extracted from secondary and tertiary sources such as ISCG/Sector/WGs,

HELVETAS/REACH, NPM/IOM

November 2018

	~				
	Shelter/Site Infrastructure/NFI (Source: Shelter Sector, UNHCR)			Health (Source: Health Sector, UNHCR, Protection Sector	r, ACTED)
	% of HHs received upgraded shelter kits	61	•	No. of health facilities	8
	No. of HHs received tie-down kits	6,151	•	No. of children benefitted from psycho-social activities	TBC
	No. of HHs received LPG assistance (Stove+Cylinder)	3,875		No. of outpatients for medical consultations	7,256
	No. of HHs received solar lamp	8,246		from the existing total health facility	
	No. of street lights installed	281	•	No. of Community Health Workers (CHWs)	96
	No. of functional street lights	205			
	Bridge construction (Bamboo/Culvert) (m.)	310		Education (Source: Education Sector, ACTED)	
	Retaining wall construction (running m.)	2,579			
	Footpath/Pathway construction (running m.)	TBC		No. of learning facilities established	210
	Drainage construction (running m.)	5,842		% of children aged 3-5 enrolled in	16
	Stair construction (running m.)	1,704		learning spaces	
-	WASH (Source: REACH-9)			% of children aged 6-14 enrolled in learning spaces % of children aged 15-17 enrolled in learning spaces	0
	No. of water points	690			0.40
	No. of functional water points	556		No. of teachers' received foundational teaching and content	212
	No. of latrines	1,668			
	No. of functional latrines	1,381		Food Security (Source: WFP)	
0	Nutrition (Source: Nutrition Sector, ACTED)			No. of HHs received general food distribution/e-vouchers	7,529
	No. of nutritional facilities	6			
	No. of children screened and referred	28,724			
•	No. of children treated with severe acute malnutrition	146			

Site management service monitoring

Secto	r	Indicator	Sector standard	October achievement	Current achievement
	Site Management	Presence of camp manager/administrator	Yes/No	Yes	Yes
	Protection	% of persons benefitted from community based protection	100%	66%	79%
	Shelter	Usable area per person (sq.m)	20	10	10
-	WASH	No. of persons per water point	250	56	56
		No. of persons per latrine	20	23	23
	Health	No. of persons per health facility	6,000	4,851	4,846
	Education	% of children access to teaching & learning centre	100%	19%	38%
	Food Security	% of HHs received general food distribution/e-vouchers	100%	84%	84%

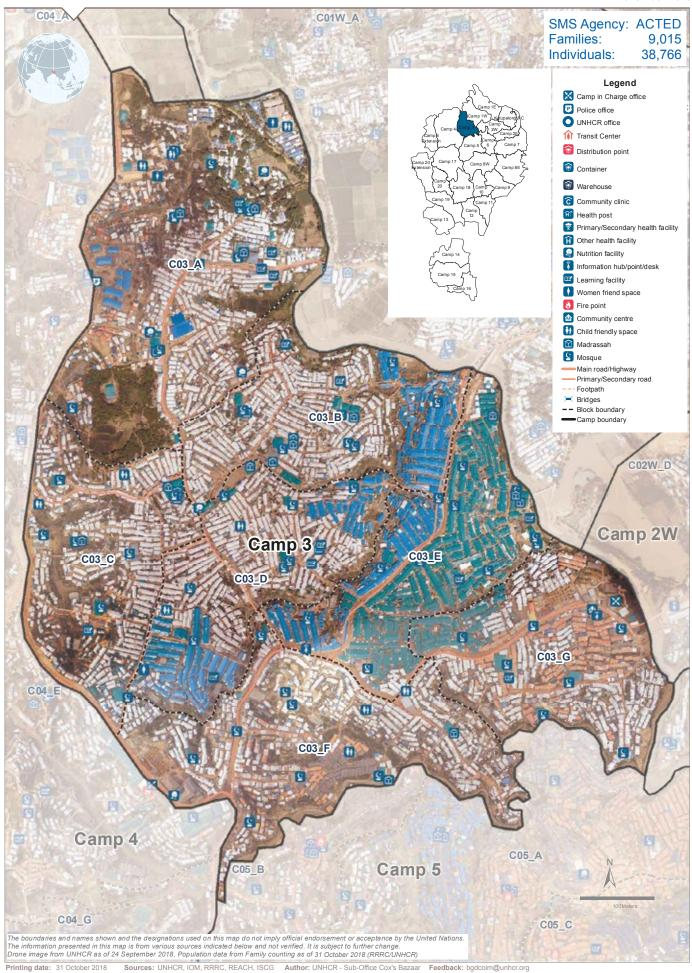


Less than 50%/minimum standard 50-80%/minimum standard



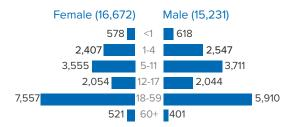






November 2018

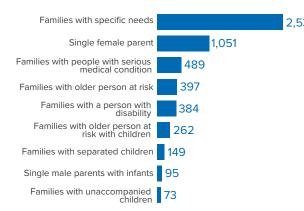
Refugees (individuals) by age and gender breakdown (Source: RRRC/UNHCR)



Trend of new arrivals (individuals) in 2018 (Source: RRRC/UNHCR)



Refugees (HHs) with specific needs (Source: RRRC/UNHCR)



Shamimul Haq Pavel paveladmin24@gmail.com; camp3rrrc@gmail.com +880 17 1331 4757/18 4746 6803 **SMS** Agency **ACTED** Kathryn Newberg kathryn.newberg@acted.org +880 16 4815 4819 1,155,140 sq.m Camp area Total households 7,843 Total individuals 31,903 Population density 26 (sq.m per person) Children under 17 yrs. 17,514 Elephant watch towers Fire points 60 5 Information points 2 Distribution centers 0 Police posts 774 Refugees (individuals) relocated from the camp

RRRC

Camp in Charge



Site Management (SM) (Source: UNHCR/ACTED)

Camp coordination meeting	Bi-weekly
Emergency response coordination meeting	Bi-weekly
Presence of service monitoring agency	Yes
Feedback / complaint mechanism functioning	Yes
Safety Unit Volunteer (SUVs) functioning	Yes
No. of partners reached by CCCM trainings	1
No. of refugees committees	2

Assessment

(Jource.	Sector/Sub-sector 4vvs, A	CTED)
	AN	Site Management	HELVETAS/ACTED (SMS)
	4	Protection	BNWLA, BRAC, OXFAM, HOPE
	*1	GBV	BNWLA, BRAC, RTMI, CCDB, MoWCA
	1	Child Protection	SCI, TDH, HI, CODEC, CARITAS, MUKTI, UTSA
		Shelter	BRAC, CARITAS, ACF
	7	WASH	BRAC, NGOF, OXFAM, ACF, BA, PLAN, WATERAID, SKB, OBAT, MSF-H, MUKTI
	₩	NFIs/CRIs	BDRCS, CARITAS, OXFAM
	6	Nutrition	SCI, TDH, ACF, SARPV, WVI
	***	Health	GK, RTMI, OBAT, HI, SCI, HOPE, BDRCS, PHD, BGS
		Education	CODEC, SS, SCI/DAM, MUKTI, OBAT, YPSA UTSA
		Food Security	AAB/YPSA, BRAC, OXFAM, SCI, WFP
		Environment	IUCN, BRAC

No. of partners' presence by sector (37) Protection (Source: Protection Sector, UNHCR/ACTED)

	No. of child friendly spaces	22
	No. of multipurpose centres	3
	No. of community centers	4
	No. of women friendly spaces	7
	No. of individuals benefitting from life skills	5,843
	and resilience programme	
	No. of individuals at risk of GBV receiving PSS services	19,961
	No. of individuals participating in GBV	25,962
	prevention programs	
	No. of individuals benefitting from legal assistance/ counselling	5,221
_	3	V
	Presence of camp protection focal point	Yes

Camp Profile focused on the effective & efficient rolling out coordination and good governance at camp level, continuity and measuring of services & its minimum standard as being agreed by the respective sectors.

The data used in the camp profile have been extracted from secondary and tertiary sources such as ISCG/Sector/WGs,

HELVETAS/REACH, NPM/IOM,

HELVETAS/ACTED



November 2018

8,867

Shelter/Site Infrastructure/NFI

(Source: Shelter Sector, UNHCR)

% of HHs received upgraded shelter kits	133 *
No. of HHs received tie-down kits	10,019 *
No. of HHs received LPG assistance (Stove+Cylinder)	6,836
No. of HHs received solar lamp	11,437 1
No. of street lights installed	366
No. of functional street lights	201
Bridge construction (Bamboo/Culvert) (m.)	430
Retaining wall construction (running m.)	41,937
Footpath/Pathway construction (running m.)	TBC
Drainage construction (running m.)	28,979
Stair construction (running m.)	8,394

*	Includes HHs of EE zone established last year and does not necessarily
	co-relates within the current HHs in camp



WASH (Source: REACH-9)

No. of water points	1,198
No. of functional water points	1,005
No. of latrines	2,363
No. of functional latrines	1,894



No. of nutritional facilities	5
No. of children screened and referred	25,800
No. of children treated with severe acute malnutrition	98

Health (Source: Health Sector, UNHCR, Protection Sector)

	No. of health facilities	10
	No. of children benefitted from psycho-social activities	TBC
•	No. of outpatients for medical consultations from the existing total health facility	11,130
•	No. of Community Health Workers (CHWs)	100

Education (Source: Education Sector, ACTED)

No. of learning facilities established	72
% of children aged 3-5 enrolled in learning spaces	15
% of children aged 6-14 enrolled in learning spaces	44
% of children aged 15-17 enrolled in learning spaces	1
No. of teachers' received foundational	161



teaching and content

No. of HHs received general food distribution/e-vouchers

Site management service monitoring

Sector	Indicator	Sector standard	October achievement	Current achievement
Site Management	Presence of camp manager/administrator	Yes/No	Yes	Yes
Protection	% of persons benefitted from community based protection	100%	76%	78%
Shelter	Usable area per person (sq.m)	20	27	26
WASH	No. of persons per water point	250	27	27
	No. of persons per latrine	20	14	14
Health	No. of persons per health facility	6,000	3,060	3,190
Education	% of children access to teaching & learning centre	100%	55%	60%
Food Security	% of HHs received general food distribution/e-vouchers	100%	132%	113%

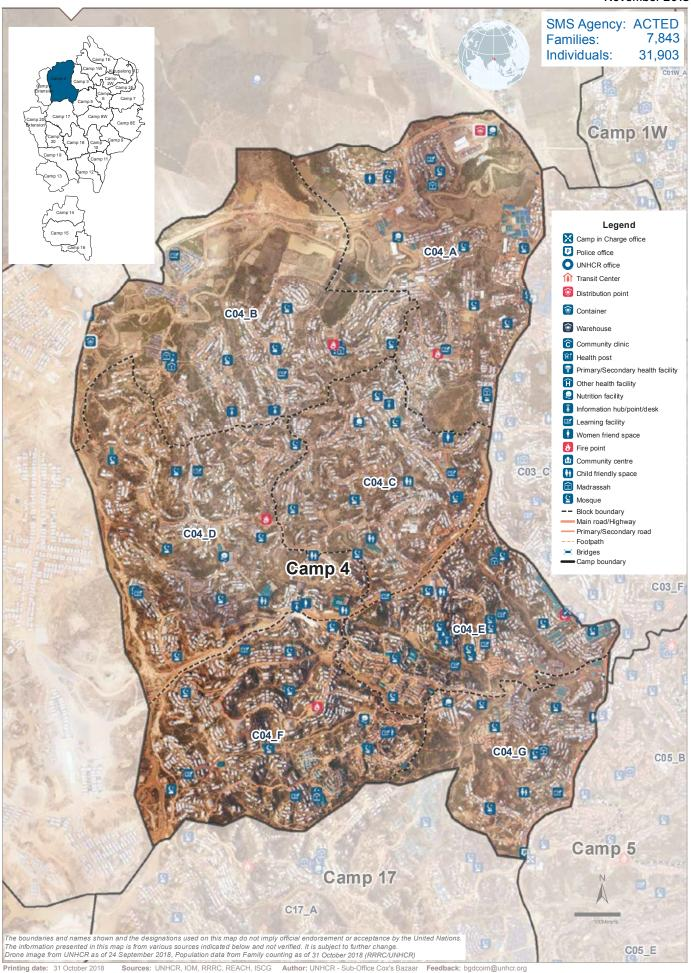


Less than 50%/minimum standard 50-80%/minimum standard





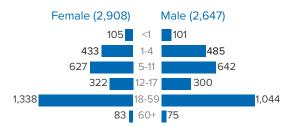




Monthly camp profile: Camp 4 Extension

November 2018

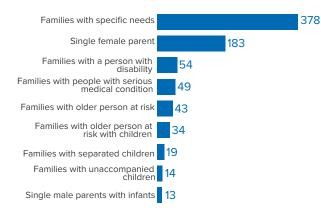
Refugees (individuals) by age and gender breakdown (Source: RRRC/UNHCR)



Trend of new arrivals (individuals) in 2018 (Source: RRRC/UNHCR)



Refugees (HHs) with specific needs (Source: RRRC/UNHCR)



Camp in Charge Shamimul Haq Pavel paveladmin24@gmail.com; camp3rrrc@gmail.com +880 17 1331 4757/18 4746 6803 **SMS** Agency **ACTED** Juan Herrera juan.herrera@acted.org +880 16 4445 6599 Camp area Total households Total individuals 5,555 Population density 90 (sq.m per person) Children under 17 yrs. 3,015 Elephant watch towers 9 Fire points 0 Information points 0 Distribution centers 0 Police posts Refugees (individuals) relocated from the camp


RRRC



Site Management (SM) (Source: UNHCR/ACTED)

Camp coordination meeting	Bi-weekly
Emergency response coordination meeting	Bi-weekly
Presence of service monitoring agency	Yes
Feedback / complaint mechanism functioning	Yes
Safety Unit Volunteer (SUVs) functioning	Yes
No. of partners reached by CCCM trainings	1
No. of refugees committees	2

No. of partners' presence by sector (13) Protection (Source: Protection Sector, UNHCR/ACTED)





No. of child friendly spaces	2
No. of multipurpose centres	0
No. of community centers	0
No. of women friendly spaces	0
No. of individuals benefitting from life skills and resilience programme	0
No. of individuals at risk of GBV receiving PSS services	0
No. of individuals participating in GBV	0
prevention programs	
No. of individuals benefitting from legal assistance/ counselling	0
Presence of camp protection focal point	Yes

Camp Profile focused on the effective & efficient rolling out coordination and good governance at camp level, continuity and measuring of services & its minimum standard as being agreed by the respective sectors. The data used in the camp profile have been extracted from secondary and tertiary sources such as ISCG/Sector/WGs.



Monthly camp profile: Camp 4 Extension

November 2018

	Shelter/Site Infrastructure/NFI (Source: Shelter Sector, UNHCR)			Health (Source: Health Sector, UNHCR, Protection Sector)	
	% of HHs received upgraded shelter kits	TBC		No. of health facilities	1
	No. of HHs received tie-down kits	TBC	•	No. of children benefitted from psycho-social activities	TBC
	No. of HHs received LPG assistance (Stove+Cylinder)	TBC		No. of outpatients for medical consultations	6.406
	No. of HHs received solar lamp	7	_	from the existing total health facility	0,400
	No. of street lights installed	116		No. of Community Health Workers (CHWs)	3
	No. of functional street lights	TBC			
	Bridge construction (Bamboo/Culvert) (m.)	106	\bigcap	Education (Source: Education Sector, ACTED)	
	Retaining wall construction (running m.)	TBC		2000 Cat Cat Cat Catalon Sector, Acres	
	Footpath/Pathway construction (running m.)	TBC		No. of learning facilities established	22
	Drainage construction (running m.)	9,968		% of children aged 3-5 enrolled in	29
	Stair construction (running m.)	TBC		learning spaces	
-	WASH (Source: REACH-9)		- 1	% of children aged 6-14 enrolled in learning spaces % of children aged 15-17 enrolled in	58
	No. of water points	243		learning spaces	
	No. of functional water points	241	•	No. of teachers' received foundational teaching and content	28
	No. of latrines	370			
•	No. of functional latrines	362		Food Security (Source: WFP)	
9	Nutrition (Source: Nutrition Sector, ACTED)			No. of HHs received general food distribution/e-vouchers	1,344
	No. of nutritional facilities	2			
	No. of children screened and referred	740			
	No. of children treated with severe acute malnutrition	162			

Site management service monitoring

Secto	or	Indicator	Sector standard	October achievement	Current achievement
AND	Site Management	Presence of camp manager/administrator	Yes/No	Yes	Yes
	Protection	% of persons benefitted from community based protection	100%	0%	0%
	Shelter	Usable area per person (sq.m)	20	90	90
-	WASH	No. of persons per water point	250	27	23
		No. of persons per latrine	20	14	15
	Health	No. of persons per health facility	6,000	4,328	5,555
	Education	% of children access to teaching & learning centre	100%	87%	87%
	Food Security	% of HHs received general food distribution/e-vouchers	100%	TBC	100%



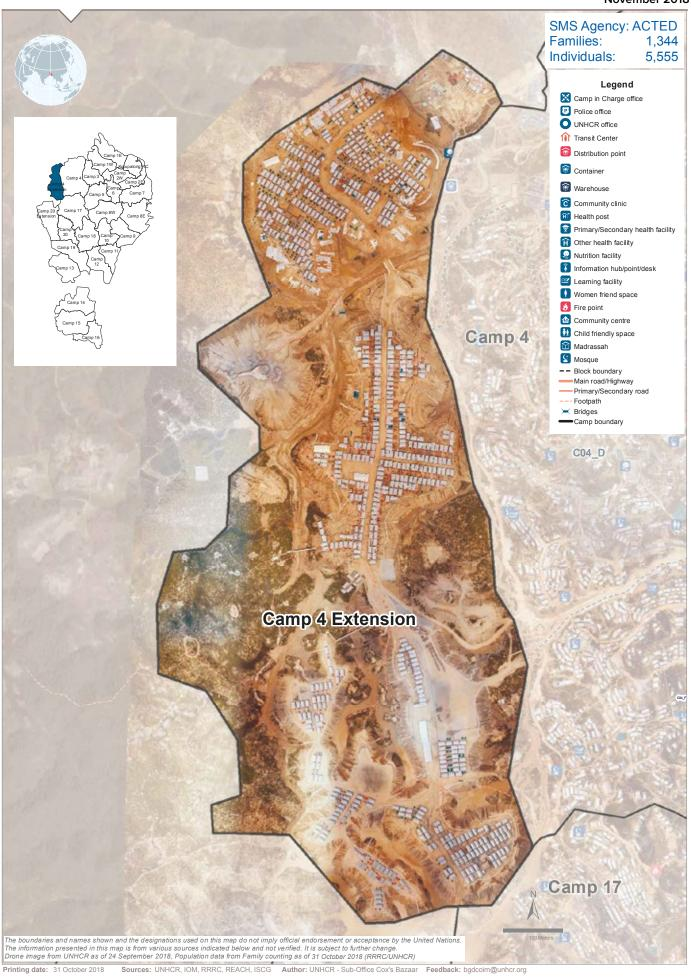
Less than 50%/minimum standard 50-80%/minimum standard





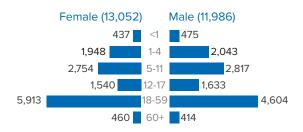


Monthly camp profile: Camp 4 Extension



November 2018

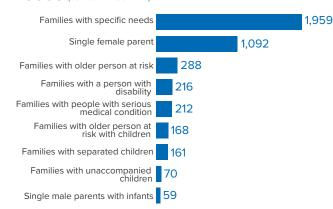
Refugees (individuals) by age and gender breakdown (Source: RRRC/UNHCR)



Trend of new arrivals (individuals) in 2018 (Source: RRRC/UNHCR)



Refugees (HHs) with specific needs (Source: RRRC/UNHCR)



Abu Saleh Md. Obaidullah obaidollah@gmail.com; camp5rrrc@gmail.com +880 17 3129 1855/18 4746 6805 **SMS** Agency DRC Ali Saleh ali.saleh@drc.ngo +880 18 8002 9822 Camp area 615,297 sq.m Total households 6,009 Total individuals 25,038 Population density 16 (sq.m per person) 13,647 Children under 17 yrs. Elephant watch towers 0 175 Fire points 1 Information points 0 Distribution centers 0 Police posts 2,449 Refugees (individuals) relocated from the camp

RRRC

Camp in Charge



Site Management (SM) (Source: UNHCR/DRC)

Camp coordination meeting	Monthly
■ Emergency response coordination meeting	Ad-hoc
Presence of service monitoring agency	Yes
■ Feedback / complaint mechanism functioning	Yes
Safety Unit Volunteer (SUVs) functioning	Yes
No. of partners reached by CCCM trainings	TBC
No. of refugees committees	4

No. of partners' presence by sector (33) Protection (Source: Protection Sector, UNHCR/DRC)

Assessment

(Source: Sector/Sub-sector 4Ws, DRC)				
	Site Management	HELVETAS/ACTED		
4	Protection	TAI, DRC		
*	GBV	TAI, BRAC, HELP, MoWCA		
S [†] i	Child Protection	TDH, BRAC, MUKTI, FRIENDSHIP		
	Shelter	DRC, ACF		
=	WASH	BRAC, NGOF, ACF, DPHE, AFAD, MoDMR, MSF-H, SPACE, WATERAID, OBAT		
*	NFIs/CRIs	BDRCS, CARITAS		
.	Nutrition	ACF, CWW, SARPV		
*	Health	FH/MTI, HELP, MSF, MoWCA, DGHS		
	Education	CODEC, MUKTI, SCI, OBAT, DAM, PHALS, SM		
3	Food Security	WFP, MUKTI, SCI		

HELVETAS/REACH NPM/IOM

No. of child friendly spaces	7
No. of multipurpose centres	1
No. of community centers	2
No. of women friendly spaces	2
No. of individuals benefitting from life skills	1,975
and resilience programme	
No. of individuals at risk of GBV receiving	652
PSS services	
No. of individuals participating in GBV	34,808
prevention programs	
No. of individuals benefitting from legal assistance/	24
counselling	
Presence of camp protection focal point	Yes

Camp Profile focused on the effective & efficient rolling out coordination and good governance at camp level, continuity and measuring of services & its minimum standard as being agreed by the respective sectors.

The data used in the camp profile have been extracted from secondary and tertiary sources such as ISCG/Sector/WGs.



November 2018

Shelter/Site Infrastructure/NFI Health (Source: Health Sector, UNHCR, Protection Sector) (Source: Shelter Sector, UNHCR) No. of health facilities 4 % of HHs received upgraded shelter kits 91 No. of children benefitted from psycho-social 9,795 No. of HHs received tie-down kits 1,807 No. of HHs received LPG assistance (Stove+Cylinder) 2,007 No. of outpatients for medical consultations 77,044 5,407 No. of HHs received solar lamp from the existing total health facility 40 50 No. of Community Health Workers (CHWs) No. of street lights installed 49 No. of functional street lights 660 Bridge construction (Bamboo/Culvert) (m.) Education (Source: Education Sector, DRC) Retaining wall construction (running m.) 114 **TBC** 53 Footpath/Pathway construction (running m.) No. of learning facilities established Drainage construction (running m.) 3,041 % of children aged 3-5 enrolled in 15 learning spaces Stair construction (running m.) 2,031 42 % of children aged 6-14 enrolled in WASH (Source: REACH-9) learning spaces % of children aged 15-17 enrolled in No. of water points 754 learning spaces 577 No. of teachers' received foundational 55 No. of functional water points teaching and content 1,677 No. of latrines 1,414 No. of functional latrines Food Security (Source: WFP) Nutrition (Source: Nutrition Sector, DRC) 5,521 No. of HHs received general food distribution/e-vouchers 4 No. of nutritional facilities 2 No. of children screened and referred No. of children treated with severe acute 5,000 malnutrition

Site management service monitoring

Secto	or	Indicator	Sector standard	October achievement	Current achievement
AND	Site Management	Presence of camp manager/administrator	Yes/No	Yes	Yes
	Protection	% of persons benefitted from community based protection	100%	100%	100%
	Shelter	Usable area per person (sq.m)	20	16	16
-	WASH	No. of persons per water point	250	32	33
		No. of persons per latrine	20	16	15
	Health	No. of persons per health facility	6,000	6,269	6,260
	Education	% of children access to teaching & learning centre	100%	56%	57%
	Food Security	% of HHs received general food distribution/e-vouchers	100%	105%	92%

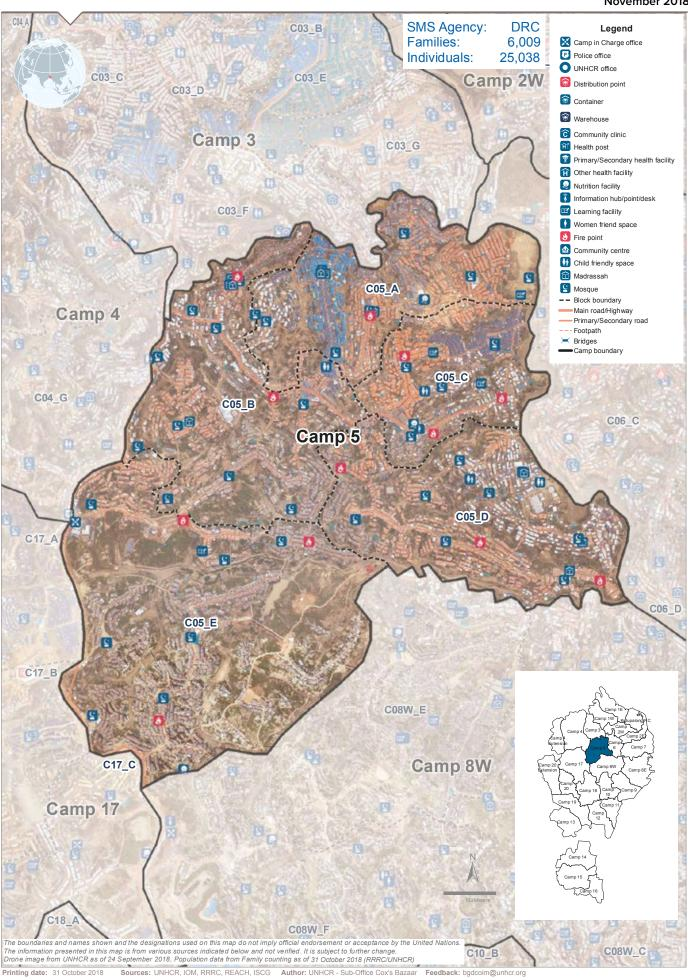


Less than 50%/minimum standard 50-80%/minimum standard



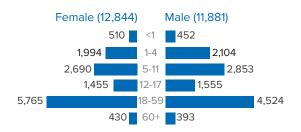




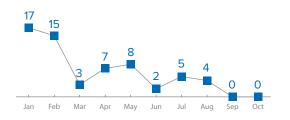


November 2018

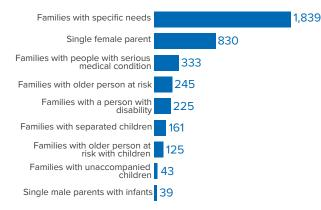
Refugees (individuals) by age and gender breakdown (Source: RRRC/UNHCR)



Trend of new arrivals (individuals) in 2018 (Source: RRRC/UNHCR)



Refugees (HHs) with specific needs (Source: RRRC/UNHCR)



Md. AtiquI Islam atiqpostcueb@gmail.com +880 17 3101 1964 **SMS** Agency DRC Md. Shabbir Mortuja shabbir.mortuja@drc.ngo +880 17 7750 0746 Camp area 362,014 sq.m Total households 5,763 Total individuals 24,725 Population density 11 (sq.m per person) 13.613 Children under 17 yrs. Elephant watch towers 0 172 Fire points Information points 0 Distribution centers 0 Police posts 649 Refugees (individuals) relocated from the camp

RRRC

Camp in Charge



Site Management (SM) (Source: UNHCR/DRC)

Camp coordination meeting	Bi-weekly
■ Emergency response coordination meeting	Bi-weekly
Presence of service monitoring agency	Yes
■ Feedback / complaint mechanism functioning	Yes
Safety Unit Volunteer (SUVs) functioning	Yes
No. of partners reached by CCCM trainings	TBC
No. of refugees committees	5

No. of partners' presence by sector (21) Protection (Source: Protection Sector, UNHCR/DRC)

Assessment

(Source: Sector/Sub-sector 4Ws, DRC)				
Site Management	DRC (SMS)			
Protection	DRC, HELVETAS/PIN, MoWCA, BNWLA			
₩ GBV	BRAC			
Child Protection	DRC			
Shelter/NFI	DRC			
WASH	BRAC, ACF, FRIENDSHIP, GRC, PLAN, GUSS, WATERAID, MUKTI, BDRCS			
₩ NFIs/CRIs	BDRCS, GUSS			
Nutrition	ACF, CWW/MEDAIR, SARPV, BRAC			
# Health	GK, FH/MTI, MoWCA			
Education	CODEC, MUKTI, PLAN			
Food Security	MUKTI, WFP			

HELVETAS/REACH, NPM/IOM

 No. of child friendly spaces 	2
No. of multipurpose centres	0
No. of community centers	1
No. of women friendly spaces	1
No. of individuals benefitting from life skills	575
and resilience programme	
 No. of individuals at risk of GBV receiving 	48
PSS services	
 No. of individuals participating in GBV 	1,013
prevention programs	
No. of individuals benefitting from legal assistance/	0
counselling	
 Presence of camp protection focal point 	Yes

Camp Profile focused on the effective & efficient rolling out coordination and good governance at camp level, continuity and measuring of services & its minimum standard as being agreed by the respective sectors.

The data used in the camp profile have been extracted from secondary and tertiary sources such as ISCG/Sector/WGs.

No. of functional latrines

No. of nutritional facilities

malnutrition

Nutrition (Source: Nutrition Sector)

No. of children screened and referred No. of children treated with severe acute

Monthly camp profile: Camp 6

November 2018

5

TBC

14,197

34

200

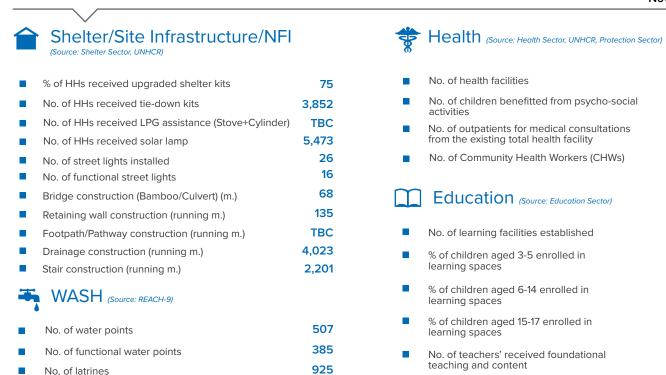
17

25

0

201

7,279



727

4

1.023

5,256

Site management service monitoring

Secto	r	Indicator	Sector standard	October achievement	Current achievement
	Site Management	Presence of camp manager/administrator	Yes/No	Yes	Yes
	Protection	% of persons benefitted from community based protection	100%	8%	8%
	Shelter	Usable area per person (sq.m)	20	11	11
=	WASH	No. of persons per water point	250	48	49
		No. of persons per latrine	20	25	27
*	Health	No. of persons per health facility	6,000	6,141	4,945
	Education	% of children access to teaching & learning centre	100%	11%	42%
	Food Security	% of HHs received general food distribution/e-vouchers	100%	104%	126%



Less than 50%/minimum standard ____ 50-80%/minimum standard



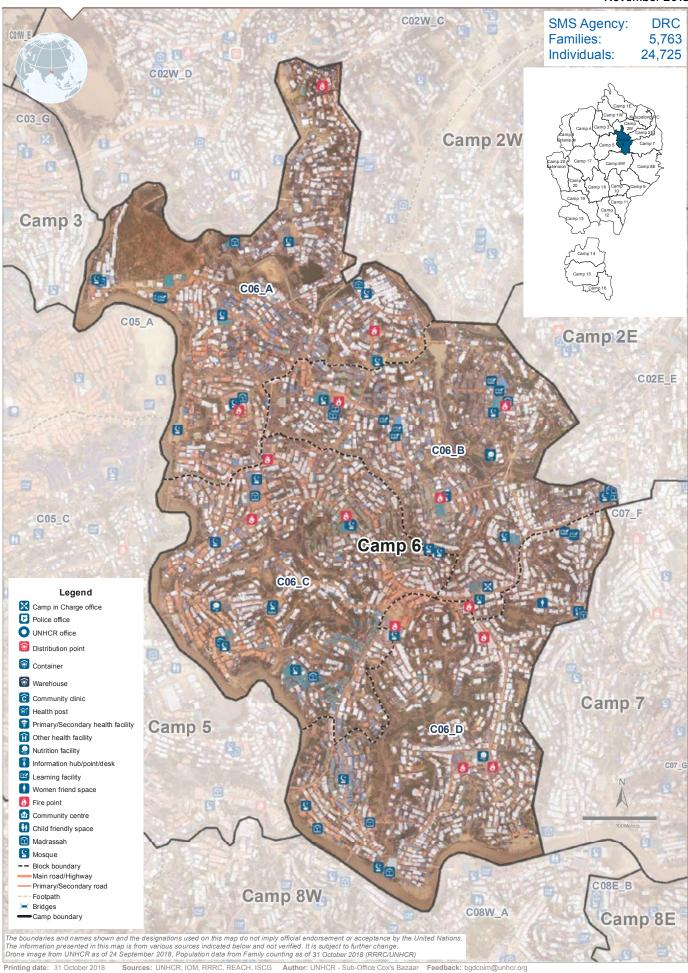


Food Security (Source: WFP,)

general food distribution/e-vouchers

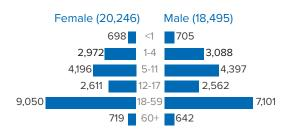
No. of HHs received





November 2018

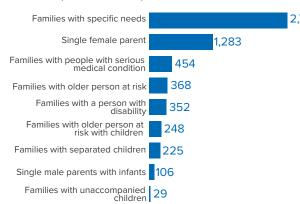
Refugees (individuals) by age and gender breakdown (Source: RRRC/UNHCR)



Trend of new arrivals (individuals) in 2018 (Source: RRRC/UNHCR)



Refugees (HHs) with specific needs (Source: RRRC/UNHCR)



Md. Rafiqul Islam rafiquesaratoil@gmail.com +880 17 1210 4779 **SMS** Agency DRC Md. Ashraf Uddin Arif ashrafuddin.arif@drc.ngo +880 18 7473 9262 Camp area 714,085 sq.m Total households 9,214 Total individuals 38,741 Population density 12 (sq.m per person) 21.229 Children under 17 yrs. Elephant watch towers 0 60 Fire points 2 Information points Distribution centers 2 0 Police posts 3.662 Refugees (individuals) relocated from the camp

RRRC

Camp in Charge



Site Management (SM) (Source: UNHCR/DRC)

Camp coordination meeting	Bi-weekly
Emergency response coordination meeting	Ad-hoc
Presence of service monitoring agency	Yes
Feedback / complaint mechanism functioning	Yes
Safety Unit Volunteer (SUVs) functioning	Yes
No. of partners reached by CCCM trainings	TBC
No. of refugees committees	5

No. of partners' presence by sector (29) Protection (Source: Protection Sector, UNHCR/DRC)

Assessment

(Source: Sector/Sub-sector 4Ws, E	DRC)
Site Management	DRC (SMS)
Protection	DRC, HELVETAS/PIN, MoWCA, MUKTI, BNWLA, PULSE
₩ GBV	MUKTI, PULSE, MoWCA
Child Protection	DRC, CODEC, MUKTI, PULSE
Shelter	DRC, ADRA, GUSS, SKB
WASH	BRAC, ACF, DPHE, FRIENDSHIP, SKB TDH, WVI, PA, OBAT, MUKTI, MSF-H
₩ NFIs/CRIs	BDRCS, GUSS, SKB
Nutrition	BRAC, SHED, MUKTI
# Health	CZM, FRIENDSHIP, MSF, SKB
Education	CODEC, SS, MUKTI, FRIENDSHIP, DAM, PLAN
Food Security	MUKTI

HELVETAS/REACH, NPM/IOM

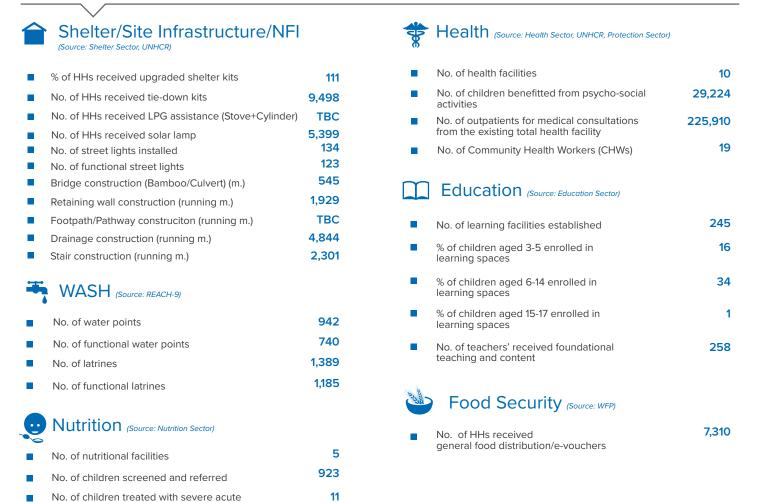
No. of child friendly spaces	6
No. of multipurpose centres	0
No. of community centers	0
No. of women friendly spaces	1
 No. of individuals benefitting from life skills 	1,979
and resilience programme	
 No. of individuals at risk of GBV receiving 	4,946
PSS services	
No. of individuals participating in GBV	14,050
prevention programs	
No. of individuals benefitting from legal assistance/	0
counselling	
Presence of camp protection focal point	Yes

Camp Profile focused on the effective & efficient rolling out coordination and good governance at camp level, continuity and measuring of services & its minimum standard as being agreed by the respective sectors.

The data used in the camp profile have been extracted from secondary and tertiary sources such as ISCG/Sector/WGs.



November 2018



Site management service monitoring

malnutrition

Secto	r	Indicator	Sector standard	October achievement	Current achievement
	Site Management	Presence of camp manager/administrator	Yes/No	Yes	Yes
	Protection	% of persons benefitted from community based protection	100%	0%	0%
	Shelter	Usable area per person (sq.m)	20	12	12
-	WASH	No. of persons per water point	250	39	41
		No. of persons per latrine	20	25	28
	Health	No. of persons per health facility	6,000	9,504	3,874
	Education	% of children access to teaching & learning centre	100%	42%	51%
	Food Security	% of HHs received general food distribution/e-vouchers	100%	105%	79%

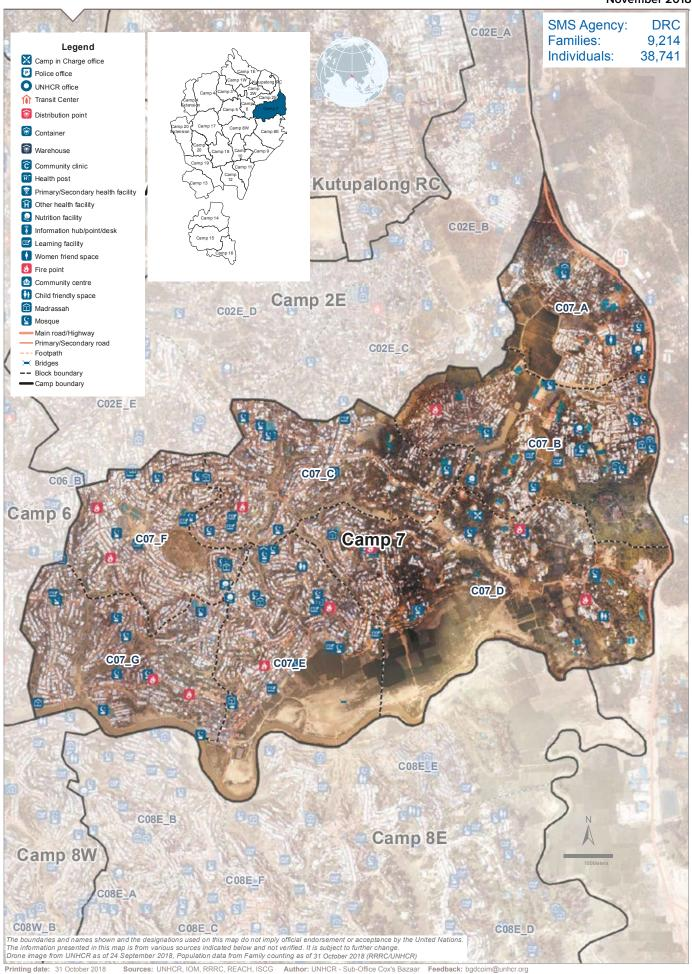


Less than 50%/minimum standard 50-80%/minimum standard





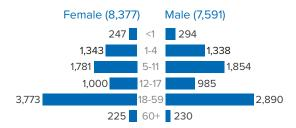




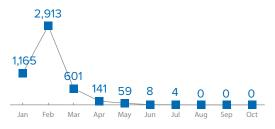


November 2018

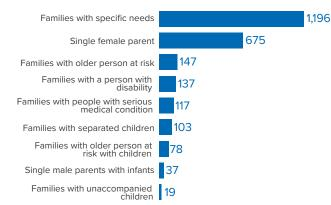
Refugees (individuals) by age and gender breakdown (Source: RRRC/UNHCR)



Trend of new arrivals (individuals) in 2018 (Source: RRRC/UNHCR)



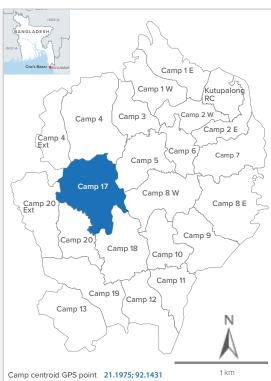
Refugees (HHs) with specific needs (Source: RRRC/UNHCR)



Abu Saleh Md. Obaidullah obaidollah@gmail.com; camp5rrrc@gmail.com +880 17 3129 1855/18 4746 6805 **SMS** Agency **ACTED** Christian Keilbach christian.keilbach@acted.org +880 18 5145 0509 Camp area 954,134 sq.m Total households 3,766 Total individuals 15,968 Population density 45 (sq.m per person) Children under 17 yrs. 8,842 Elephant watch towers 6 Fire points 60 Information points 2 2 Distribution centers 0 Police posts 148 Refugees (individuals) relocated from the camp

RRRC

Camp in Charge



Site Management (SM) (Source: UNHCR/ACTED)

Camp coordination meeting	Monthly
■ Emergency response coordination meeting	Bi-weekly
Presence of service monitoring agency	Yes
■ Feedback / complaint mechanism functioning	Yes
Safety Unit Volunteer (SUVs) functioning	Yes
No. of partners reached by CCCM trainings	1
No. of refugees committees	4

No. of partners' presence by sector (30) Protection (Source: Protection Sector, UNHCR/ACTED)



(Source: Sector/Sub-Sector 4WS, ACTED)					
AN	Site Management	HELVETAS/ACTED			
	Protection	BRAC, RI			
*	GBV	RI			
L ***	Child Protection	RI, PLAN, HI, AMURT/SKUS, BRAC			
	Shelter	BRAC			
=	WASH	NGOF, BDRCS, CARITAS, DSK, IOM, SCI, FRIENDSHIP, MSF-F, MSF-H, OBAT, SPACE			
*	NFIs/CRIs	BDRCS, CARITAS			
6	Nutrition	SCI, CWW, SARPV, SHED			
*	Health	HI, RI, SCI, HCB, FRIENDSHIP			
	Education	BRAC, SCI/DAM, MUKTI			
	Food Security	SCI, RIC, WFP			
1	Environment	IUCN, AF, SSS, BRAC			
	Assessment	HELVETAS/REACH, NPM/IOM			

No. of child friendly spaces	14
No. of multipurpose centres	2
No. of community centers	4
No. of women friendly spaces	6
No. of individuals benefitting from life skills	11,815
and resilience programme	
 No. of individuals at risk of GBV receiving 	5,848
PSS services	
 No. of individuals participating in GBV 	5,065
prevention programs	
No. of individuals benefitting from legal assistance/	0
counselling	
Presence of camp protection focal point	Yes

Camp Profile focused on the effective & efficient rolling out coordination and good governance at camp level, continuity and measuring of services & its minimum standard as being agreed by the respective sectors. The data used in the camp profile have been extracted from secondary and tertiary sources such as ISCG/Sector/WGs,

November 2018

	Shelter/Site Infrastructure/NFI (Source: Shelter Sector, UNHCR)			Health (Source: Health Sector, UNHCR, Protection Sector)	
	% of HHs received upgraded shelter kits	75		No. of health facilities	6
	No. of HHs received tie-down kits	5,143	•	No. of children benefitted from psycho-social activities	22,873
	No. of HHs received LPG assistance (Stove+Cylinder)	1,259		No. of outpatients for medical consultations	53,699
	No. of HHs received solar lamp	8,652		from the existing total health facility	•
	No. of street lights installed	260	•	No. of Community Health Workers (CHWs)	55
	No. of functional street lights	194			
	Bridge construction (Bamboo/Culvert) (m.)	609	\bigcap	Education (Source: Education Sector)	
	Retaining wall construction (running m.)	12,073			
	Footpath/Pathway construction (running m.)	TBC		No. of learning facilities established	62
	Drainage construction (running m.)	28,100		% of children aged 3-5 enrolled in	24
	Stair construction (running m.)	17,260		learning spaces	
-	WASH (Source: REACH-9)		•	% of children aged 6-14 enrolled in learning spaces	35
	No. of water points	741	•	% of children aged 15-17 enrolled in learning spaces	0
	No. of functional water points	619		No. of teachers' received foundational	47
	No. of latrines	1,389		teaching and content	
	No. of functional latrines	1,342			
				Food Security (Source: WFP)	
6	Nutrition (Source: Nutrition Sector, ACTED)			No. of HHs received general food distribution/e-vouchers	4,280
	No. of nutritional facilities	5		general rood distribution/c vouchers	
	No. of children screened and referred	TBC			

43

Site management service monitoring

No. of children treated with severe acute

malnutrition

Secto	or	Indicator	Sector standard	October achievement	Current achievement
	Site Management	Presence of camp manager/administrator	Yes/No	Yes	Yes
	Protection	% of persons benefitted from community based protection	100%	88%	91%
	Shelter	Usable area per person (sq.m)	20	46	45
-	WASH	No. of persons per water point	250	22	22
		No. of persons per latrine	20	13	11
	Health	No. of persons per health facility	6,000	3,609	2,661
	Education	% of children access to teaching & learning centre	100%	36%	60%
	Food Security	% of HHs received general food distribution/e-vouchers	100%	97%	114%

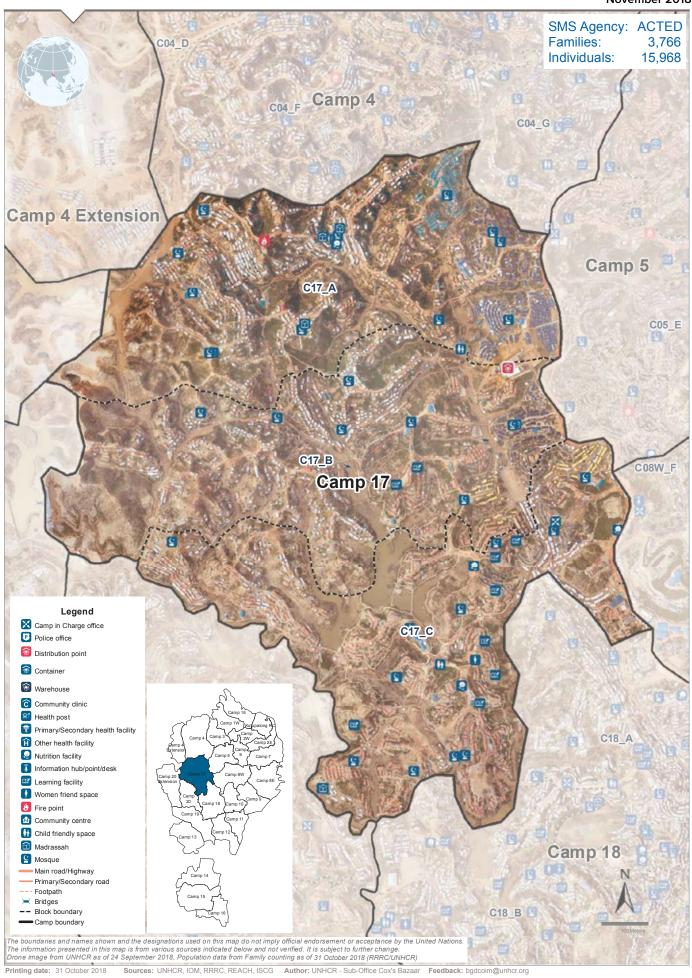


Less than 50%/minimum standard 50-80%/minimum standard



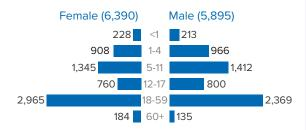






November 2018

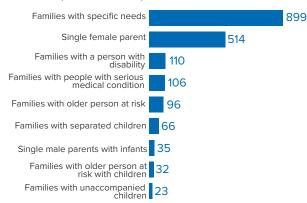
Refugees (individuals) by age and gender breakdown (Source: RRRC/UNHCR)



Trend of new arrivals (individuals) in 2018 (Source: RRRC/UNHCR)



Refugees (HHs) with specific needs (Source: RRRC/UNHCR)

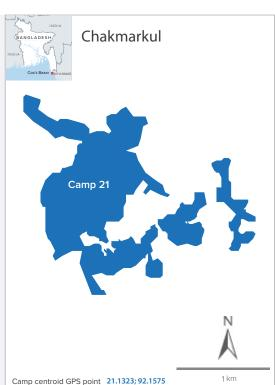


No. of partners' presence by sector (21)

(Source: Sector/Sub-sector 4Ws, ADRA)



Camp in Charge RRRC Md. M. Rahman Bhuiyan mahbub20th@gmail.com ##880 17 1262 3494 SMS Agency ADRA Md. Abdul Hannan Hira raianhira@gmail.com ##880 18 1996 7531/017 8015 9275 Camp area 404,103 sq.m
mahbub20th@gmail.com +880 17 1262 3494 SMS Agency ADRA Md. Abdul Hannan Hira raianhira@gmail.com +880 18 1996 7531/017 8015 9275 Camp area 404,103 sq.m
+880 17 1262 3494 SMS Agency ADRA Md. Abdul Hannan Hira
SMS Agency ADRA Md. Abdul Hannan Hira raianhira@gmail.com +880 18 1996 7531/017 8015 9275 Camp area 404,103 sq.m
Md. Abdul Hannan Hira raianhira@gmail.com +880 18 1996 7531/017 8015 9275 Camp area 404,103 sq.m
raianhira@gmail.com +880 18 1996 7531/017 8015 9275 Camp area 404,103 sq.m
+880 18 1996 7531/017 8015 9275 Camp area 404,103 sq.m
Camp area 404,103 sq.m
T
Total households 3,014
Total individuals 12,285
,
Population density 33
(sq.m per person) Children under 17 yrs 6.632
Children under 17 yrs. 6,632
Elephant watch towers 6
Fire points 60
Information points 2
4
Distribution centers 4
Distribution centers .
Police posts 0
Distribution centers .



Site Management (SM) (Source: UNHCR/ADRA)

Camp coordination meeting	Bi-weekly
Emergency response coordination meeting	Bi-weekly
Presence of service monitoring agency	Yes
Feedback / complaint mechanism functioning	Yes
Safety Unit Volunteer (SUVs) functioning	Yes
No. of partners reached by CCCM trainings	3
No. of refugees committees	3

Protection (Source: Protection Sector, UNHCR/ADRA)

	No. of child friendly spaces	9
	No. of multipurpose centres	1
	No. of community centers	1
	No. of women friendly spaces	5
	No. of individuals benefitting from life skills	1,292
	and resilience programme	
	No. of individuals at risk of GBV receiving PSS services	622
	No. of individuals participating in GBV prevention programs	10,303
•	No. of individuals benefitting from legal assistance/ counselling	885
	Presence of camp protection focal point	Yes

Camp Profile focused on the effective & efficient rolling out coordination and good governance at camp level, continuity and measuring of services & its minimum standard as being agreed by the respective sectors.

The data used in the camp profile have been extracted from secondary and tertiary sources such as ISCG/Sector/WGs,



November 2018

Shelter/Site Infrastructure/NFI Health (Source: Health Sector, UNHCR, Protection Sector) (Source: Shelter Sector, UNHCR) No. of health facilities 3 % of HHs received upgraded shelter kits 95 No. of children benefitted from psycho-social 2,655 No. of HHs received tie-down kits 2,909 activities No. of HHs received LPG assistance (Stove+Cylinder) 2,600 No. of outpatients for medical consultations 36,392 from the existing total health facility No. of HHs received solar lamp 3,819 25 No. of Community Health Workers (CHWs) 220 No. of street lights installed 148 No. of functional street lights 848 Bridge construction (Bamboo/Culvert) (m.) Education (Source: Education Sector, ADRA) 2,434 Retaining wall construction (running m.) 36 **TBC** No. of learning facilities established Footpath/Pathway construction (running m.) Drainage construction (running m.) 1,839 % of children aged 3-5 enrolled in 9 learning spaces Stair construction (running m.) 1,797 % of children aged 6-14 enrolled in 27 WASH (Source: REACH-9) learning spaces % of children aged 15-17 enrolled in 2 No. of water points 246 learning spaces 190 No. of functional water points No. of teachers' received foundational 70 teaching and content 582 No. of latrines 559 No. of functional latrines Food Security (Source: ICRC/ADRA) Nutrition (Source: Nutrition Sector, ADRA) 3,105 No. of HHs received general food distribution/e-vouchers 3 No. of nutritional facilities 1.650 No. of children screened and referred No. of children treated with severe acute 582

Site management service monitoring

malnutrition

Secto	r	Indicator	Sector standard	October achievement	Current achievement
AND	Site Management	Presence of camp manager/administrator	Yes/No	Yes	Yes
	Protection	% of persons benefitted from community based protection	100%	100%	100%
	Shelter	Usable area per person (sq.m)	20	22	22
-	WASH	No. of persons per water point	250	44	50
		No. of persons per latrine	20	21	21
	Health	No. of persons per health facility	6,000	2,456	4,095
	Education	% of children access to teaching & learning centre	100%	35%	38%
	Food Security	% of HHs received general food distribution/e-vouchers	100%	103%	103%

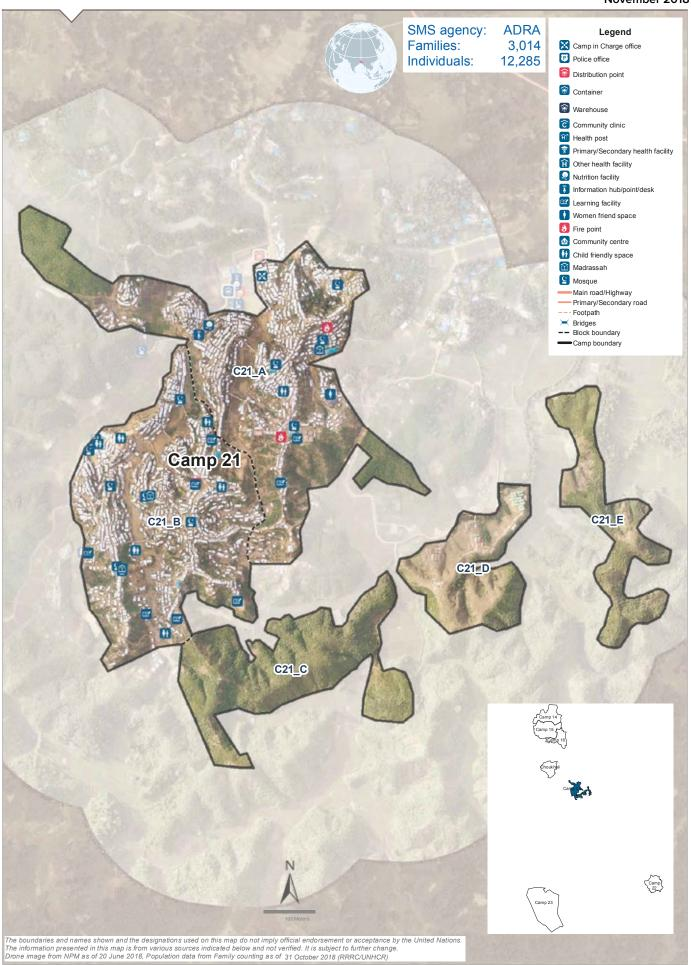


Less than 50%/minimum standard 50-80%/minimum standard







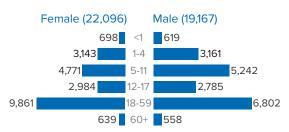




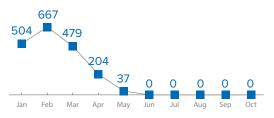
Monthly camp profile: Camp 26 (NYP EXT)

November 2018

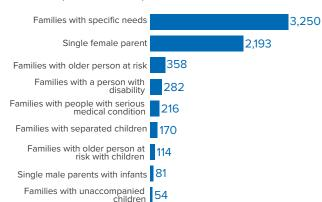
Refugees (individuals) by age and gender breakdown (Source: RRRC/UNHCR)



Trend of new arrivals (individuals) in 2018 (Source: RRRC/UNHCR)

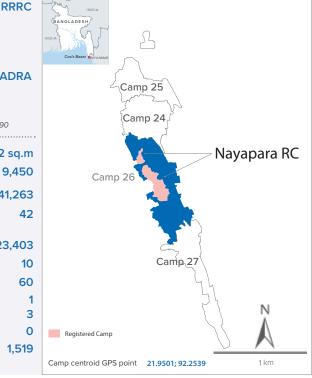


Refugees (HHs) with specific needs (Source: RRRC/UNHCR)





Camp in Charge




Site Management (SM) (Source: UNHCR/ADRA)

Camp coordination meeting	Bi-weekly
Emergency response coordination meeting	Bi-weekly
Presence of service monitoring agency	Yes
Feedback / complaint mechanism functioning	Yes
Safety Unit Volunteer (SUVs) functioning	Yes
No. of partners reached by CCCM trainings	TBC
No. of refugees committees	2

No. of partners' presence by sector (26) Protection (Source: Protection Sector, UNHCR/ADRA)





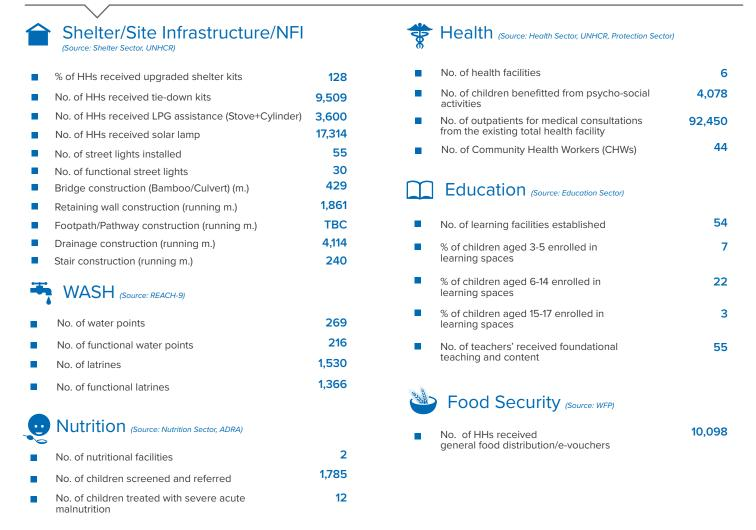
No. of child friendly spaces	5
No. of multipurpose centres	0
No. of community centers	2
No. of women friendly spaces	0
No. of individuals benefitting from life skills	126
and resilience programme	
No. of individuals at risk of GBV receiving	1,770
PSS services	
No. of individuals participating in GBV	722
prevention programs	
No. of individuals benefitting from legal assistance/	28
counselling	
Presence of camp protection focal point	Yes

Camp Profile focused on the effective & efficient rolling out coordination and good governance at camp level, continuity and measuring of services & its minimum standard as being agreed by the respective sectors. The data used in the camp profile have been extracted from secondary and tertiary sources such as ISCG/Sector/WGs,



Monthly camp profile: Camp 26 (NYP EXT)

November 2018



Site management service monitoring

Secto	or	Indicator	Sector standard	October achievement	Current achievement
	Site Management	Presence of camp manager/administrator	Yes/No	Yes	Yes
	Protection	% of persons benefitted from community based protection	100%	59%	38%
	Shelter	Usable area per person (sq.m)	20	37	42
=	WASH	No. of persons per water point	250	169	153
		No. of persons per latrine	20	29	27
	Health	No. of persons per health facility	6,000	7,612	6,877
	Education	% of children access to teaching & learning centre	100%	29%	23%
	Food Security	% of HHs received general food distribution/e-vouchers	100%	114%	107%



Less than 50%/minimum standard 50-80%/minimum standard

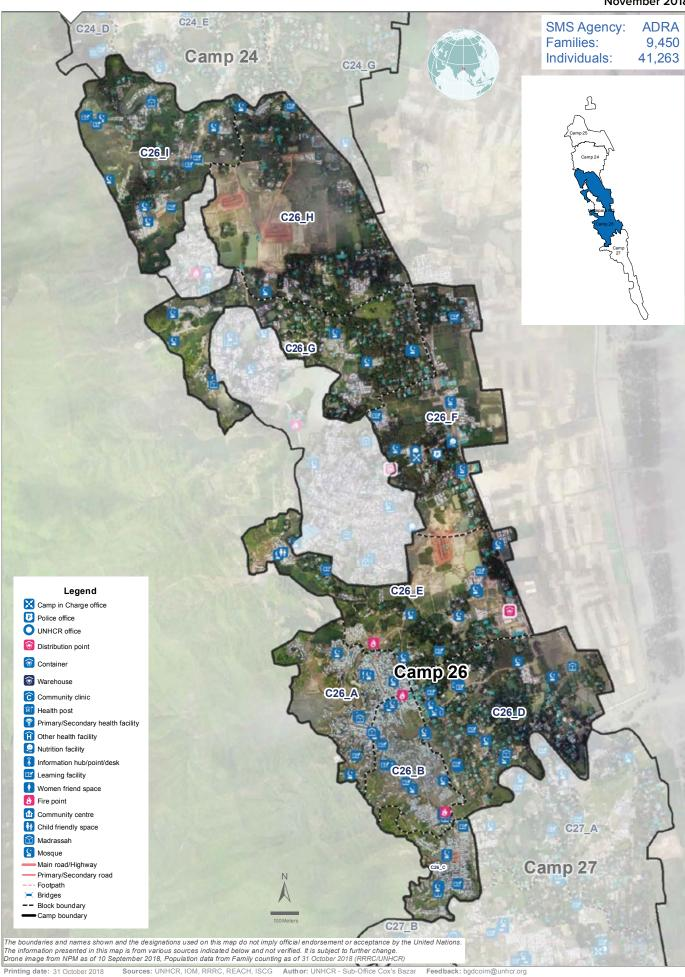






Monthly camp profile: Camp 26 (NYP EXT)

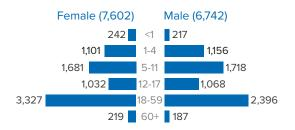
November 2018



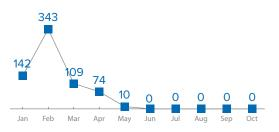
Monthly camp profile: Camp 27

November 2018

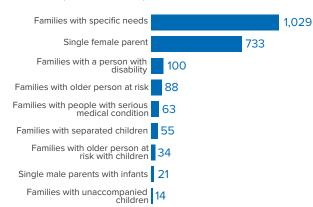
Refugees (individuals) by age and gender breakdown (Source: RRRC/UNHCR)



Trend of new arrivals (individuals) in 2018 (Source: RRRC/UNHCR)



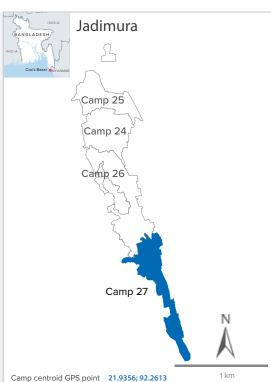
Refugees (HHs) with specific needs (Source: RRRC/UNHCR)



Jahangir Hossain jahangiras11400@gmail.com +880 17 3267 0344 **SMS** Agency **ADRA** Md. Rafiqul Islam rafiqul4695@gmail.com +880 17 1802 7690/018 4606 8222 Camp area 1,334,319 sq.m Total households Total individuals 14,344 Population density 93 (sq.m per person) 8.215 Children under 17 yrs. Elephant watch towers 2 60 Fire points 1 Information points 1 Distribution centers 0 Police posts 0 Refugees (individuals) relocated from the camp

RRRC

Camp in Charge




Site Management (SM) (Source: UNHCR/ADRA)

Camp coordination meeting	Bi-weekly
■ Emergency response coordination meeting	Bi-weekly
Presence of service monitoring agency	Yes
■ Feedback / complaint mechanism functioning	Yes
Safety Unit Volunteer (SUVs) functioning	Yes
No. of partners reached by CCCM trainings	1
No. of refugees committees	32

No. of partners' presence by sector (20) Protection (Source: Protection Sector, UNHCR/ADRA)





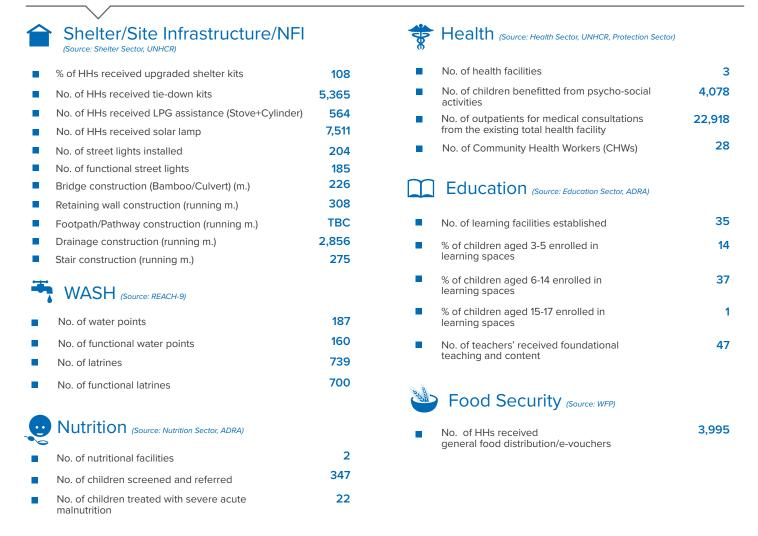
	No. of child friendly spaces	7
	No. of multipurpose centres	0
	No. of community centers	1
	No. of women friendly spaces	1
•	No. of individuals benefitting from life skills and resilience programme	126
	No. of individuals at risk of GBV receiving PSS services	1,770
	No. of individuals participating in GBV prevention programs	722
	No. of individuals benefitting from legal assistance/ counselling	28
	Presence of camp protection focal point	Yes

Camp Profile focused on the effective & efficient rolling out coordination and good governance at camp level, continuity and measuring of services & its minimum standard as being agreed by the respective sectors. The data used in the camp profile have been extracted from secondary and tertiary sources such as ISCG/Sector/WGs,



Monthly camp profile: Camp 27

November 2018



Site management service monitoring

Secto	or	Indicator	Sector standard	October achievement	Current achievement
	Site Management	Presence of camp manager/administrator	Yes/No	Yes	Yes
	Protection	% of persons benefitted from community based protection	100%	2%	100%
	Shelter	Usable area per person (sq.m)	20	72	93
-	WASH	No. of persons per water point	250	84	77
		No. of persons per latrine	20	21	19
De	Health	No. of persons per health facility	6,000	3,589	4,781
	Education	% of children access to teaching & learning centre	100%	38%	52%
	Food Security	% of HHs received general food distribution/e-vouchers	100%	26%	126%



Less than 50%/minimum standard 50-80%/minimum standard

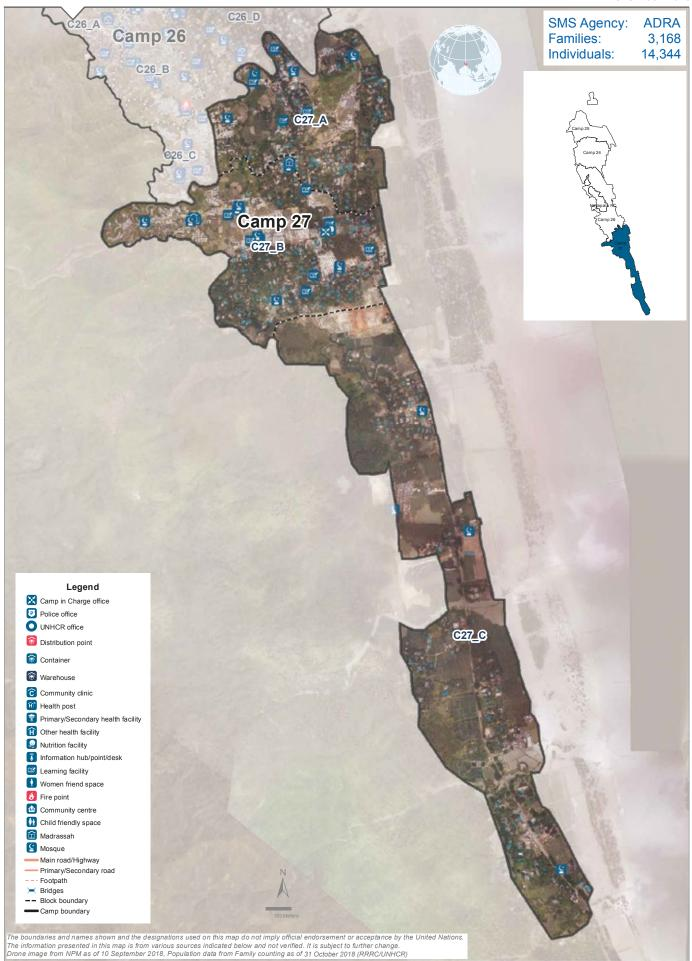






Monthly camp profile: Camp 27

November 2018

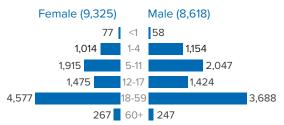


Printing date: 31 October 2018 Sources: UNHCR, IOM, RRRC, REACH, ISCG Author: UNHCR - Sub-Office Cox's Bazaar Feedback: bgdcoim@unhcr.org

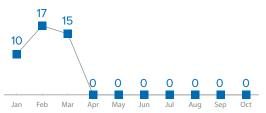
Monthly camp profile: Kutupalong RC

November 2018

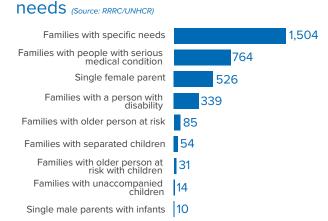
Refugees (individuals) by age and gender breakdown (Source: RRRC/UNHCR)



Trend of new arrivals (individuals) in 2018 (Source: RRRC/UNHCR)



Refugees (HHs) with specific



Camp in Charge RRRC Md. Rezaul Karim camp2rrrc@gmail.com +880 18 1935 9953 **SMS** Agency BRAC Roberts Sila Muthini rs.muthini@brac.net +880 17 0127 0739 Camp area 381,340 sq.m 3,529 Total households Total individuals 17,943 Population density 18 (sq.m per person) 9.164 Children under 17 yrs. Elephant watch towers 0 15 Fire points Information points Distribution centers Police posts 8 Refugees (individuals) relocated from the camp




Site Management (SM) (Source: UNHCR/BRAC)

Camp coordination meeting	Monthly
Emergency response coordination meeting	Ad-hoc
Presence of service monitoring agency	Yes
Feedback / complaint mechanism functioning	Yes
Safety Unit Volunteer (SUVs) functioning	Yes
No. of partners reached by CCCM trainings	6
No. of refugees committees	1

No. of partners' presence by sector (14) Protection (Source: Protection Sector, UNHCR)

(Source: Sector/Sub-sector 4Ws, BRAC)



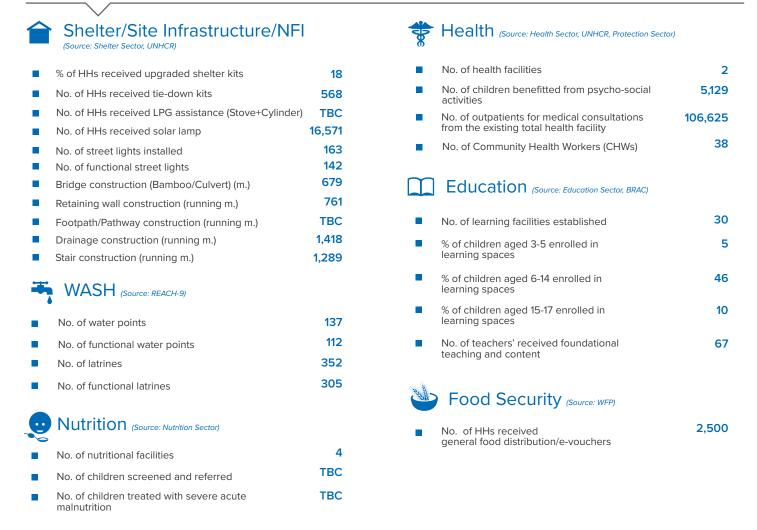
No. of child friendly spaces	1
No. of multipurpose centres	0
No. of community centers	1
No. of women friendly spaces	2
No. of individuals benefitting from life skills	2,957
and resilience programme	
No. of individuals at risk of GBV receiving	5,299
PSS services	
No. of individuals participating in GBV	11,599
prevention programs	
No. of individuals benefitting from legal assistance/	147
counselling	
Presence of camp protection focal point	Yes

Camp Profile focused on the effective & efficient rolling out coordination and good governance at camp level, continuity and measuring of services & its minimum standard as being agreed by the respective sectors. The data used in the camp profile have been extracted from secondary and tertiary sources such as ISCG/Sector/WGs.



Monthly camp profile: Kutupalong RC

November 2018



Site management service monitoring

Secto	r	Indicator	Sector standard	October achievement	Current achievement
	Site Management	Presence of camp manager/administrator	Yes/No	Yes	Yes
	Protection	% of persons benefitted from community based protection	100%	100%	100%
	Shelter	Usable area per person (sq.m)	20	18	18
-	WASH	No. of persons per water point	250	55	131
		No. of persons per latrine	20	24	51
	Health	No. of persons per health facility	6,000	6,336	8,972
	Education	% of children access to teaching & learning centre	100%	61%	61%
	Food Security	% of HHs received general food distribution/e-vouchers	100%	67	71%



Less than 50%/minimum standard 50-80%/minimum standard

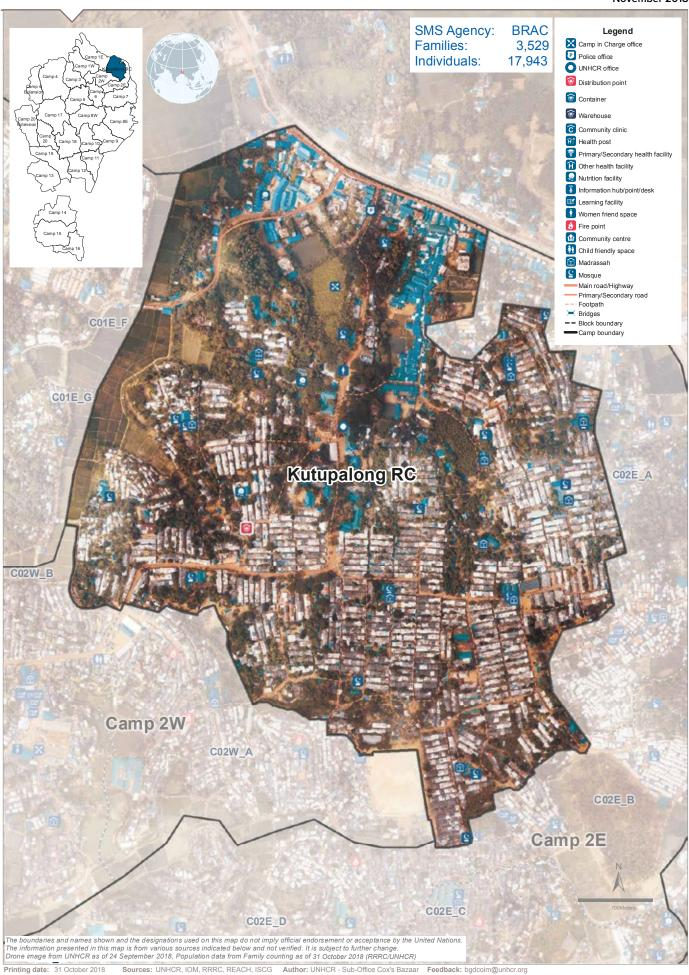






Monthly camp profile: Kutupalong RC

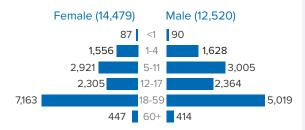
November 2018



Monthly camp profile: Nayapara RC

November 2018

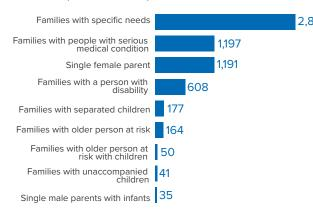
Refugees (individuals) by age and gender breakdown (Source: RRRC/UNHCR)



Trend of new arrivals (individuals) in 2018 (Source: RRRC/UNHCR)



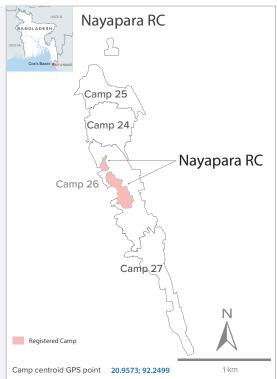
Refugees (HHs) with specific needs (Source: RRRC/UNHCR)



Md. Abdul Hannan cicnayapara@gmail.com +880 18 1852 3324 **SMS** Agency **ADRA** Shaikh Ashraf Ali ashrafbagerhat@gmail.com +880 17 2870/ 015 5002 8590 Camp area 322,311 sq.m 5,723 Total households Total individuals 26,999 Population density (sq.m per person) 13,956 Children under 17 yrs. Elephant watch towers 0 Fire points 60 Information points 1 2 Distribution centers 0 Police posts Refugees (individuals) 0 relocated from the camp

RRRC

Camp in Charge



Site Management (SM) (Source: UNHCR/ADRA)

Camp coordination meeting	Bi-weekly
Emergency response coordination meeting	Bi-weekly
Presence of service monitoring agency	Yes
Feedback / complaint mechanism functioning	Yes
Safety Unit Volunteer (SUVs) functioning	Yes
No. of partners reached by CCCM trainings	TBC
No. of refugees committees	1

No. of partners' presence by sector (19) Protection (Source: Protection Sector, UNHCR/ADRA)



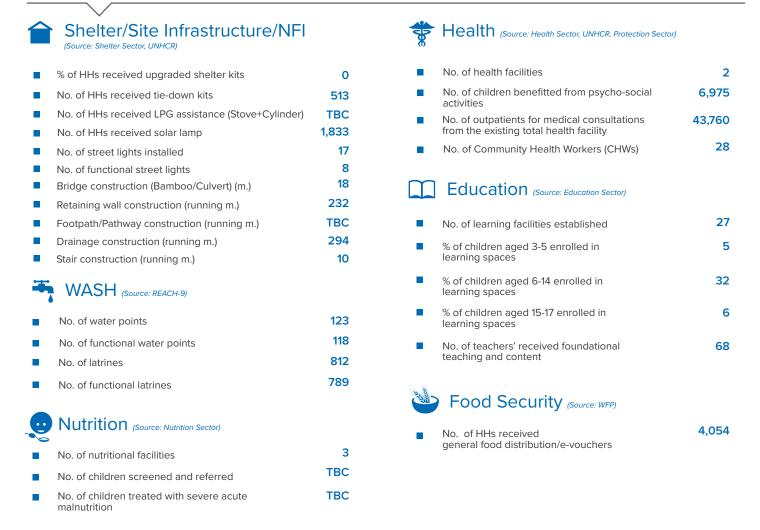


	No. of child friendly spaces	1
	No. of multipurpose centres	0
	No. of community centers	2
	No. of women friendly spaces	0
•	No. of individuals benefitting from life skills and resilience programme	3,629
•	No. of individuals at risk of GBV receiving PSS services	220
•	No. of individuals participating in GBV prevention programs	555
•	No. of individuals benefitting from legal assistance/counselling	126
	Presence of camp protection focal point	Yes

Camp Profile focused on the effective & efficient rolling out coordination and good governance at camp level, continuity and measuring of services & its minimum standard as being agreed by the respective sectors. The data used in the camp profile have been extracted from secondary and tertiary sources such as ISCG/Sector/WGs.

Monthly camp profile: Nayapara RC

November 2018



Site management service monitoring

Indicator	Sector standard	October achievement	Current achievement
Presence of camp manager/administrator	Yes/No	Yes	Yes
% of persons benefitted from community based protection	100%	TBC	100%
Usable area per person (sq.m)	20	TBC	12
No. of persons per water point	250	TBC	220
No. of persons per latrine	20	TBC	33
No. of persons per health facility	6,000	TBC	13,500
% of children access to teaching & learning centre	100%	TBC	42%
% of HHs received general food distribution/e-vouchers	100%	TBC	71%
	Presence of camp manager/administrator % of persons benefitted from community based protection Usable area per person (sq.m) No. of persons per water point No. of persons per latrine No. of persons per health facility % of children access to teaching & learning centre % of HHs received general food	Presence of camp manager/administrator % of persons benefitted from community based protection Usable area per person (sq.m) No. of persons per water point No. of persons per latrine 20 No. of persons per health facility 6,000 % of children access to teaching & learning centre % of HHs received general food 100%	Presence of camp manager/administrator Yes/No Yes % of persons benefitted from community based protection Usable area per person (sq.m) 20 TBC No. of persons per water point 250 TBC No. of persons per latrine 20 TBC No. of persons per health facility 6,000 TBC % of children access to teaching & learning centre % of HHs received general food 100% TBC



Less than 50%/minimum standard 50-80%/minimum standard







Monthly camp profile: Nayapara RC

November 2018

