## SOMALIA | Displacements dashboard | Protection & Return Monitoring Network (PRMN) | Part 1 of 3 **Internal Displacements during October 2017**



32,000 internal displacements in 1,062,000

internal displacements vear-to-date

#### **HIGHLIGHTS**

month

Reports from the UNHCR-led Protection and Return Monitoring Network (PRMN) indicate that some 32,000 individuals have been newly displaced countrywide during the month of October (down from 49.000 in September). The main reason given for the displacements was drought-related for 23,000 and conflict or insecurity-driven for 8,000. While the majority of the conflict related displacements continue to stem from Lower Shabelle (7,000), a spike in conflict induced displacements was noted in Galmudug as a result of skirmishes between clan militias near the Galmudug-Puntland border. In addition, an increase in new displacements (500 individuals) within Baidoa district was noted attributed to either Al Shabaab threats or the ongoing action against Al Shabaab by AMISOM and the Somali National Army. In addition, approximately 1,200 IDP returns were monitored during the month within Baidoa district.

Cumulative drought related displacements monitored by PRMN in the period 1 November 2016 to 31 October 2017 now total approximately 949,000 (or 860,000 year to date). Conflictrelated displacements during 2017 have reached approximately 172.000.

While the *Deyr* rainy season commenced in most of the country during October, rainfall has been below average and poorly distributed (FSNAU Somalia Seasonal Monitor). The onset of the rainy season typically leads to increased IDP returns though no significant spike has been monitored by PRMN partners thus far. Rain also may reduce some movements as many unpaved roads become impracticable.

#### INTERACTIVE DASHBOARD

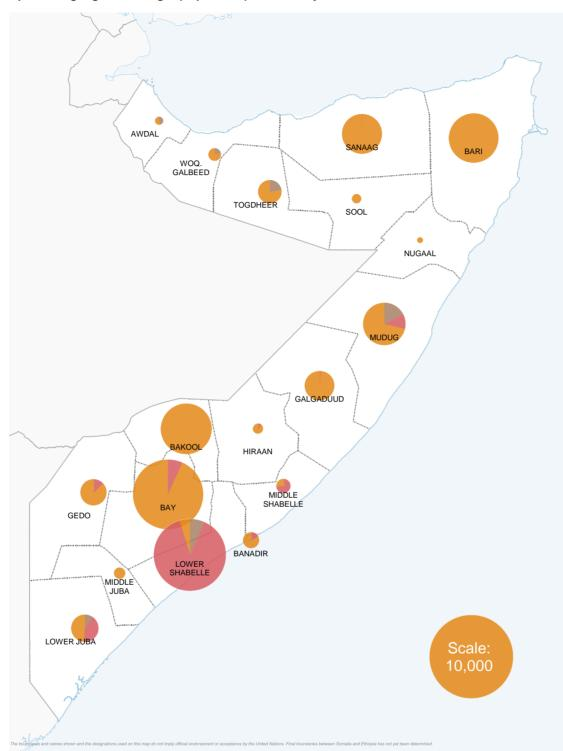
An interactive online dashboard showing trends of internal displacements filterable by regions of origin and departure may be found at the following link (together with the underlying

https://unhcr.github.io/dataviz-somalia-prmn/index.html

#### About PRMN

The PRMN (Protection & Return Monitoring Network) is a UNHCR-led project which identifies and reports on displacements (including returns) of populations in Somalia. The network also identifies and reports on protection risks and incidents underlying such movements. Only figures collected by PRMN are reported above. Not all displacements in Somalia are captured. This dashboard should be read in conjunction with the Notes on PRMN Methodology (https://goo.gl/HQwirQ) which outline the approach and certain limitations. The figures shown are for numbers of individuals and are based on interviews at destination

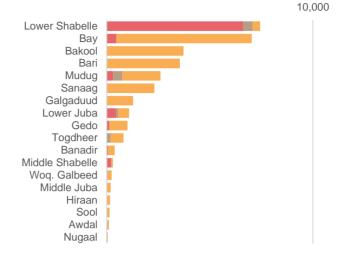
#### Map showing regions of origin (departures) in month by reason



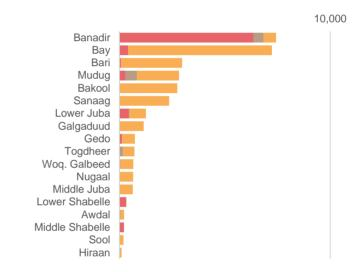
#### Daily displacement trend over last two months



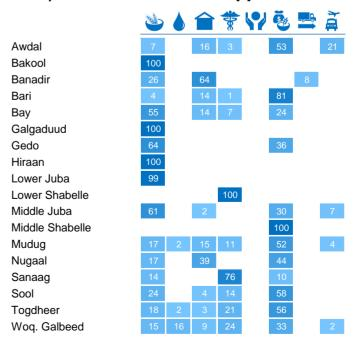
## Displacement origins in month




#### Displacement destinations in month



#### Priority needs of new arrivals in month [1]



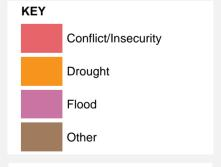
## **OCTOBER** 2017







PRMN does not capture all returns by previously displaced people to their home locations. Returns figures are not included in internal displacements totals.



### **NOTES**

[1] Priority needs are those expressed by displaced households on arrival or by key informants. A darker colour indicates larger proportion of the need within the region and numbers indicate percentage of all needs expressed within region.

UNHCR is grateful for the generous contributions of donors who have directly contributed to the UNHCR Somalia operation in 2017































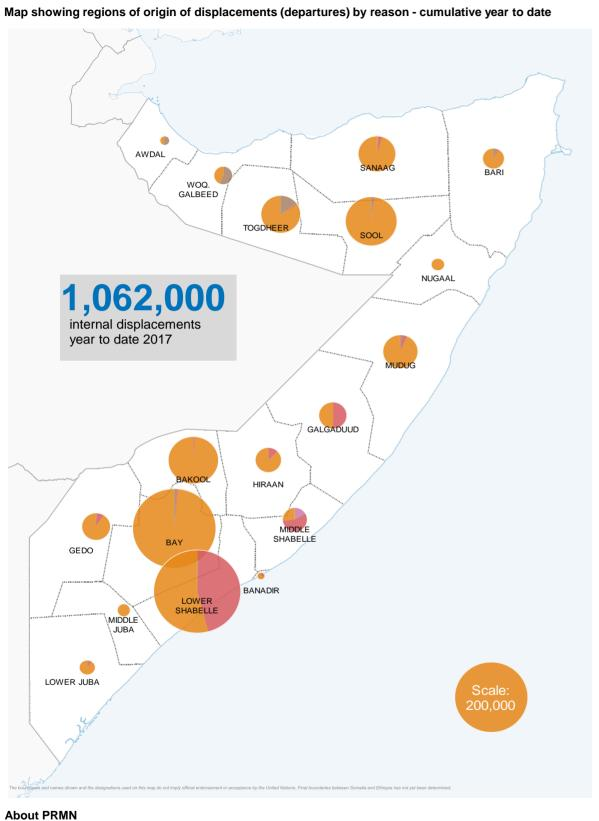
Contact: SOMMOPMN@unhcr.org Further information/data available on request

**Implementing** partner:



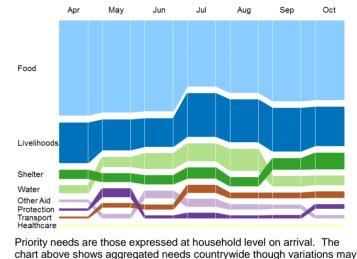
## SOMALIA | Displacements dashboard | Protection & Return Monitoring Network (PRMN) | Part 2 of 3 **Cumulative Internal Displacements and Trends 1 January - 31 October 2017**



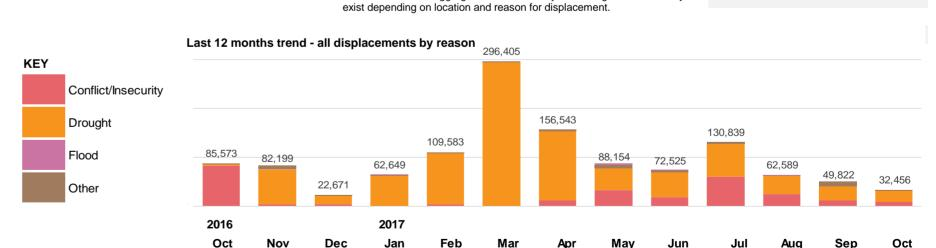


The PRMN (Protection & Return Monitoring Network) is a UNHCR-led project which identifies and reports on displacements of populations in Somalia as well as protection incidents. This dashboard should be read in conjunction with the Notes on PRMN Methodology (https://goo.gl/HQwirQ) which outline the approach and certain limitations. The figures shown are for numbers of individuals and are based on interviews at destination.

#### Displacement origins year to date Displacements age and gender breakdown 100,000 200,000 Age Lower Shabelle Bav 60+ Sool Bakool Toadheer 13.7% 18-59 Sanaag Mudug 8.2% 12-17 Gedo Galgaduud Hiraan 11.2% 5-11 Middle Shabelle Rari 0-4Wog. Galbeed Lower Juba Middle Juba Note: disaggregated data for displaced persons are based on those Nugaal displacement reports where data has been collected at household level Awdal Banadir Displacement destinations year to date Trends of priority needs (first need expressed) 100,000 200,000



#### 2017 YEAR TO DATE Top district destinations YTD 251,111 Baidoa 239,130 Mogadishu 44,510 Marka 43,177 Buuhoodle Gaalkacvo 33.789 33,733 Laas Caanood Conflict origins year to date Lower Shabelle Galgaduud 14,976 Middle Shabelle 13,741 Hiraan 3.217 Gedo 2.638 Other 8,604 Top drought origin districts Baydhaba 147,833 97,641 Kurtunwaarey **5**2,560 Diinsoor 37,954 Qansax Dheere Caynabo 30,204 Waajid 27,206



UNHCR is grateful for the generous contributions of donors who have directly contributed to the UNHCR Somalia operation in 2017























Conflict/Insecurity

Drought

Other

Flood

Total

Banadir

Sanaag

Bakool Galgaduud

Gedo

Bari

Awdal

Nugaal |

Wog. Galbeed Mudug

Middle Shabelle

Lower Juba

Middle Juba Hiraan

Sool Toadheer

Lower Shabelle



83,280

2,262

85,573

31

n





4,408

71,031

6,760

82,199

0

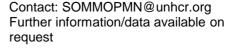
3,194

18,210

1,267

22,671

0



109,583

3,274

106,100

209

891

293,361

296,405

2,153

n

11,814

142,018

156,543

2,711

0

32,400

45,931

5,587

4.236

88,154

604

118

5

61,922

62,649



18,170

52,197

2,152

72,525

6

60,027

68,667

2,145

130,839

0



25,113

36,731

62,589

738

11,107

30,151

8,564

49,822

0

8,266

22,873

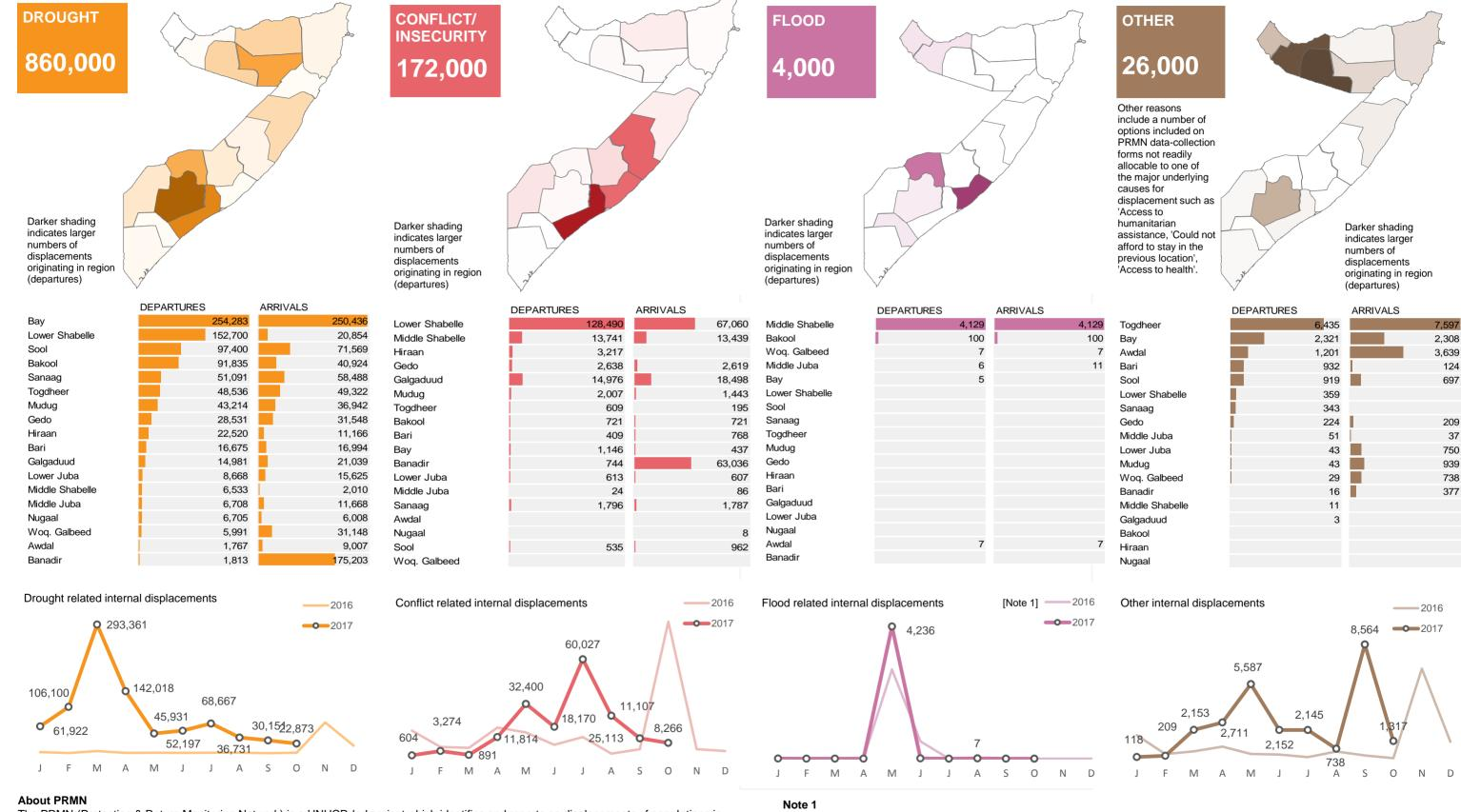
1,317

32,456

0

# SOMALIA | Displacements dashboard | Protection & Return Monitoring Network (PRMN) | Part 3 of 3 Cumulative displacements and trends by reason and region 1 January - 31 October 2017





The PRMN (Protection & Return Monitoring Network) is a UNHCR-led project which identifies and reports on displacements of populations in Somalia as well as protection incidents. This dashboard should be read in conjunction with the <u>Notes on PRMN Methodology</u> (https://goo.gl/HQwirQ) which outline the approach and certain limitations.

PRMN partners record displacements by interviewing displaced households and key informants. The figures shown are based on interviews "on arrival" i.e. at destination. However, in some circumstances, displacements reported "on departure" may be significant for example, 59,000 displacements due to floods in Belet Weyne in May 2016 are not included in the figures above.

UNHCR is grateful for the generous contributions of donors who have directly contributed to the UNHCR Somalia operation in 2017





























