

Camp Profile: Um Rakuba Refugee Camp

(as of 9 March 2022)

SUDAN

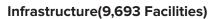
Settlement Overview

In support of the Government of Sudan's response to the ongoing influx of refugees from Ethiopia's Tigray region to eastern Sudan, UNHCR, partners, and other UN agencies set up a new refugee camp in Um Rakuba-Gedaref State at the end of 2020.

UNHCR Information Management team held a camp profiling (GIS) mission to the designated Um Rakuba refugee camp in February, 2022 to promptly assess, map, and present the available facilities on the ground and analyze the gaps and needs for a better response, based on the minimum Sphere and Humanitarian standards.

Camp Overview

19,189 Individuals (as of 28th Feb 2022)



Protection Service Points(22)





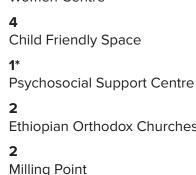
Women Centre

4

Ethiopian Orthodox Churches

2

Mosque





Square Kilometres



Secondary Schools


3 Youth Centres

Shelter(4,195)

Ĥ

2.441 **Emergency Tents**

790 Transitional Shelter



964

WASH(5,261)

38

6

183

2,987

Latrine

1,960

87

Shower

Handwashing Points

Water Source

Borehole

Water Points

HEALTH(6)





Covid Isolation Centre

Solar Street Lights

FOOD(3)

*

1 Food Distibution Area

5552 2 Hot Meal Area

Other

2 1 **Police Station**