



Camp profile focused for the effective and efficient coordination at camp level; continuity of service monitoring as per the minimum or sectors' standard; care and maintenance of the service provisions; and immediate future planning for bridging the gaps.

In collaboration with









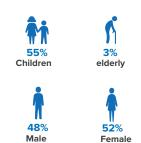


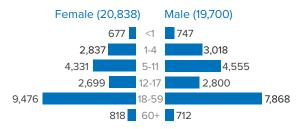
# Index of camp profiles

Camp name	SMS agency	Page no	
■ Camp 1E	■ BRAC	■ 1-3	
■ Camp 1W	<ul><li>ACTED</li></ul>	■ 4-6	
Camp 2E	DRC	■ 7-9	
Camp 2W	DRC	■ 10-12	
Camp 3	<ul><li>ACTED</li></ul>	<b>13-15</b>	
Camp 4	<ul><li>ACTED</li></ul>	<b>16-18</b>	
<ul><li>Camp 4 Extension</li></ul>	<ul><li>ACTED</li></ul>	■ 19-21	
Camp 5	DRC	■ 22-24	
Camp 6	<ul><li>DRC</li></ul>	■ 25-27	
Camp 7	■ BRAC	■ 28-30	
Camp 17	<ul><li>ACTED</li></ul>	■ 31-33	
Camp 21	ADRA	■ 34-36	
Camp 26	ADRA	■ 37-39	
Camp 27	<ul><li>ADRA</li></ul>	■ 40-42	
<ul><li>Kutupalong RC</li></ul>	■ BRAC	<b>43-45</b>	
<ul><li>Nayapara RC</li></ul>	ADRA	<b>46-48</b>	

August 2019

## Refugees (individuals) by age and gender breakdown (Source: RRRC/UNHCR)

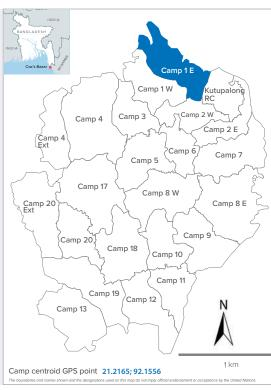




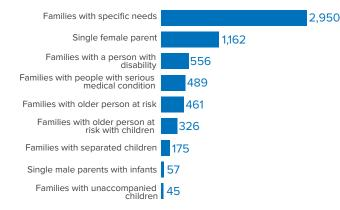
#### Mr. Md. AtiquI Islam camp1e@rrrc.gov.bd +880 18 4746 6801 **SMS** Agency **BRAC** Helen Colon Omana helen.colon@brac.net +880 18 4453 0164 Camp area 633,583 sq.m Total households 9,333 Total individuals 40,538 Population density 14 (sq.m per person) Children under 17 yrs. 21,664 2 Elephant watch towers Fire points 60 Information points 3 8 Distribution centers (all type) 0 Police posts Refugees (individuals) relocated from the camp

**Camp in Charge** 

**RRRC** 



## Refugees (HHs) with specific needs (Source: RRRC/UNHCR)



## Site Management (SM) (Source: UNHCR/BRAC)

Camp coordination meeting	Bi-weekly
■ Emergency response coordination meeting	Weekly
Presence of service monitoring agency	Yes
■ Feedback / complaint mechanism functioning	g Yes
<ul><li>Safety Unit Volunteer (SUVs) functioning</li></ul>	Yes
No. of partners reached by CCCM trainings	19
No. of refugees committees	3

## No. of partners' presence by sector (28) Protection (Source: Protection Sector/BRAC)

Assessment

(Source: Sector/Sub-sector 4Ws, BRAC)				
<b>AN</b>	Site Management	BRAC		
*	Protection	TAI, HI, CBM/CDD		
*	GBV	RTMI, CARE/COAST, RI, TAI, IRC, MUKTI		
<b>S</b>	Child Protection	BRAC, HI, SCI, RI, CODEC, BITA, IRC		
	Shelter/NFIs	BRAC, BDRCS		
-	WASH	BRAC, ACF, TdH		
<b>©</b>	Nutrition	TdH, BRAC, MI/GK		
*	Health	BRAC, RTMI, HI, GK		
	Education	CODEC, NRC, SCI, SCI/YPSA, BRAC, Plan, DAM, COAST, RISDA, COTE, MUKTI, CIB		
	CwC	ACF, BRAC, SCI, TAI, BITA		
<b>d</b>	Food Security	BRAC, CODEC		
· P	Environment	IUCN		

No. of child friendly spaces	13
No. of counselling centres	2
No. of mental health service centres (MHSC)	1
No. of health facility with GBV CM/PSS	0
No. of integrated community centres	1
No. of children benefitting from PSS activities	2,115
No. of individuals benefitting from life skills and	413
resilience programming	
No. of safe space for women and girls (SSWG)	3
No. of women led community centre (WLCC)	0

Camp Profile focused on the effective & efficient rolling out coordination and good governance at camp level, continuity and measuring of services & its minimum standard as being agreed by the respective sectors.

The data used in the camp profile have been extracted from secondary and tertiary sources such as ISCG/Sector/WGs,

HELVETAS/REACH, NPM/IOM



August 2019

	Shelter/Site Infrastructure/NFI  (Source: Shelter Sector, UNHCR, BRAC)			Health (Source: BRAC)	
■ No	o. of HHs received partial shelter kits	2,916	•	No. of health facilities	6
■ No	o. of HHs received pre-monsoon kits	9,371		No. of outpatients for medical consultations *	15,291
■ No	o. of HHs received LPG assistance (Stove+Cylinder)	6,523		from the existing total health facility	
■ No	o. of HHs received portable light	8,823	•	No. of Community Health Workers (CHWs)	63
■ No	o. of street lights installed	205			
■ No	o. of functioning street lights	186			
Bri	idge (including bamboo/culvert) construction (m.) *	52	$\square$	Education (Source: Education Sector, BRAC)	
Re	etaining wall construction (running m.) ★	2,970			
■ Fo	ootpath/Pathway construction (running m.) *	1,519	•	No. of learning facilities established	272
■ Dr	rainage construction (running m.) *	15,235		% of children aged 3-5 enrolled in	31
■ Sta	air construction (running m.) *	2,247		learning spaces	
<b>₩</b>	WASH (Source: UNHCR)		•	% of children aged 6-14 enrolled in learning spaces	37
■ N	o. of water points	807	•	% of children aged 15-17 enrolled in learning spaces	3
■ N	o. of functional water points	564	•	No. of teachers' received foundational	387
■ No	o. of latrines	1,980		teaching and content	
■ No	o. of functional latrines (chambers)	1,480		Food Security (Source: WFP)	
<b>●</b> N	Source: Nutrition Sector, BRAC)		•	No. of HHs received general food distribution/e-vouchers	8,982
■ No	o. of nutritional facilities	6		-	
	o. of children treated with severe acute alnutrition	55			

## Site management service monitoring

Secto	r	Indicator	Sector standard	June, 2019 achievement	August, 2019 achievement
<b>A</b>	Site Management	Presence of camp manager/administrator	Yes/No	Yes	Yes
	Protection	% of persons reached by community-led messaging on key protection risks	100%	152%	181%
	Shelter	Usable area per person (sq.m)	20	16	16
-	WASH	No. of persons per water point	250	50	50
		No. of persons per latrine	20	20	20
***	Health	No. of persons per health facility	6,000	4,504	6,756
	Education	% of children access to teaching & learning centre	100%	155%	67%
	Food Security	% of HHs received general food distribution/e-vouchers	100%	98%	96%



Less than 50%/minimum standard

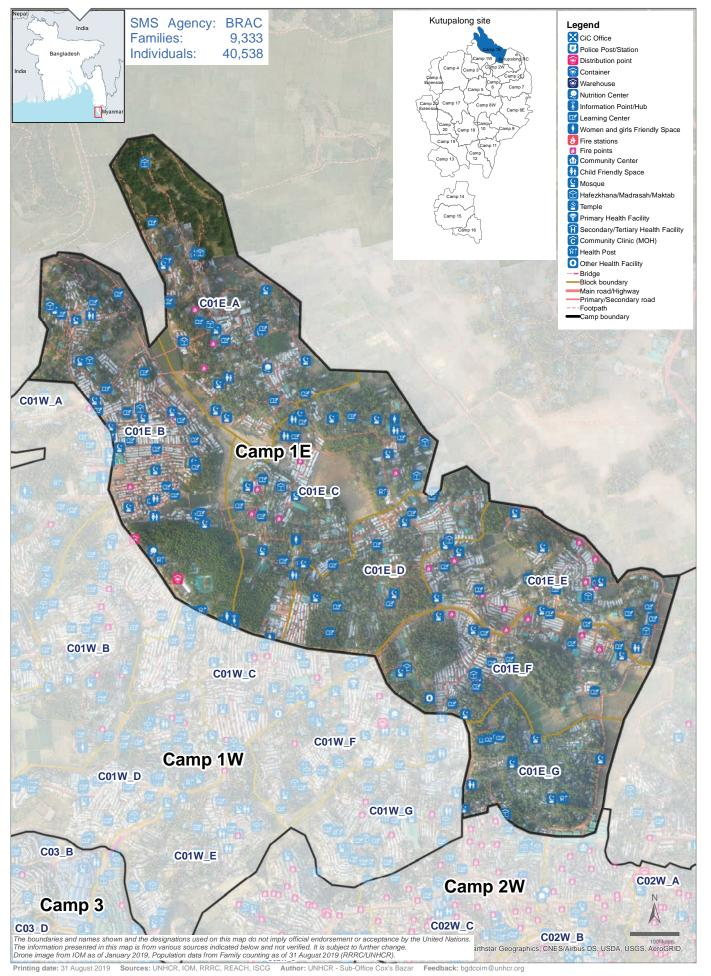


50-80%/minimum standard



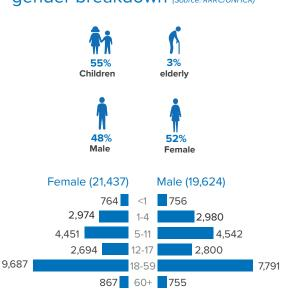






August 2019

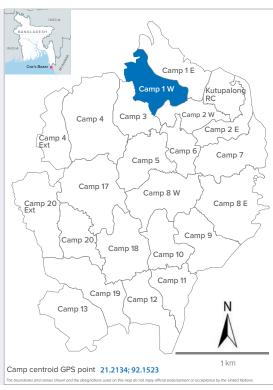
## Refugees (individuals) by age and gender breakdown (Source: RRRC/UNHCR)



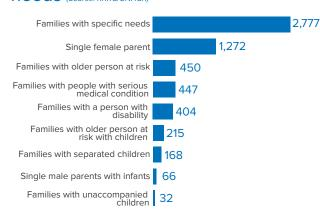
#### Mr. Md. AtiquI Islam camp1e@rrrc.gov.bd +880 18 4746 6801 **SMS** Agency **ACTED** Madeline Green Armytage madeline.green-armytage@acted.org +880 18 3207 5570 534,394 sq.m Camp area Total households 9,477 Total individuals 41,061 Population density 10 (sq.m per person) 21,961 Children under 17 yrs. Elephant watch towers 10 Fire points 60 0 Information points Distribution centers (all type) 0 Police posts 62 Refugees (individuals) relocated from the camp

**Camp in Charge** 

**RRRC** 



## Refugees (HHs) with specific needs (Source: RRRC/UNHCR)



# Site Management (SM) (Source: UNHCR/ACTED)

Camp coordination meeting	Monthly
Emergency response coordination meeting	Ad-hoc
Presence of service monitoring agency	Yes
Feedback / complaint mechanism functioning	Yes
Safety Unit Volunteer (SUVs) functioning	Yes
No. of partners reached by CCCM trainings	6
No. of refugees committees	4

## No. of partners' presence by sector (28) Protection (Source: Protection Sector, UNHCR/BRAC)

Assessment

(Source: Sector/Sub-sector 4Ws, ACTED)				
Site Management	HELVETAS/ACTED			
Protection	TAI, HI			
<b>₩</b> Î GBV	TAI, CARE/COAST, MUKTI, RI, RTMI, DCA, CPI, IRC			
Child Protection	RI, BRAC, HI, SCI, CODEC, BITA, IRC			
Shelter/NFIs	BRAC, CARITAS, BDRCS			
WASH	BRAC, ACF			
• Nutrition	TDH, ACF, BRAC			
* Health	GK, HI, RTMI, CPI, HAEFA			
Education	CODEC, NRC, SCI, BRAC, Plan, MUKTI, COAST, COTE			
T THE CWC	BRAC, SCI, TAI			
Food Security	BRAC, CODEC			
Environment	IUCN, CNRS			

No. of child friendly spaces	11
No. of counselling centres	6
No. of mental health service centres (MHSC)	4
No. of health facility with GBV CM/PSS	4
No. of integrated community centres	1
No. of children benefitting from PSS activities	1,932
No. of individuals benefitting from life skills and	988
resilience programming	
No. of safe space for women and girls (SSWG)	0
No. of women led community centre (WLCC)	0

Camp Profile focused on the effective & efficient rolling out coordination and good governance at camp level, continuity and measuring of services & its minimum standard as being agreed by the respective sectors.

The data used in the camp profile have been extracted from secondary and tertiary sources such as ISCG/Sector/WGs,

HELVETAS/REACH, NPM/IOM



August 2019

	Shelter/Site Infrastructure/NFI (Source: Shelter Sector, UNHCR, ACTED)			Health (Source: ACTED)	
	No. of HHs received partial shelter kits	3,055	•	No. of health facilities	2
	No. of HHs received tie-down kits	9,416	•	No. of outpatients for medical consultations * from the existing total health facility	10,449
	No. of HHs received LPG assistance (Stove+Cylinder)	6,637		No. of Community Health Workers (CHWs)	80
	No. of HHs received portable light	8,862			
	No. of street lights installed	369			
	No. of functional street lights	317			
	Bridge (including bamboo/culvert) construction (m.) ★	250	$\mathbf{m}$	Education (Source: Education Sector, ACTED)	
	Retaining wall construction (running m.) *	7,360		,	
	Footpath/Pathway construction (running m.) ★	1,557		No. of learning facilities established	495
	Drainage construction (running m.) ★	14,914		% of children aged 3-5 enrolled in	17
	Stair construction (running m.) ★	4,399		learning spaces	
<b>-</b>	WASH (Source: UNHCR)		•	% of children aged 6-14 enrolled in learning spaces	27
	No. of water points	703		% of children aged 15-17 enrolled in learning spaces	1
	No. of functional water points	492		No. of teachers' received foundational	332
	No. of latrines	1,496		teaching and content	
	No. of functional latrines (chambers)	1,099		Food Security (Source: WFP)	
<b>6</b>	Nutrition (Source: Nutrition Sector, ACTED)		•	No. of HHs received general food distribution/e-vouchers	8,442
	No. of nutritional facilities	4			
•	No. of children treated with severe acute malnutrition	123			

## Site management service monitoring

Sector	r	Indicator	Sector standard	June, 2019 achievement	August, 2019 achievement
	Site Management	Presence of camp manager/administrator	Yes/No	Yes	Yes
	Protection	% of persons reached by community-led messaging on key protection risks	100%	129%	143%
	Shelter	Usable area per person (sq.m)	20	13	13
-	WASH	No. of persons per water point	250	58	58
		No. of persons per latrine	20	27	27
	Health	No. of persons per health facility	6,000	13,687	20,531
	Education	% of children access to teaching & learning centre	100%	41%	41%
	Food Security	% of HHs received general food distribution/e-vouchers	100%	80%	80%



Less than 50%/minimum standard

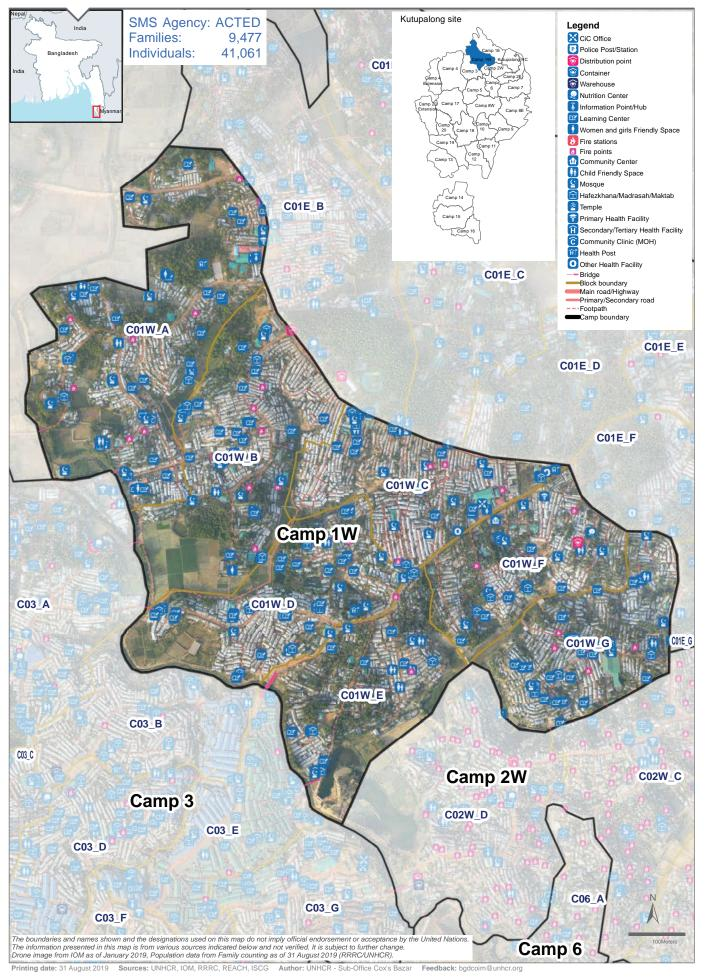


50-80%/minimum standard







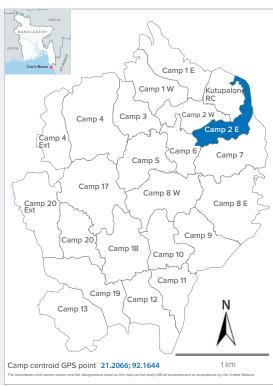


August 2019

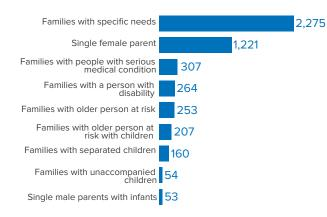
## Refugees (individuals) by age and gender breakdown (Source: RRRC/UNHCR)



#### **Camp in Charge RRRC** Md. Khalilur Rahman Khan camp2e@rrrc.gov.bd +880 18 1935 9953 **SMS** Agency DRC Fazlur Rahman fazlur.rahman@drc.ngo +880 18 6871 0443 390,853 sq.m Camp area Total households 7,299 Total individuals 30,168 Population density 11 (sq.m per person) 16,451 Children under 17 yrs. Elephant watch towers 0 Fire points 216 Information points 2 Distribution centers (all type) 2 0 Police posts Refugees (individuals) relocated from the camp



## Refugees (HHs) with specific needs (Source: RRRC/UNHCR)



# Site Management (SM) (Source: UNHCR/DRC)

Camp coordination meeting	Bi-weekly
■ Emergency response coordination meeting	Bi-weekly
Presence of service monitoring agency	Yes
■ Feedback / complaint mechanism functioning	Yes
Safety Unit Volunteer (SUVs) functioning	Yes
<ul> <li>No. of partners reached by CCCM trainings</li> </ul>	17
No. of refugees committees	6

# No. of partners' presence by sector (15)

(Source: Sector/Sub-sector 4Ws, L	ORC)
Site Management	DRC (SMS)
Protection	DRC, TAI
<b>₩</b> GBV	BRAC, MUKTI, TAI, RI
Child Protection	CODEC, BRAC, BITA, DRC
Shelter/NFIs	DRC, BDRCS
<b>WASH</b>	ACF
Nutrition	BRAC, ACF
# Health	BRAC
Education Education	CODEC, NRC, SCI, BRAC
T MA CWC	ACF, BRAC, TAI, AFF/BBC MA
Food Security	BRAC, CODEC
Environment	IUCN
Assessment	HELVETAS/REACH, NPM/IOM, ACF, SHED/IOM

# Protection (Source: Protection Sector, DRC)

No. of child friendly spaces	3
No. of counselling centres	2
No. of mental health service centres (MHSC)	0
No. of health facility with GBV CM/PSS	0
No. of integrated community centres	1
No. of children benefitting from PSS activities	947
No. of individuals benefitting from life skills and resilience programming	293
No. of safe space for women and girls (SSWG)	1
No. of women led community centre (WLCC)	0



August 2019

Shelter/Site Infrastructure/NFI (Source: Shelter Sector, UNHCR, DRC)		Health (Source: DRC)	
No. of HHs received partial shelter kits	574	No. of health facilities	1
No. of HHs received tie-down kits	10,011	■ No. of outpatients for medical consultations *	1,200
No. of HHs received LPG assistance (Stove+Cylinder)	7,252	from the existing total health facility	,
No. of HHs received portable light	9,349	<ul><li>No. of Community Health Workers (CHWs)</li></ul>	51
No. of street lights installed	74		
No. of functional street lights	42		
Bridge (including bamboo/culvert) construction (m.) $\star$	15	Education (Source: Education Sector, DRC)	
Retaining wall construction (running m.) ★	198		
Footpath/Pathway construction (running m.) ★	1,620	<ul> <li>No. of learning facilities established</li> </ul>	50
Drainage construction (running m.) ★	3,058	% of children aged 3-5 enrolled in	12
Stair construction (running m.) ★	1,903	learning spaces	
WASH (Source: UNHCR)		% of children aged 6-14 enrolled in learning spaces	21
No. of water points	462	% of children aged 15-17 enrolled in learning spaces	0
No. of functional water points	352	No. of teachers' received foundational	100
No. of latrines	889	teaching and content	
No. of functional latrines	788	Food Security (Source: WFP)	
Nutrition (Source: Nutrition Sector)		<ul> <li>No. of HHs received general food distribution/e-vouchers</li> </ul>	6,038
No. of nutritional facilities	5		
No. of children treated with severe acute malnutrition	241		

## Site management service monitoring

Sector	Indicator	Sector standard	June, 2019 achievement	August, 2019 achievement
Site Management	Presence of camp manager/administrator	Yes/No	Yes	Yes
Protection	% of persons reached by community-led messaging on key protection risks	100%	39%	71%
Shelter	Usable area per person (sq.m)	20	13	13
WASH	No. of persons per water point	250	65	65
	No. of persons per latrine	20	34	34
Health	No. of persons per health facility	6,000	30,168	30,168
Education	% of children access to teaching & learning centre	100%	31%	31%
Food Security	% of HHs received general food distribution/e-vouchers	100%	85%	83%



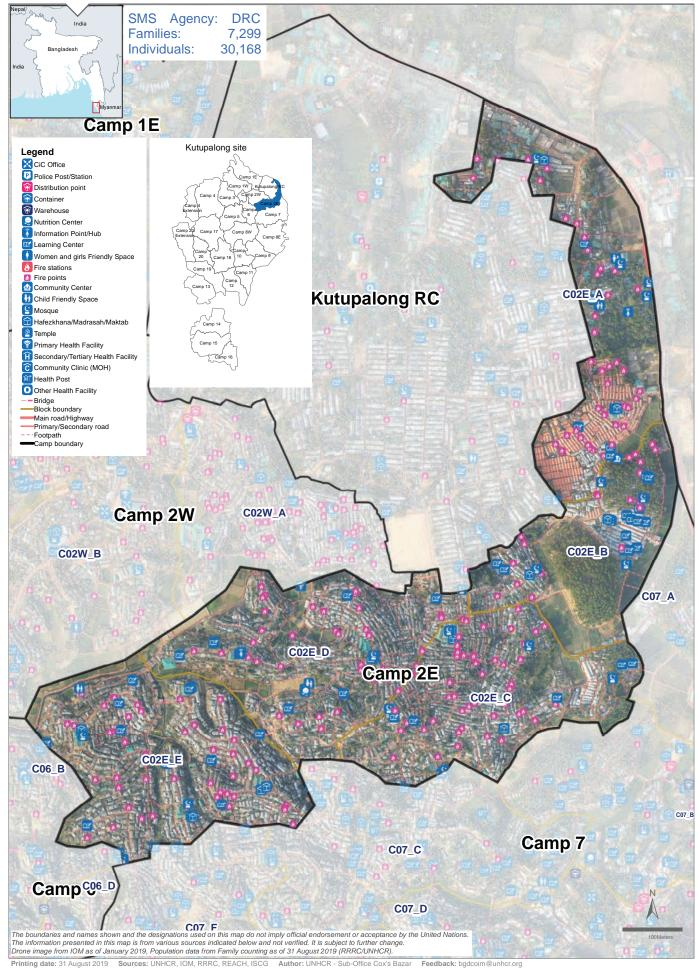
Less than 50%/minimum standard



50-80%/minimum standard

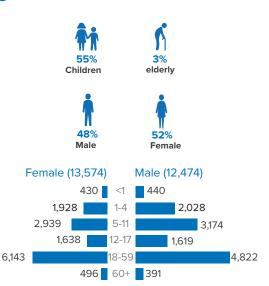




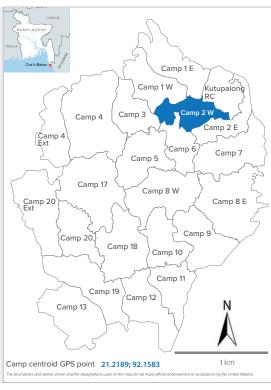


August 2019

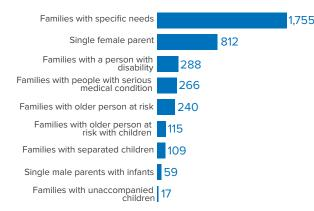
## Refugees (individuals) by age and gender breakdown (Source: RRRC/UNHCR)



Md. Khalilur Rahman Khan	
camp2w@rrrc.gov.bd	
+880 18 1935 9953	
SMS Agency	DRC
Md. Salahuddin	
md.salahuddin@drc.ngo	
+880 17 2215 2417	
Camp area <b>391,861</b>	l sq.m
Total households	5,979
Total individuals 2	6,048
Population density	10
(sq.m per person)	
Children under 17 yrs.	14,196
Elephant watch towers	0
Fire points	218
Information points	2
Distribution centers (all type	e) <b>7</b>
Police posts	0
Refugees (individuals) relocated from the camp	216



## Refugees (HHs) with specific needs (Source: RRRC/UNHCR)



# Site Management (SM) (Source: UNHCR/DRC)

Camp coordination meeting	Fortnightly
Emergency response coordination meeting	N/A
Presence of service monitoring agency	Yes
Feedback / complaint mechanism functioning	Yes
Safety Unit Volunteer (SUVs) functioning	Yes
No. of partners reached by CCCM trainings	23
No. of refugees committees	3

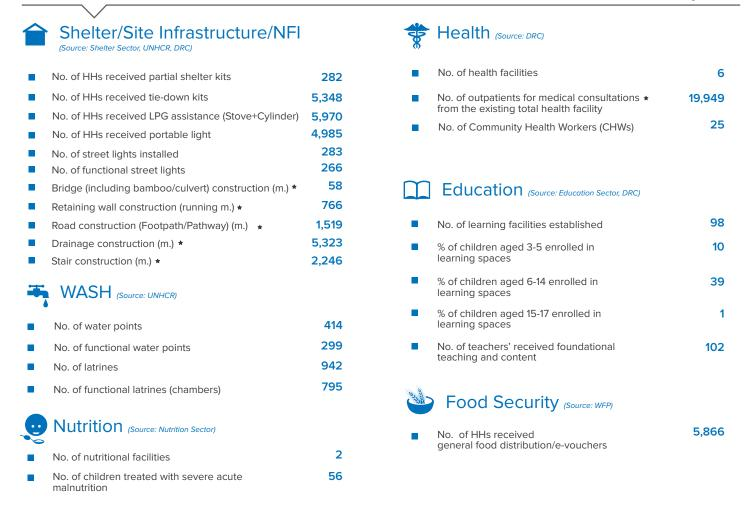
## No. of partners' presence by sector (22) Protection (Source: Protection Sector, DRC)



No. of child friendly spaces	4
No. of counselling centres	1
No. of mental health service centres (MHSC)	1
No. of health facility with GBV CM/PSS	1
No. of integrated community centres	2
No. of children benefitting from PSS activities	312
No. of individuals benefitting from life skills and	95
resilience programming	
No. of safe space for women and girls (SSWG)	1
No. of women led community centre (WLCC)	1

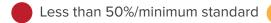


August 2019

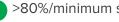


## Site management service monitoring

Secto	r	Indicator	Sector standard	June,2019 achievement	August,2019 achievement
<b>AND</b>	Site Management	Presence of camp manager/administrator	Yes/No	Yes	Yes
	Protection	% of persons reached by community-led messaging on key protection risks	100%	56%	147%
	Shelter	Usable area per person (sq.m)	20	15	15
-	WASH	No. of persons per water point	250	63	63
		No. of persons per latrine	20	28	28
	Health	No. of persons per health facility	6,000	3,721	4,341
	Education	% of children access to teaching & learning centre	100%	46%	46%
	Food Security	% of HHs received general food distribution/e-vouchers	100%	96%	98%



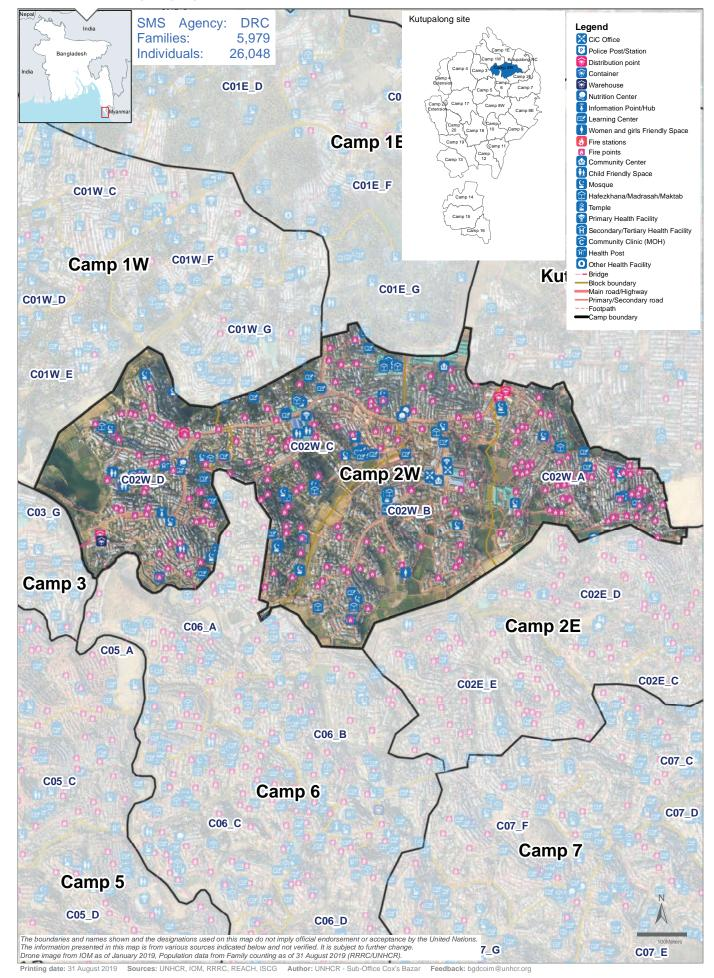




>80%/minimum standard reached

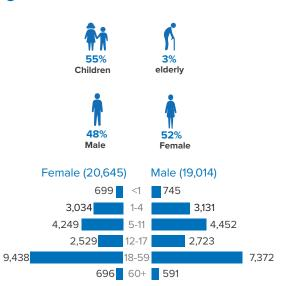
★ Beneficiaries presented are estimated and may vary among camps due to change in zone system to camp boundaries during 2018.



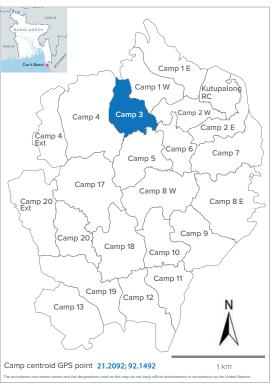


August 2019

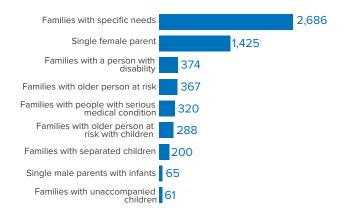
## Refugees (individuals) by age and gender breakdown (Source: RRRC/UNHCR)



#### **Camp in Charge RRRC** Mr. Md. Mahfuzar Rahman camp3@rrrc.gov.bd +880 18 4746 6816 **SMS** Agency **ACTED** Rahul Doddi rahul.doddi@acted.org +880 18 5120 1369 453,561 sq.m Camp area Total households 9,200 Total individuals 39,659 Population density 9 (sq.m per person) 21.562 Children under 17 yrs. Elephant watch towers Fire points 51 Information points 2 Distribution centers (all type) 3 Police posts 900 Refugees (individuals) relocated from the camp



## Refugees (HHs) with specific needs (Source: RRRC/UNHCR)



# Site Management (SM) (Source: UNHCR/ACTED)

Cam	p coordination meeting	weekly
■ Emei	gency response coordination meeting	Bi-weekly
Pres	ence of service monitoring agency	Yes
Feed	lback / complaint mechanism functioning	Yes
■ Safe	ty Unit Volunteer (SUVs) functioning	Yes
No.	of partners reached by CCCM trainings	5
No. o	of refugees committees	3

(Source: Sector/Sub-sector 4Ws, ACTED)				
	Site Management	HELVETAS/ACTED (SMS)		
	Protection	BNWLA, BRAC, HI, CBM/CDD		
*	GBV	BNWLA, BRAC, RI, RTMI, OXFAM, TAI		
<b>S</b> il	Child Protection	RI, BRAC, HI, BITA, SCI		
	Shelter/NFIs	BRAC, CARITAS, BDRCS, AFF/CIB		
-	WASH	OXFAM, ACF, BRAC		
<b>9</b>	Nutrition	ACF, TDH, SARPV, WC		
*	Health	RI, RTMI, HI, PHD, Friendship		
	Education	CODEC, NRC, SCI, BRAC, Plan, MUKTI, DAM, CIB, AFF, RISDA, JCF		
2	Food Security	OXFAM, CODEC, SCI, BRAC		
· 19	Environment	IUCN, CNRS		
	Assessment	HELVETAS/REACH, NPM/IOM		

# No. of partners' presence by sector (33) Protection (Source: Protection Sector, UNHCR/ACTED)

No. of child friendly spaces	24
No. of counselling centres	3
No. of mental health service centres (MHSC)	3
No. of health facility with GBV CM/PSS	6
No. of integrated community centres	1
No. of children benefitting from PSS activities	1,062
No. of individuals benefitting from life skills and resilience programming	554
No. of safe space for women and girls (SSWG)	3
No. of women led community centre (WLCC)	3



August 2019

	Shelter/Site Infrastructure/NFI (Source: Shelter Sector, UNHCR, ACTED)			Health (Source: ACTED)	
	No. of HHs received partial shelter kits	2,018		No. of health facilities	8
	No. of HHs received tie-down kits	8,529		No. of outpatients for medical consultations * from the existing total health facility	24,257
	No. of HHs received LPG assistance (Stove+Cylinder)	5,889	_	No. of Community Health Workers (CHWs)	52
	No. of HHs received portable light	8,029	_	No. of Community Health Workers (CHWS)	32
	No. of street lights installed	405			
	No. of functional street lights	147			
	Bridge (including bamboo/culvert) construction (m.) *	361		Education (Source: Education Sector, ACTED)	
	Retaining wall construction (running m.) ★	3,400			
	Footpath/Pathway construction (running m.) ★	918		No. of learning facilities established	329
	Drainage construction (running m.) ★	8,890		% of children aged 3-5 enrolled in	16
	Stair construction (running m.) ★	3,040		learning spaces	
=	WASH (Source: UNHCR)			% of children aged 6-14 enrolled in learning spaces % of children aged 15-17 enrolled in	29
	No. of water points	779		learning spaces	
	No. of functional water points	587	•	No. of teachers' received foundational teaching and content	272
	No. of latrines	2,171			
	No. of functional latrines (chambers)	1,645		Food Security (Source: WFP)	
<b>9</b>	Nutrition (Source: Nutrition Sector, ACTED)		•	No. of HHs received general food distribution/e-vouchers	8,010
	No. of nutritional facilities	4			
	No. of children treated with severe acute malnutrition	234			

## Site management service monitoring

Sector		Indicator	Sector standard	June, 2019 achievement	August, 2019 achievement
	Site Management	Presence of camp manager/administrator	Yes/No	Yes	Yes
	Protection	% of persons reached by community-led messaging on key protection risks	100%	19%	37%
	Shelter	Usable area per person (sq.m)	20	11	11
-	WASH	No. of persons per water point	250	51	51
		No. of persons per latrine	20	18	18
	Health	No. of persons per health facility	6,000	4,957	4,957
	Education	% of children access to teaching & learning centre	100%	42%	42%
	Food Security	% of HHs received general food distribution/e-vouchers	100%	89%	87%



Less than 50%/minimum standard

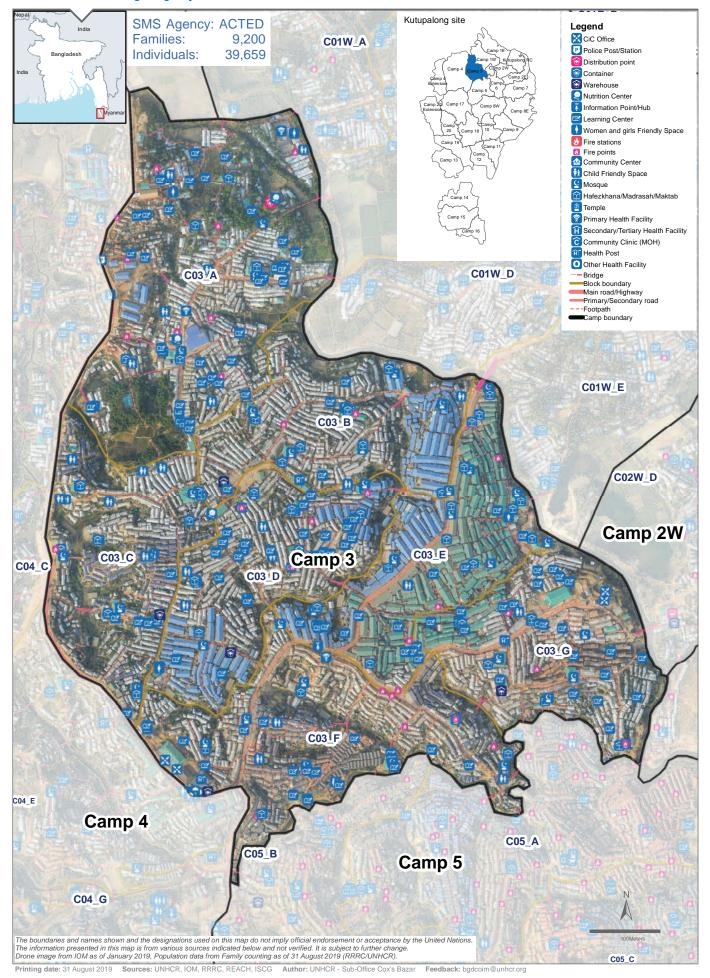


50-80%/minimum standard



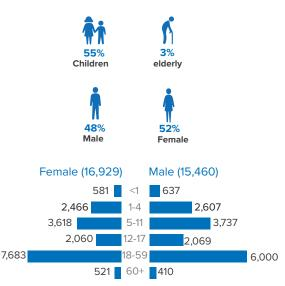




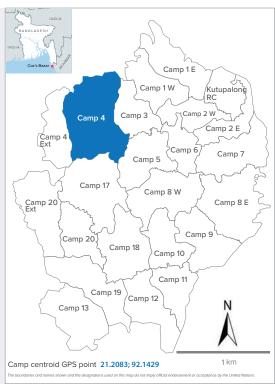


August 2019

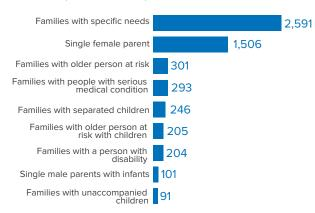
## Refugees (individuals) by age and Camp in Charge gender breakdown (Source: RRRC/UNHCR)



Camp in Charge	KKKC
Mr. Md. Mahfuzar Rahman	
camp4@rrrc.gov.bd	
+880 18 4746 6816	
SMS Agency A	CTED
Tasnimul Haque Shawon	
coxbazar.siteofficer-camp4@	acted.org
+880 18 5757 3969	
Camp area 1,155,140	0 sq.m
Total households	7,947
Total individuals	32,389
Population density	27
(sq.m per person)	
Children under 17 yrs.	17,764
Elephant watch towers	10
Fire points	7
Information points	8
Distribution centers (all typ	e) 8
Police posts	0
Refugees (individuals) relocated from the camp	92



## Refugees (HHs) with specific needs (Source: RRRC/UNHCR)



## Site Management (SM) (Source: UNHCR/ACTED)

Camp coordination meeting	Bi-weekly
Emergency response coordination meeting	Bi-weekly
Presence of service monitoring agency	Yes
Feedback / complaint mechanism functioning	Yes
Safety Unit Volunteer (SUVs) functioning	Yes
No. of partners reached by CCCM trainings	4
No. of refugees committees	3

## No. of partners' presence by sector (36) Protection (Source: Protection Sector, UNHCR/ACTED)

(Source: Sector/Sub-Sector 4WS, ACTED)					
<b>AND</b>	Site Management	HELVETAS/ACTED (SMS)			
	Protection	BNWLA, BRAC, HI, OXFAM, AAB			
*1	GBV	BNWLA, BRAC, RTMI, DCA, PULSE, OXFAM, MUKTI, TAI, IRC, AAB, GNB			
<b>S</b> **/	Child Protection	SCI, TDH, HI, CODEC, BITA,TdH, CARITAS			
	Shelter/NFIs	CARITAS, OXFAM, BDRCS, BRAC, APCD			
=	WASH	OXFAM, ACF, BRAC, WVI			
	Nutrition	SCI, TDH, ACF, SARPV, WVI, CWW			
*	Health	GK, RTMI, HI, PHD, CPI, HOPE, SCI, BDRCS, ORBIS			
	Education	CODEC, NRC, SCI, SCI/YPSA, DAM			
	CwC	BRAC, SCI, TAI			
<b>b</b>	Food Security	AAB, YPSA, BRAC, OXFAM, SCI, MUKTI, CODEC			
· P	Environment	IUCN, CNRS			
	Assessment	HELVETAS/REACH, NPM/IOM,			



No. of child friendly spaces	24
No. of counselling centres	6
No. of mental health service centres (MHSC)	1
No. of health facility with GBV CM/PSS	0
No. of integrated community centres	6
No. of children benefitting from PSS activities	8,158
No. of individuals benefitting from life skills and	2,890
resilience programming	
No. of safe space for women and girls (SSWG)	6
No. of women led community centre (WLCC)	0



August 2019

Shelter/Site Infrastructure/I	NFI	Health (Source: ACTED)	
No. of HHs received partial shelter kits	1,235	No. of health facilities	8
<ul> <li>No. of HHs received tie-down kits</li> <li>No. of HHs received LPG assistance (Stove+Cylii</li> <li>No. of HHs received portable light</li> <li>No. of street lights installed</li> </ul>	7,337 nder) 6,214 7,002 259	<ul> <li>No. of outpatients for medical consultations * from the existing total health facility</li> <li>No. of Community Health Workers (CHWs)</li> </ul>	12,285 123
<ul> <li>No. of functional street lights</li> <li>Bridge (including bamboo/culvert) construction (</li> <li>Retaining wall construction (running m.) ★</li> </ul>	130 m.) * 568 45,872	Education (Source: Education Sector, ACTED)	
■ Footpath/Pathway construction (running m.) ★	9,505	<ul> <li>No. of learning facilities established</li> </ul>	317
■ Drainage construction (running m.) ★  Stair construction (running m.) ★	35,454 10,864	% of children aged 3-5 enrolled in learning spaces	26
		% of children aged 6-14 enrolled in learning spaces	46
WASH (Source: UNHCR)		% of children aged 15-17 enrolled in learning spaces	5
No. of water points	919	<ul> <li>No. of teachers' received foundational teaching and content</li> </ul>	140
No. of functional water points	677		
No. of latrines	2,447	Food Security (Source: WFP)	
<ul><li>No. of functional latrines (chambers)</li></ul>	1,991		6.077
Nutrition (Source: Nutrition Sector)		<ul> <li>No. of HHs received general food distribution/e-vouchers</li> </ul>	6,977
<ul><li>No. of nutritional facilities</li><li>No. of children treated with severe acute malnutrition</li></ul>	4 140		

## Site management service monitoring

Sector		Indicator	Sector standard	June, 2019 achievement	August, 2019 achievement
<b>AND</b>	Site Management	Presence of camp manager/administrator	Yes/No	Yes	Yes
	Protection	% of persons reached by community-led messaging on key protection risks	100%	27%	24%
	Shelter	Usable area per person (sq.m)	20	36	36
-	WASH	No. of persons per water point	250	35	35
		No. of persons per latrine	20	13	13
***************************************	Health	No. of persons per health facility	6,000	4,047	4,049
	Education	% of children access to teaching & learning centre	100%	72%	72%
	Food Security	% of HHs received general food distribution/e-vouchers	100%	88%	88%



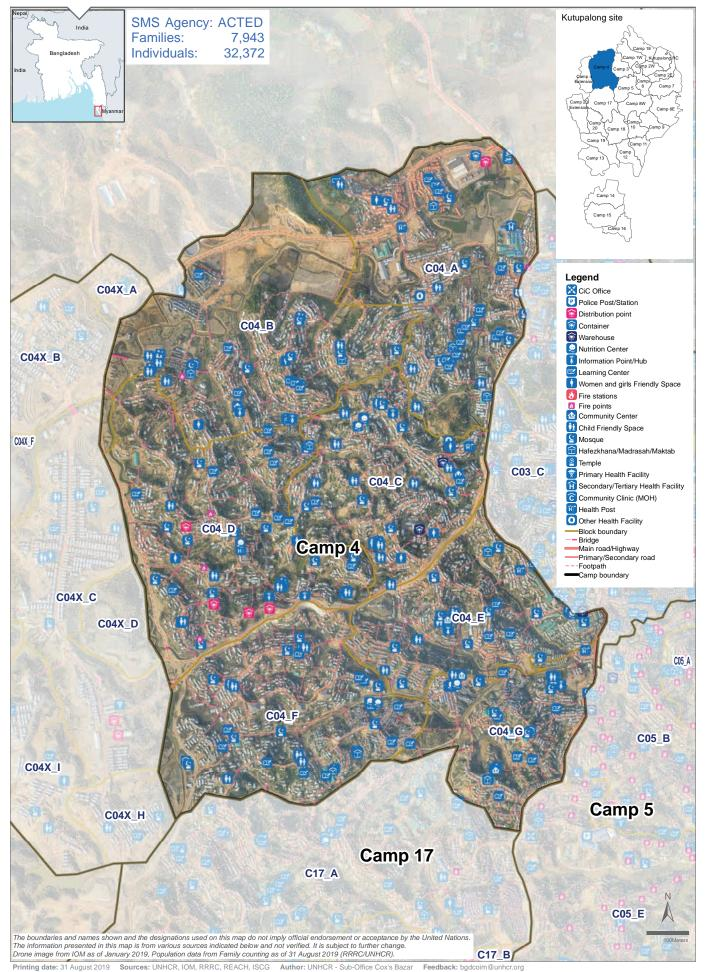
Less than 50%/minimum standard



50-80%/minimum standard



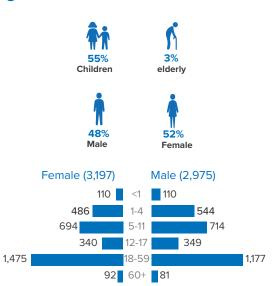




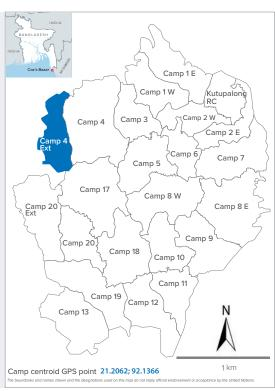
### Camp profile: Camp 4 Extension

August 2019

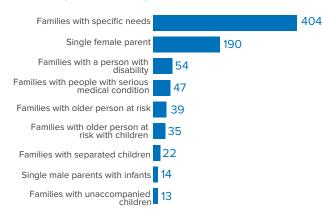
## Refugees (individuals) by age and Camp in Charge gender breakdown (Source: RRRC/UNHCR)



Camp in Charge	RRRC
Mr. Md. Mahfuzar Rahman	
camp4@rrrc.gov.bd	
+880 18 4746 6816	
SMS Agency	ACTED
Zachary Oser	
zachary.oser@acted.org	
+880 18 8917 0194	
0 407.4	76
Camp area 497,4	76 sq.m
Total households	1,492
Total individuals	6,172
Population density	80
(sq.m per person)	
Children under 17 yrs.	3,347
Elephant watch towers	8
Fire points	60
Information points	1
Distribution centers (all ty	pe) 2
Police posts	0
Refugees (individuals) relocated from the camp	0



## Refugees (HHs) with specific needs (Source: RRRC/UNHCR)



## Site Management (SM) (Source: UNHCR/ACTED)

Camp coordination meeting	Monthly
Emergency response coordination meeting	Ad-hoc
Presence of service monitoring agency	Yes
Feedback / complaint mechanism functioning	Yes
Safety Unit Volunteer (SUVs) functioning	Yes
No. of partners reached by CCCM trainings	4
No. of refugees committees	3

## No. of partners' presence by sector (15)

(Source: Sector/Sub-sector 4Ws, ACTED)				
Site Management	HELVETAS/ACTED (SMS)			
Protection	BRAC, CARITAS			
Child Protection	RI, CARITAS, BRAC			
<b>₩</b> GBV	BRAC, DCA			
Shelter/NFIs	BRAC, CARITAS, BDRCS			
<b>WASH</b>	BRAC			
Nutrition	ACF, SPARV			
# Health	GK, BRAC, RTMI			
Education	BRAC, SCI, NRC			
T MA CWC	BRAC, SCI, BITA, AFF/BBC MA			
Food Security	OXFAM, BRAC, YPSA, MUKTI, CODEC			
Environment	IUCN			
Assessment	HELVETAS/REACH, NPM/IOM			

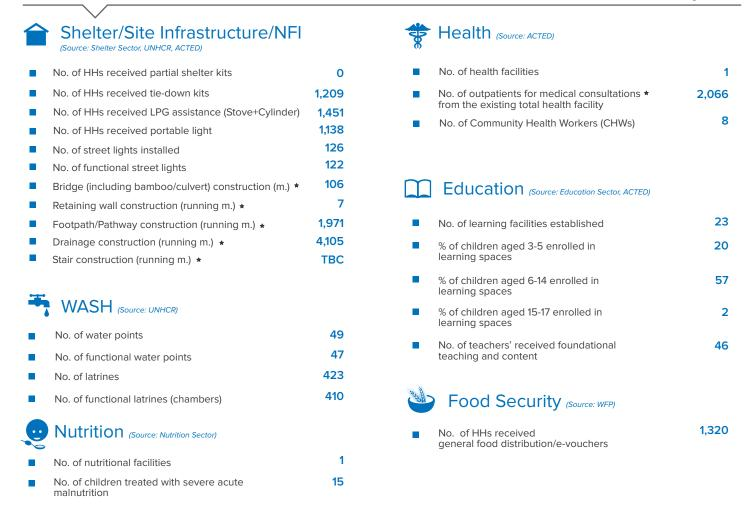
# Protection (Source: Protection Sector, UNHCR/ACTED)

No. of child friendly spaces	3
No. of counselling centres	2
No. of mental health service centres (MHSC)	1
No. of health facility with GBV CM/PSS	2
No. of integrated community centres	1
No. of children benefitting from PSS activities	78
No. of individuals benefitting from life skills and resilience programming	42
No. of safe space for women and girls (SSWG)	0
No. of women led community centre (WLCC)	1



### **Camp profile: Camp 4 Extension**

August 2019



## Site management service monitoring

Sector	Indicator		Sector standard	June, 2019 achievement	August, 2019 achievement	
Site Ma	nagement Presence of ca	amp manager/administrator	Yes/No	Yes	Yes	
Protect		eached by community-led key protection risks	100%	5%	19%	
Shelter	Usable area pe	er person (sq.m)	20	80	80	
WASH	No. of persons	per water point	250	126	126	
	No. of persons	per latrine	20	17	17	
Health	No. of persons	per health facility	6,000	3,086	6,172	
Educati	ion % of children a learning centre	ccess to teaching &	100%	73%	73%	
Food S	ecurity % of HHs recei	ved general food vouchers	100%	89%	88%	



Less than 50%/minimum standard

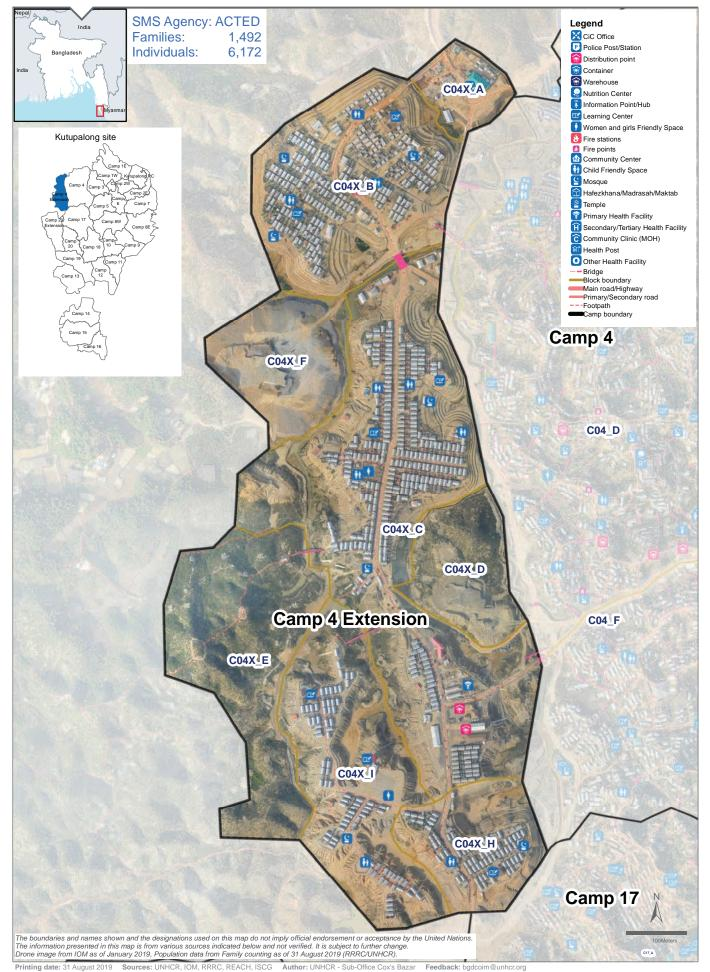


50-80%/minimum standard



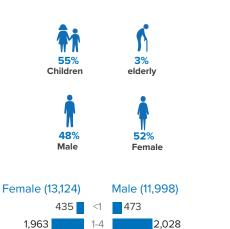






August 2019

## Refugees (individuals) by age and gender breakdown (Source: RRRC/UNHCR)



1,622

4,623

#### **Camp in Charge RRRC** Abu Saleh Md. Obaidullah obaidollah@gmail.com; camp5@rrrc.gov.bd +880 17 3129 1855/18 4746 6805 **SMS** Agency DRC Md. Shabbir Mortuja shabbir.mortuja@drc.ngo +880 17 7750 0746 Camp area 615,297 sq.m Total households 6,048 Total individuals 25,122 Population density 14 (sq.m per person) 13,669 Children under 17 yrs. Elephant watch towers 0 219 Fire points 2 Information points Distribution centers (all type) Police posts 45 Refugees (individuals) relocated from the camp



## Refugees (HHs) with specific needs (Source: RRRC/UNHCR)

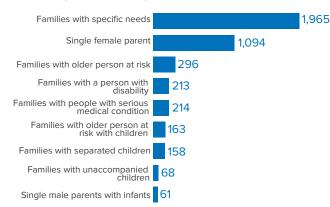
12-17

18-59

465 60+ 422

1,539

5.943



## Site Management (SM) (Source: UNHCR/DRC)

Camp coordination meeting	Monthly
Emergency response coordination meeting	Ad-hoc
Presence of service monitoring agency	Yes
Feedback / complaint mechanism functioning	Yes
Safety Unit Volunteer (SUVs) functioning	Yes
No. of partners reached by CCCM trainings	12
No. of refugees committees	30

(Source: Sector/Sub-sector 4Ws, DRC)					
Site Management	DRC				
Protection	DRC, HI, TAI, BRAC				
<b>₩</b> GBV	BRAC, TAI, RI				
Child Protection	TDH, BRAC, SCI, HI				
Shelter/NFIs	DRC, CARITAS, BDRCS				
₩ASH	NGOF, ACF				
• Nutrition	CWW, ACF				
# Health	BRAC, FH/MTI, HI, FH, UP, RTMI, TRCS				
Education	CODEC, NRC, SCI, BRAC				
T AN CWC	BRAC, TAI, SCI				
Food Security	BRAC, SCI, CNRS, CODEC				
Environment	IUCN, CNRS				
Assessment	HELVETAS/REACH, NPM/IOM				

# No. of partners' presence by sector (23) Protection (Source: Protection Sector, UNHCR/DRC)

No. of child friendly spaces	14
No. of counselling centres	5
No. of mental health service centres (MHSC)	3
No. of health facility with GBV CM/PSS	2
No. of integrated community centres	6
No. of children benefitting from PSS activities	<b>573</b>
No. of individuals benefitting from life skills and	165
resilience programming	
No. of safe space for women and girls (SSWG)	4
No. of women led community centre (WLCC)	0



August 2019

	<b>V</b>				
	Shelter/Site Infrastructure/NFI (Source: Shelter Sector, UNHCR, DRC)		<b>8</b>	Health (Source: DRC)	
	No. of HHs received partial shelter kits	833	•	No. of health facilities	10
	No. of HHs received tie-down kits	6,913		No. of outpatients for medical consultations *	8,481
	No. of HHs received LPG assistance (Stove+Cylinder)	4,961		from the existing total health facility	57
	No. of HHs received portable light	6,508		No. of Community Health Workers (CHWs)	57
	No. of street lights installed	369			
	No. of functional street lights	342			
	Bridge (including bamboo/culvert) construction (m.) *	758		Education (Source: Education Sector, DRC)	
	Retaining wall construction (running m.) ★	566			
	Footpath/Pathway construction (running m.) 🛊	4,109		No. of learning facilities established	90
	Drainage construction (running m.) ★	4,425		% of children aged 3-5 enrolled in	16
	Stair construction (running m.) ★	2,932		learning spaces	
<b>3</b>	WASH (Source: UNHCR)		•	% of children aged 6-14 enrolled in learning spaces	45
•	No. of water points	669	•	% of children aged 15-17 enrolled in learning spaces	1
	No. of functional water points	451		No. of teachers' received foundational	178
	No. of latrines	1,869		teaching and content	
•	No. of functional latrines (chambers)	1,444		Food Security (Source: WFP)	
<b>6</b>	Nutrition (Source: Nutrition Sector)		•	No. of HHs received general food distribution/e-vouchers	5,412
	No. of nutritional facilities	3			
•	No. of children treated with severe acute malnutrition	127			

## Site management service monitoring

Sector		Indicator	Sector standard	June, 2019 achievement	August, 2019 achievement
<b>A</b>	Site Management	Presence of camp manager/administrator	Yes/No	Yes	Yes
	Protection	% of persons reached by community-led messaging on key protection risks	100%	0%	183%
	Shelter	Usable area per person (sq.m)	20	24	24
-	WASH	No. of persons per water point	250	38	38
		No. of persons per latrine	20	13	13
	Health	No. of persons per health facility	6,000	1,932	2,512
	Education	% of children access to teaching & learning centre	100%	58%	58%
	Food Security	% of HHs received general food distribution/e-vouchers	100%	90%	89%



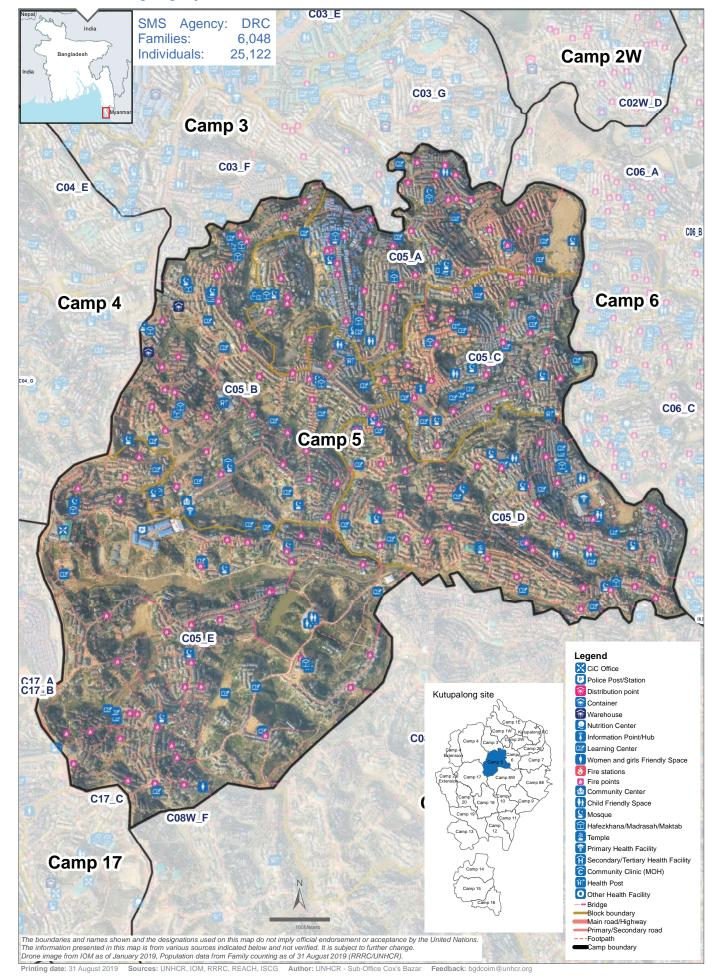
Less than 50%/minimum standard



50-80%/minimum standard

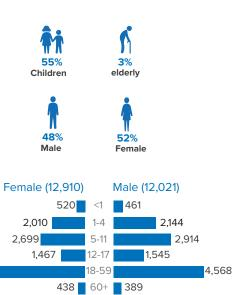




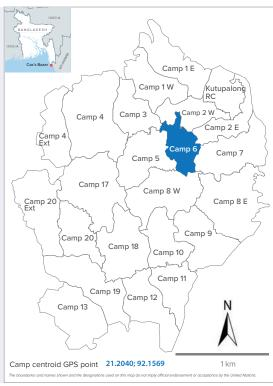


August 2019

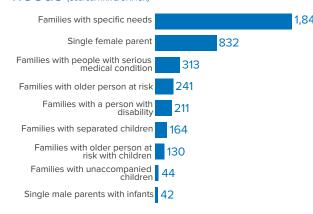
## Refugees (individuals) by age and Camp in Charge gender breakdown (Source: RRRC/UNHCR)



Camp in Charge RR	KC
Md. Khalilur Rahman Khan	
camp6@rrrc.gov.bd	
+880 18 1935 9953	
SMS Agency D	RC
SM Niaz Aman	
niaz.aman@drc.ngo	
+880 17 2268 6168	
Camp area <b>361,088</b> s	q.m
Total households 5,8	804
Total individuals 24,	931
Population density (sq.m per person)	9
	760
Children under 17 yrs. 13,	760
Elephant watch towers	0
Fire points	202
Information points	1
Distribution centers (all type)	0
Police posts	0
Refugees (individuals) relocated from the camp	29



## Refugees (HHs) with specific needs (Source: RRRC/UNHCR)



# Site Management (SM) (Source: UNHCR/DRC)

Camp coordination meeting	Monthly
■ Emergency response coordination meeting	Monthly
Presence of service monitoring agency	Yes
■ Feedback / complaint mechanism functioning	Yes
Safety Unit Volunteer (SUVs) functioning	Yes
<ul> <li>No. of partners reached by CCCM trainings</li> </ul>	11
No. of refugees committees	3

## No. of partners' presence by sector (27) Protection (Source: Protection Sector, UNHCR/DRC)

(Source	(Source: Sector/Sub-sector 4Ws, DRC)					
<b>AND</b>	Site Management	DRC (SMS)				
**	Protection	BNWLA, DRC, HI, HELVETAS/SCI/PIN, BRAC				
*1	GBV	BNWLA, BRAC, DRC, IRC				
<b>S</b>	Child Protection	CODEC, DRC, HI				
	Shelter/NFIs	DRC, BDRCS				
=	WASH	ACF, NGOF, BRAC				
<b>.</b>	Nutrition	ACF, BRAC, SHED, SARPV, WC, CWW				
*	Health	BRAC, FH/MTI, GK, HI, RTMI				
	Education	CODEC, NRC, SCI, BRAC, Plan, MUKTI, RISDA, JCF				
	CwC	BRAC, PIN/PULSE				
<b>3</b>	Food Security	CODEC, BRAC				
· 19	Environment	IUCN, CNRS				
	Assessment	HELVETAS/REACH, NPM/IOM				

No. of child friendly spaces	3
No. of counselling centres	0
No. of mental health service centres (MHSC)	1
No. of health facility with GBV CM/PSS	0
No. of integrated community centres	0
No. of children benefitting from PSS activities	1,037
No. of individuals benefitting from life skills and	657
resilience programming	
No. of safe space for women and girls (SSWG)	1
No. of women led community centre (WLCC)	0



August 2019

	Shelter/Site Infrastructure/NFI (Source: Shelter Sector, UNHCR, DRC)		<b>**</b>	Health (Source: DRC)	
	No. of HHs received partial shelter kits	450		No. of health facilities	5
	No. of HHs received tie-down kits	5,325	•	No. of outpatients for medical consultations * from the existing total health facility	13,481
	No. of HHs received LPG assistance (Stove+Cylinder)	5,794		No. of Community Health Workers (CHWs)	37
	No. of HHs received portable light	5,003	_	The second and the second control	
	No. of street lights installed	183			
	No. of functional street lights	182			
	Bridge (including bamboo/culvert) construction (m.) $\star$	112	$\square$	Education (Source: Education Sector, DRC)	
	Retaining wall construction (running m.) ★	419			
	Footpath/Pathway construction (running m.) ★	1,245	•	No. of learning facilities established	263
	Drainage construction (running m.) ★	6,036		% of children aged 3-5 enrolled in	21
	Stair construction (running m.) *	2,917		learning spaces	
7	WASH (Source: REACH-9)		•	% of children aged 6-14 enrolled in learning spaces	33
	No. of water points	478	•	% of children aged 15-17 enrolled in learning spaces	1
	No. of functional water points	359	•	No. of teachers' received foundational	227
	No. of latrines	925		teaching and content	
•	No. of functional latrines (chambers)	727		Food Security (Source: WFP)	
<b>9</b>	Nutrition (Source: Nutrition Sector)			No. of HHs received	5,345
	No. of nutritional facilities	3		general food distribution/e-vouchers	
	No. of children treated with severe acute malnutrition	252			

## Site management service monitoring

Sector	Indicator		Sector standard	June, 2019 achievement	August, 2019 achievement	
Site Man	agement Presence of carr	np manager/administrator	Yes/No	Yes	Yes	
Protectio		ached by community-led bey protection risks	100%	19%	2%	
Shelter	Usable area per	person (sq.m)	20	14	14	
WASH	No. of persons p	per water point	250	52	52	
	No. of persons p	oer latrine	20	27	27	
Health	No. of persons p	er health facility	6,000	8,310	4,986	
Educatio	n % of children acc learning centre	cess to teaching &	100%	52%	52%	
Food Sec	curity % of HHs receive distribution/e-vo	•	100%	94%	92%	



Less than 50%/minimum standard



50-80%/minimum standard



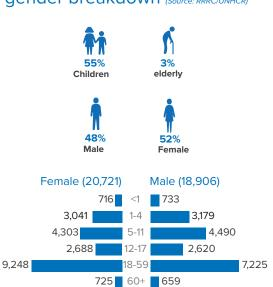
C08W\_A



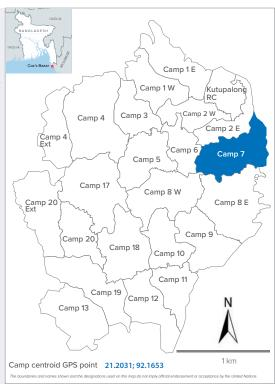
SMS Agency: DRC Legend C02W\_C 5,804 Families: X CiC Office Police Post/Station 24,931 Individuals: Distribution point Container Warehouse Nutrition Center Information Point/Hub Learning Center Women and girls Friendly Space Camp 2W හ Fire stations Fire points Community Center
Child Friendly Space Mosque Hafezkhana/Madrasah/Maktab Camp 3 Temple Primary Health Facility Recondary/Tertiary Health Facility Community Clinic (MOH) Health Post Other Health Facility Bridge
Block boundary
Main road/Highway
Primary/Secondary road
Footpath
Camp boundary C06\_A Camp ≥E C02E C06 B C07\_F C05\_C Camp 6 C06\_C Kutupalong site Camp 7 C06 D D W80 Camp 8W C08E\_B Camp 8E

August 2019

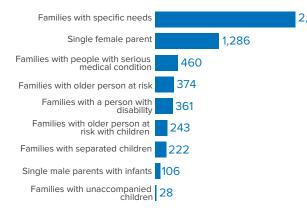
## Refugees (individuals) by age and gender breakdown (Source: RRRC/UNHCR)



Camp in Charge	RRRC	_
Sheikh Hafizul Islam		
camp7@rrrc.gov.bd		IN
+880 18 4746 6811		
SMS Agency	BRAC	
Elizabeth Apiyo Akello		
elizabeth.akello@brac.ne	t	
+880 18 4453 0315		
Camp area <b>714,0</b>	85 sq.m	
Total households	9,409	
Total individuals	39,627	
Population density (sq.m per person)	12	
Children under 17 yrs.	21,770	
Elephant watch towers	2	
Fire points	267	
Information points	1	
Distribution centers (all t	ype) <b>7</b>	
Police posts	0	
Refugees (individuals) relocated from the camp	89	7



## Refugees (HHs) with specific needs (Source: RRRC/UNHCR)



# Site Management (SM) (Source: UNHCR/BRAC)

Camp coordination meeting	Bi-weekly
Emergency response coordination meeting	Monthly
Presence of service monitoring agency	Yes
Feedback / complaint mechanism functioning	Yes
Safety Unit Volunteer (SUVs) functioning	Yes
No. of partners reached by CCCM trainings	8
No. of refugees committees	4

## No. of partners' presence by sector (25) Protection (Source: Protection Sector, UNHCR/BRAC)

Assessment

(Source: Sector/Sub-sector 4Ws, BRAC)				
	Site Management	BRAC		
	Protection	BNWLA, DRC, HELVETAS/SCI/PIN		
*1	GBV	BNWLA, PULSE, MUKTI, BRAC, RTMI		
4	Child Protection	CODEC, TdH, DRC		
	Shelter/NFIs	BRAC, BDRCS		
=	WASH	ACF, NGOF, PA, BRAC, WVI, TdH, AFF/RPN		
	Nutrition	ACF, BRAC, SHED, WVI		
***	Health	BRAC, Friendship		
	Education	CODEC, NRC, SCI, ACF, BRAC, Friendship, Plan, DAM, MUKTI		
	CwC	BRAC, PIN/PULSE		
<b>b</b>	Food Security	BRAC, MUKTI, CODEC		
	Environment	IUCN, CNRS		

No. of child friendly spaces	13
No. of counselling centres	1
No. of mental health service centres (MHSC)	1
No. of health facility with GBV CM/PSS	0
No. of integrated community centres	0
No. of children benefitting from PSS activities	1,495
No. of individuals benefitting from life skills and	381
resilience programming	
No. of safe space for women and girls (SSWG)	2
No. of women led community centre (WLCC)	2

Camp Profile focused on the effective & efficient rolling out coordination and good governance at camp level, continuity and measuring of services & its minimum standard as being agreed by the respective sectors.

The data used in the camp profile have been extracted from secondary and tertiary sources such as ISCG/Sector/WGs,

HELVETAS/REACH, NPM/IOM



August 2019



## Site management service monitoring

Secto	or	Indicator	Sector standard	June, 2019 achievement	August, 2019 achievement
<b>AND</b>	Site Management	Presence of camp manager/administrator	Yes/No	Yes	Yes
	Protection	% of persons reached by community-led messaging on key protection risks	100%	2%	0%
	Shelter	Usable area per person (sq.m)	20	18	18
-	WASH	No. of persons per water point	250	48	48
		No. of persons per latrine	20	26	26
	Health	No. of persons per health facility	6,000	2,831	6,605
	Education	% of children access to teaching & learning centre	100%	75%	75%
	Food Security	% of HHs received general food distribution/e-vouchers	100%	100%	99%



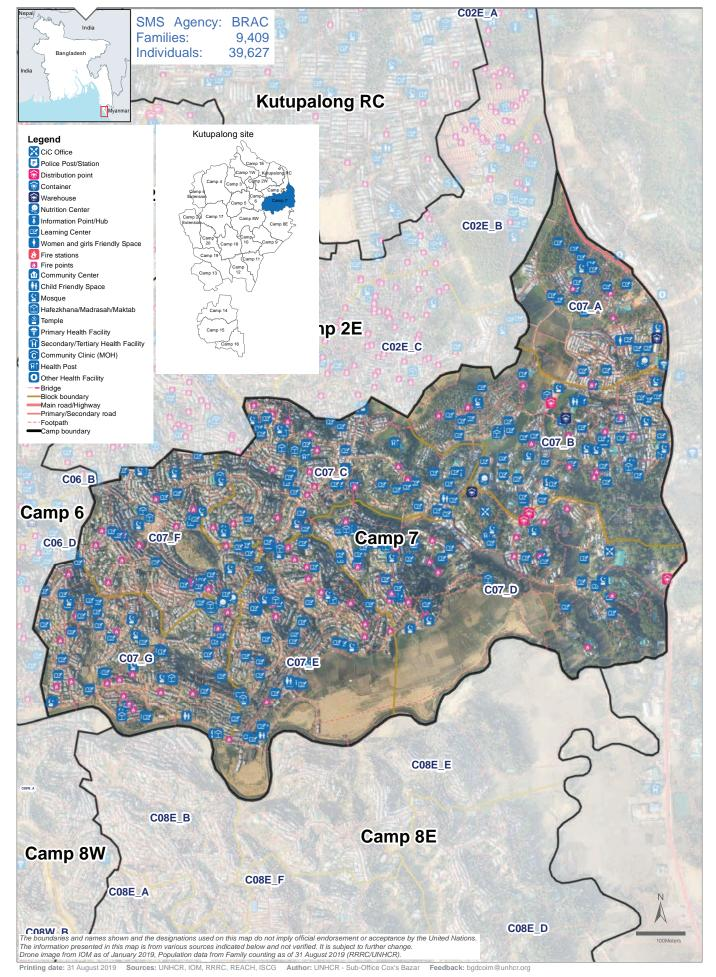
Less than 50%/minimum standard



50-80%/minimum standard



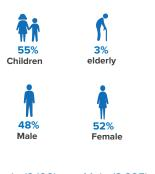




P-30

August 2019

## Refugees (individuals) by age and gender breakdown (Source: RRRC/UNHCR)

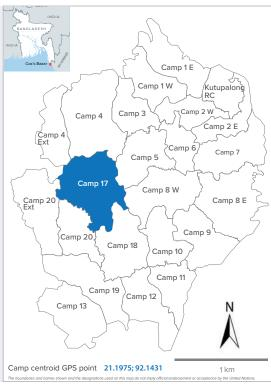


	Female (9	199)	Male (8	3,335)	
	28	32 <1	310		
	1,481	1-4		1,469	
	1,938	5-11		2,0	34
	1,065	12-17	1	1,068	
4,183		18-59	9		3,206
	25	60+	248		

#### Abu Saleh Md. Obaidullah camp17@rrr..gov.bd +880 17 3129 1855/18 4746 6805 **SMS** Agency **ACTED Ewa Gheeraert** ewa.gheeraert@acted.org +880 18 8917 0267 Camp area 954,134 sq.m Total households Total individuals 17,534 Population density 34 (sq.m per person) Children under 17 yrs. 9,564 Elephant watch towers 0 Fire points 68 Information points 2 Distribution centers (all type) 0 Police posts 88 Refugees (individuals) relocated from the camp

**Camp in Charge** 

**RRRC** 



## Refugees (HHs) with specific needs (Source: RRRC/UNHCR)

Families with specific needs		1,262
Single female parent		709
Families with older person at risk	152	
Families with a person with disability	142	
Families with people with serious medical condition	125	
Families with separated children	107	
Families with older person at risk with children	82	
Single male parents with infants	41	
Families with unaccompanied children	23	

# Site Management (SM) (Source: UNHCR/ACTED)

Camp coordination meeting	Monthly
Emergency response coordination meeting	Ad-hoc
Presence of service monitoring agency	Yes
Feedback / complaint mechanism functioning	Yes
Safety Unit Volunteer (SUVs) functioning	Yes
No. of partners reached by CCCM trainings	2
No. of refugees committees	3

## No. of partners' presence by sector (32) Protection (Source: Protection Sector, UNHCR/ACTED)

Assessment

(Source.	Sector/Sub-sector 4Ws, A	ICTED)
	Site Management	HELVETAS/ACTED
	Protection	BRAC, YPSA, HI
73.11	GBV	BRAC, RI, DCA, PULSE, MUKTI, RTMI, BNWLA, PIN
<b>1</b>	Child Protection	RI, HI, TdH, SCI, BRAC, BITA, Plan, DSK, AMURT/SKUS
	Shelter/NFIs	BRAC, CARITAS, SCI, BDRCS
-	WASH	NGOF, BDRCS, SCI
<b>.</b>	Nutrition	SCI, CWW
*	Health	BRAC, HI, SCI, HMBD, RTMI, RI
	Education	BRAC, NRC, SCI, SCI/YPSA, Friendship, DAM, MUKTI, JCF, COTE, AMURT/SKUS, DCA
1 M	CwC	BRAC, SCI, TAI
3	Food Security	CODEC, SCI, BRAC
· 2	Environment	IUCN

No. of child friendly spaces	11
No. of counselling centres	0
No. of mental health service centres (MHSC)	1
No. of health facility with GBV CM/PSS	0
No. of integrated community centres	1
No. of children benefitting from PSS activities	12,101
No. of individuals benefitting from life skills and	1,008
resilience programming	
No. of safe space for women and girls (SSWG)	9
No. of women led community centre (WLCC)	0

Camp Profile focused on the effective & efficient rolling out coordination and good governance at camp level, continuity and measuring of services & its minimum standard as being agreed by the respective sectors.

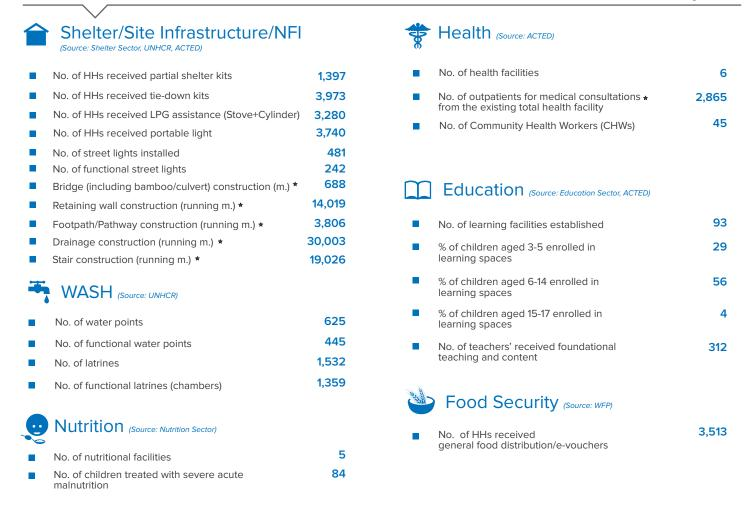
The data used in the camp profile have been extracted from secondary and tertiary sources such as ISCG/Sector/WGs,

UN Agencies, SMS Agencies and regular or periodic assessment and subject to change

HELVETAS/REACH, NPM/IOM



August 2019



## Site management service monitoring

Secto	or	Indicator	Sector standard	June, 2019 achievement	August, 2019 achievement
	Site Management	Presence of camp manager/administrator	Yes/No	Yes	Yes
	Protection	% of persons reached by community-led messaging on key protection risks	100%	5%	5%
	Shelter	Usable area per person (sq.m)	20	56	56
-	WASH	No. of persons per water point	250	28	28
		No. of persons per latrine	20	11	11
	Health	No. of persons per health facility	6,000	2,896	2,922
	Education	% of children access to teaching & learning centre	100%	84%	84%
	Food Security	% of HHs received general food distribution/e-vouchers	100%	99%	84%



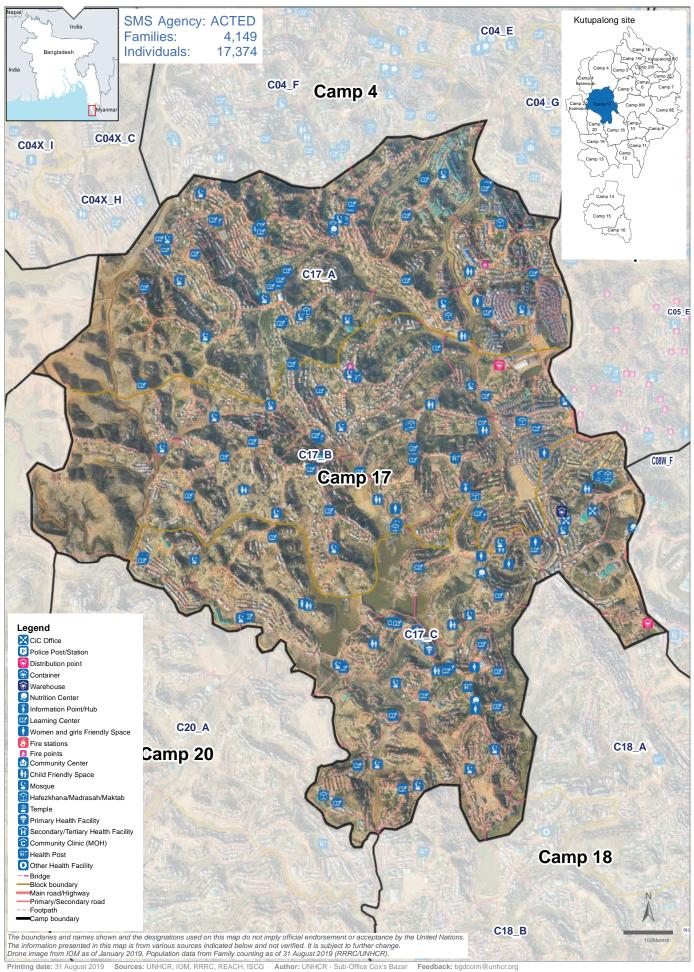
Less than 50%/minimum standard



50-80%/minimum standard



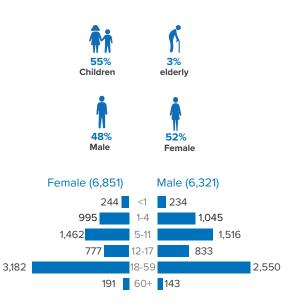




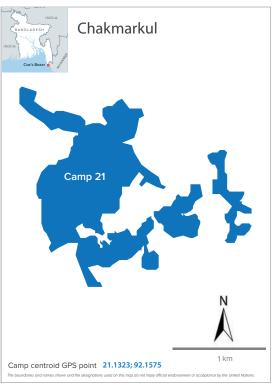


August 2019

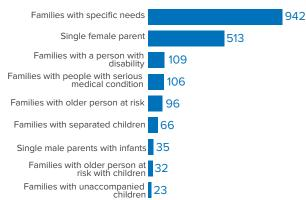
## Refugees (individuals) by age and qender breakdown (Source: RRRC/UNHCR)



Camp in Charge	RRRC
Mr. Md. Mahbubur Rahman	Bhuiya
camp21@rrrc.gov.bd	
+880 18 4746 6825	
SMS Agency	ADRA
Anwar Hossain	
anwar@adrabd.org	
+880 17 1246 9105	
Camp area <b>404,12</b>	22 sq.m
Total households	3,243
Total individuals	13,172
Population density	20
(sq.m per person)	
Children under 17 yrs.	7,106
Elephant watch towers	2
Fire points	44
Information points	2
Distribution centers (all ty	pe) 2
Police posts	0
Refugees (individuals)	268
relocated from the camp	



## Refugees (HHs) with specific needs (Source: RRRC/UNHCR)



## Site Management (SM) (Source: UNHCR/ADRA)

Camp coordination meeting	Bi-weekly
Emergency response coordination meeting	Bi-weekly
Presence of service monitoring agency	Yes
Feedback / complaint mechanism functioning	Yes
Safety Unit Volunteer (SUVs) functioning	Yes
No. of partners reached by CCCM trainings	1
No. of refugees committees	0

## No. of partners' presence by sector (25) Protection (Source: Protection Sector, UNHCR/ADRA)



No. of	child friendly spaces	9
No. of	counselling centres	4
No. of	mental health service centres (MHSC)	3
No. of	health facility with GBV CM/PSS	1
No. of	integrated community centres	1
No. of	children benefitting from PSS activities	613
No. of	individuals benefitting from life skills and	1,931
resilier	nce programming	
■ No. of	safe space for women and girls (SSWG)	4
No. of	women led community centre (WLCC)	1



## Camp profile: Camp 21

August 2019

	Shelter/Site Infrastructure/NFI (Source: Shelter Sector, UNHCR)			Health (Source: Health Sector, UNHCR, ADRA)	
	No. of HHs received partial shelter kits	1,683		No. of health facilities	5
	No. of HHs received tie-down kits	3,181		No. of outpatients for medical consultations * from the existing total health facility	6,115
	No. of HHs received LPG assistance (Stove+Cylinder)	2,981		No. of Community Health Workers (CHWs)	30
	No. of HHs received portable light	2,995	-	No. of Community Flediti Workers (CTIWS)	
	No. of street lights installed	289			
	No. of functional street lights	197			
	Bridge (including bamboo/culvert) construction (m.) $\star$	1,140	$\square$	Education (Source: Education Sector, ADRA)	
	Retaining wall construction (running m.) $_{\star}$	6,006	_		
	Footpath/Pathway construction (running m.) $_{\bigstar}$	9,297	•	No. of learning facilities established	131
	Drainage construction (running m.) *	4,973	•	% of children aged 3-5 enrolled in	33
	Stair construction (running m.) ★	4,268		learning spaces	
=	WASH (Source: UNHCR)		•	% of children aged 6-14 enrolled in learning spaces	50
	No. of water points	251	•	% of children aged 15-17 enrolled in learning spaces	6
	No. of functional water points	170		No. of teachers' received foundational	327
	No. of latrines	680		teaching and content	
	No. of functional latrines (chambers)	606		Food Security (Source: WFP)	
<b>.</b>	Nutrition (Source: Nutrition Sector, ADRA)			No. of HHs received general food distribution/e-vouchers	3,807
	No. of nutritional facilities	3		g	
•	No. of children treated with severe acute malnutrition	59			

# Site management service monitoring

Secto	r	Indicator	Sector standard	June, 2019 achievement	August, 2019 achievement
	Site Management	Presence of camp manager/administrator	Yes/No	Yes	Yes
	Protection	% of persons reached by community-led messaging on key protection risks	100%	18%	47%
	Shelter	Usable area per person (sq.m)	20	33	33
-	WASH	No. of persons per water point	250	52	52
		No. of persons per latrine	20	19	19
***************************************	Health	No. of persons per health facility	6,000	2,634	2,634
	Education	% of children access to teaching & learning centre	100%	82%	82%
	Food Security	% of HHs received general food distribution/e-vouchers	100%	110%	117%



Less than 50%/minimum standard



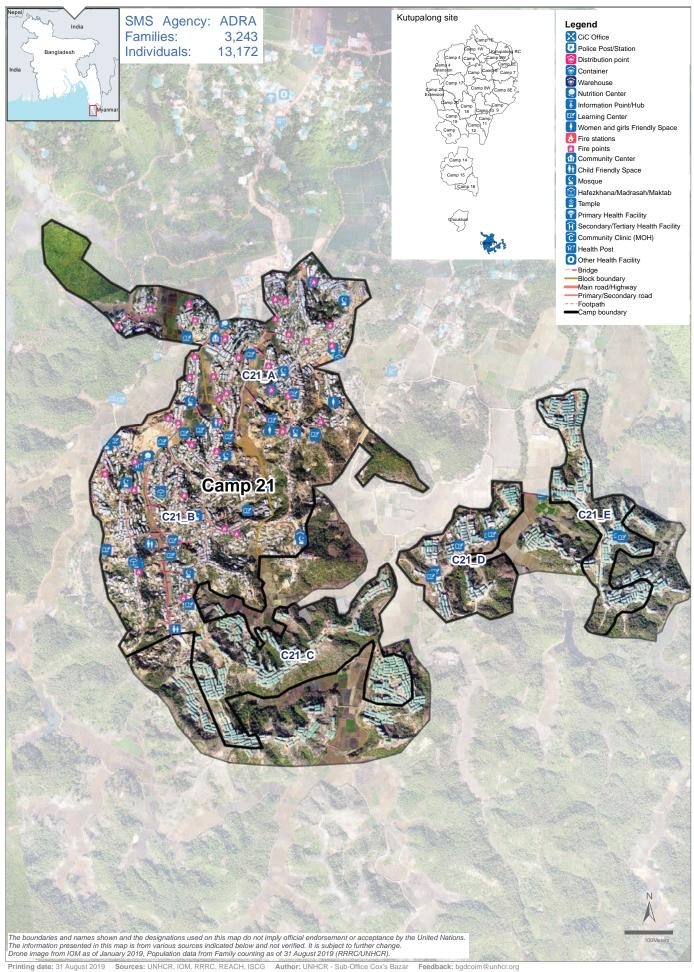
50-80%/minimum standard





# ROHINGYA REFUGEE RESPONSE - BANGLADESH Reference map - Camp 21

as of 31 August 2019



### Camp profile: Camp 26 (NYP EXT)

August 2019

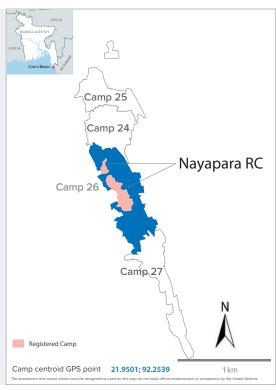
# Refugees (individuals) by age and gender breakdown (Source: RRRC/UNHCR)



5,204

6,756

### **Camp in Charge RRRC** Mr. Md. Khaled Hossain camp26@rrrc.gov.bd +880 18 4746 6804 **SMS** Agency **ADRA Anwar Hossain** anwar@adrabd.org +880 17 1246 9105 1,720,942 sq.m Camp area Total households 9,392 Total individuals 41,007 Population density 39 (sq.m per person) Children under 17 yrs. 23.261 Elephant watch towers 11 63 Fire points Information points 12 Distribution centers (all type) 0 Police posts Refugees (individuals) 34 relocated from the camp



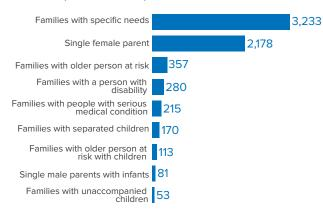
# Refugees (HHs) with specific needs (Source: RRRC/UNHCR)

18-59

3,131

2,971

9,800



# Site Management (SM) (Source: UNHCR/ADRA)

Camp coordination meeting	Bi-weekly
■ Emergency response coordination meeting	Bi-weekly
Presence of service monitoring agency	Yes
■ Feedback / complaint mechanism functioning	Yes
Safety Unit Volunteer (SUVs) functioning	Yes
No. of partners reached by CCCM trainings	6
No. of refugees committees	9

# No. of partners' presence by sector (25) Protection (Source: Protection Sector, UNHCR/ADRA)

(Source: Sector/Sub-sector 4Ws, ADRA)					
	Site Management	ADRA (SMS)			
	Protection	BNWLA, BRAC, HI, TAI, OXFAM			
*1	GBV	BNWLA, RI, TAI, MUKTI, BRAC, OXFAM, IRC			
<b>S</b>	Child Protection	RI, SCI, HI			
	Shelter/NFIs	ADRA, BDRCS			
=	WASH	NGOF, OXFAM, SI, Nabolok			
	Nutrition	ACF			
*	Health	BRAC, HI, TdH, BDRCS			
	Education	CODEC, NRC, SCI, BRAC, YPSA, DAM, RISDA, HI			
T 1/1	CwC	BRAC, SCI, TAI, AFF/BBC MA			
<b>b</b>	Food Security	ACF, MUKTI, BRAC, CODEC			
-	Environment	IUCN			
	Assessment	HELVETAS/REACH, NPM/IOM			

<ul><li>No. of child friendly spaces</li></ul>	4
No. of counselling centres	4
<ul><li>No. of mental health service centres (MHSC)</li></ul>	1
No. of health facility with GBV CM/PSS	0
No. of integrated community centres	1
No. of children benefitting from PSS activities	4,742
No. of individuals benefitting from life skills and	1,038
resilience programming	
<ul><li>No. of safe space for women and girls (SSWG)</li></ul>	0
<ul><li>No. of women led community centre (WLCC)</li></ul>	1

Camp Profile focused on the effective & efficient rolling out coordination and good governance at camp level, continuity and measuring of services & its minimum standard as being agreed by the respective sectors.

The data used in the camp profile have been extracted from secondary and tertiary sources such as ISCG/Sector/WGs,



## Camp profile: Camp 26 (NYP EXT)

August 2019



# Site management service monitoring

Sector		Indicator	Sector standard	June, 2019 achievement	August, 2019 achievement	
Site N	Management	Presence of camp manager/administrator	Yes/No	Yes	Yes	
Prote		% of persons reached by community-led messaging on key protection risks	100%	13%	40%	
Shelte	er	Usable area per person (sq.m)	20	42	42	
WASH	4	No. of persons per water point	250	102	102	
		No. of persons per latrine	20	24	24	
Healt	h	No. of persons per health facility	6,000	20,504	20,504	
Educa		% of children access to teaching & learning centre	100%	62%	62%	
Food	•	% of HHs received general food distribution/e-vouchers	100%	96%	100%	



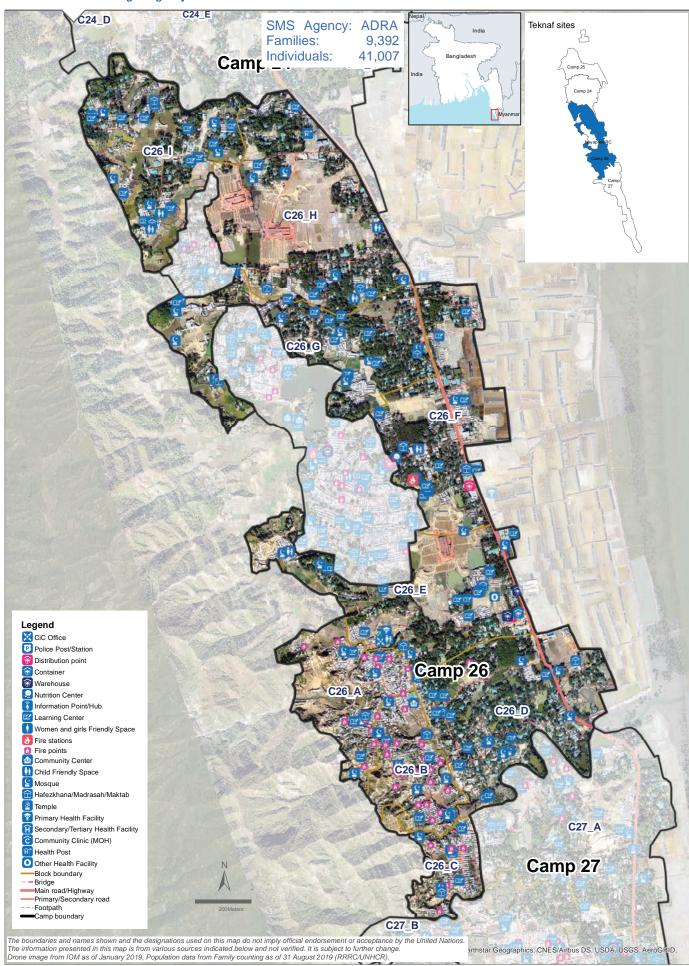
Less than 50%/minimum standard



50-80%/minimum standard





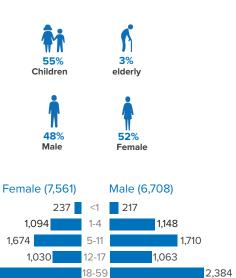


**UNHCR** 

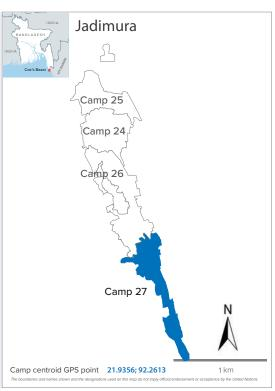
Camp profile: Camp 27

August 2019

### Refugees (individuals) by age and gender breakdown (Source: RRRC/UNHCR)



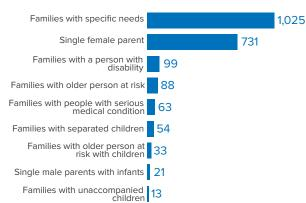
### **Camp in Charge RRRC** Mr. Md. Khaled Hossain camp27@rrrc.gov.bd +880 18 4746 6804 **SMS** Agency **ADRA** Khondoker Imtiaz Hossain khondoker@adrabd.org +880 18 8211 3007 Camp area 1,334,319 sq.m Total households Total individuals 14,269 Population density 66 (sq.m per person) 8.173 Children under 17 yrs. Elephant watch towers 42 Fire points 2 Information points 4 Distribution centers (all type) 0 Police posts 33 Refugees (individuals) relocated from the camp



# Refugees (HHs) with specific needs (Source: RRRC/UNHCR)

219 60+ 186

3,307



# Site Management (SM) (Source: UNHCR/ADRA)

Camp coordination meeting	Bi-weekly
Emergency response coordination meeting	Bi-weekly
Presence of service monitoring agency	Yes
Feedback / complaint mechanism functioning	Yes
Safety Unit Volunteer (SUVs) functioning	Yes
No. of partners reached by CCCM trainings	1
No. of refugees committees	0

# No. of partners' presence by sector (23) Protection (Source: Protection Sector, UNHCR/ADRA)

Assessment



No. of child friendly spaces	2
No. of counselling centres	4
No. of mental health service centres (MHSC)	2
No. of health facility with GBV CM/PSS	3
No. of integrated community centres	0
No. of children benefitting from PSS activities	2,976
No. of individuals benefitting from life skills and	711
resilience programming	
No. of safe space for women and girls (SSWG)	0
No. of women led community centre (WLCC)	0

Camp Profile focused on the effective & efficient rolling out coordination and good governance at camp level, continuity and measuring of services & its minimum standard as being agreed by the respective sectors.

The data used in the camp profile have been extracted from secondary and tertiary sources such as ISCG/Sector/WGs,

HELVETAS/REACH, NPM/IOM, ADRA



Camp profile: Camp 27

August 2019

	Shelter/Site Infrastructure/NFI (Source: Shelter Sector, UNHCR)			Health (Source: Health Sector, UNHCR, ADRA)	
	No. of HHs received partial shelter kits	1,345	•	No. of health facilities	3
	No. of HHs received tie-down kits	2,008	•	No. of outpatients for medical consultations * from the existing total health facility	TBC
	No. of HHs received LPG assistance (Stove+Cylinder)	3,099	_		28
	No. of HHs received portable light	1,890	•	No. of Community Health Workers (CHWs)	20
	No. of street lights installed	373			
	No. of functional street lights	174			
	Bridge (including bamboo/culvert) construction (m.) $\star$	368	$\square$	Education (Source: Education Sector, ADRA)	
	Retaining wall construction (running m.) ★	1,085			
	Footpath/Pathway construction (running m.) ★	13,936		No. of learning facilities established	178
	Drainage construction (running m.) ★	5,636		% of children aged 3-5 enrolled in	41
	Stair construction (running m.) ★	582		learning spaces	
=	WASH (Source: UNHCR)			% of children aged 6-14 enrolled in learning spaces	38
	No. of water points	256	•	% of children aged 15-17 enrolled in learning spaces	4
	No. of functional water points	194		No. of teachers' received foundational	175
	No. of latrines	1,386		teaching and content	
•	No. of functional latrines (chambers)	1,106		Food Security (Source:WFP)	
<b>6</b>	Nutrition (Source: Nutrition Sector, ADRA)			No. of HHs received general food distribution/e-vouchers	2,998
	No. of nutritional facilities	1			
•	No. of children treated with severe acute malnutrition	37			

# Site management service monitoring

Secto	or	Indicator	Sector standard	June, 2019 achievement	August, 2019 achievement
	Site Management	Presence of camp manager/administrator	Yes/No	Yes	Yes
	Protection	% of persons reached by community-led messaging on key protection risks	100%	1%	129%
	Shelter	Usable area per person (sq.m)	20	94	94
-	WASH	No. of persons per water point	250	56	56
		No. of persons per latrine	20	10	10
	Health	No. of persons per health facility	6,000	4,756	4,756
	Education	% of children access to teaching & learning centre	100%	79%	79%
	Food Security	% of HHs received general food distribution/e-vouchers	100%	101%	95%



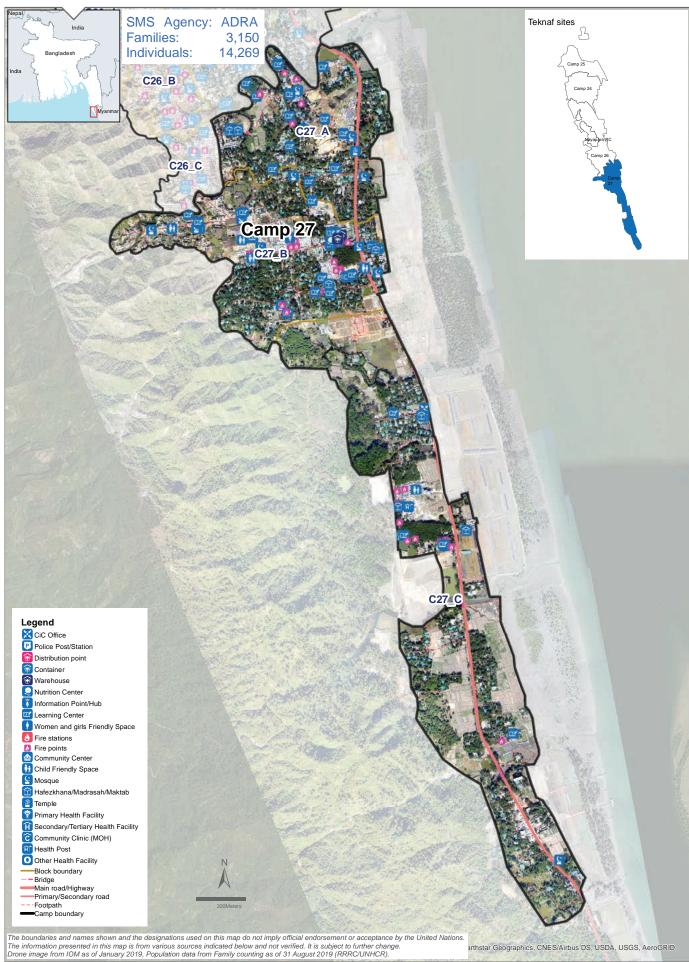
Less than 50%/minimum standard



50-80%/minimum standard





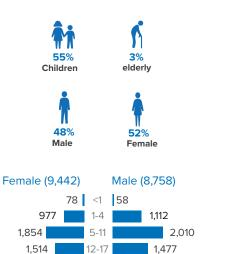


Printing date: 31 August 2019 Sources: UNHCR, IOM, RRRC, REACH, ISCG Author: UNHCR - Sub-Office Cox's Bazar Feedback: bgdcoim@unhcr.org

### Camp profile: Kutupalong RC

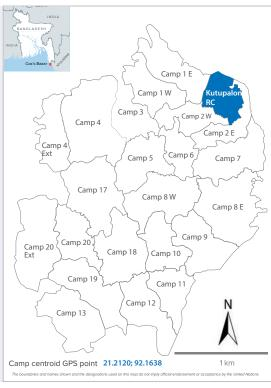
August 2019

# Refugees (individuals) by age and Camp in Charge gender breakdown (Source: RRRC/UNHCR)



3,845

Camp in Charge R	RRC	L.
Md. Khalilur Rahman Khan		
ktp@rrrc.gov.bd		INI
+880 18 1935 9953		
SMS Agency B	RAC	
Roberts Sila Muthini		
rs.muthini@brac.net		
+880 17 0127 0739		
Camp area <b>387,319</b>	sa.m	
	3.549	
Total Households	,,,,,,,	
Total individuals 18	3,200	
Population density	18	
(sq.m per person)		
Children under 17 yrs.	9,209	
Elephant watch towers	0	
Fire points	44	
Information points	1	
Distribution centers (all type	e) 3	
Police posts	1	
Refugees (individuals) relocated from the camp	0	

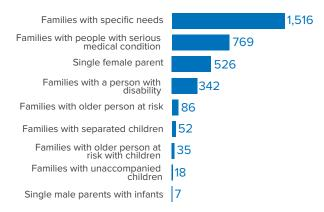


# Refugees (HHs) with specific needs (Source: RRRC/UNHCR)

18-59

275 60+ 256

4,744



# Site Management (SM) (Source: UNHCR/BRAC)

Camp coordination meeting	Monthly
Emergency response coordination meeting	Monthly
Presence of service monitoring agency	Yes
Feedback / complaint mechanism functioning	Yes
Safety Unit Volunteer (SUVs) functioning	Yes
No. of partners reached by CCCM trainings	22
No. of refugees committees	0

# No. of partners' presence by sector (27) Protection (Source: Protection Sector, BRAC)

(Source: Sector/Sub-sector 4Ws, BRAC)



No. of child friendly spaces	2
No. of counselling centres	1
No. of mental health service centres (MHSC)	3
No. of health facility with GBV CM/PSS	115
No. of integrated community centres	1
No. of children benefitting from PSS activities	1,432
No. of individuals benefitting from life skills and	711
resilience programming	
No. of safe space for women and girls (SSWG)	0
No. of women led community centre (WLCC)	0

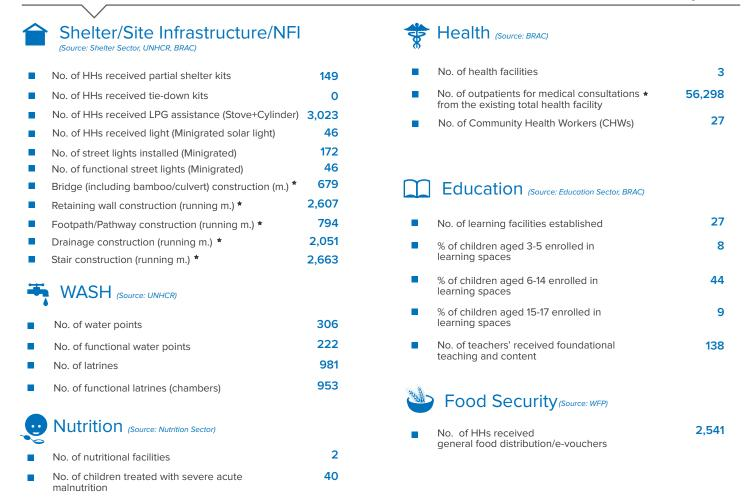
Camp Profile focused on the effective & efficient rolling out coordination and good governance at camp level, continuity and measuring of services & its minimum standard as being agreed by the respective sectors.

The data used in the camp profile have been extracted from secondary and tertiary sources such as ISCG/Sector/WGs,



### Camp profile: Kutupalong RC

August 2019



# Site management service monitoring

Secto	pr	Indicator	Sector standard	June, 2019 achievement	August, 2019 achievement
	Site Management	Presence of camp manager/administrator	Yes/No	Yes	Yes
	Protection	% of persons reached by community-led messaging on key protection risks	100%	109%	122%
	Shelter	Usable area per person (sq.m)	20	22	22
-	WASH	No. of persons per water point	250	59	59
		No. of persons per latrine	20	18	19
<b>***</b>	Health	No. of persons per health facility	6,000	6,003	6,067
	Education	% of children access to teaching & learning centre	100%	60%	60%
	Food Security	% of HHs received general food distribution/e-vouchers	100%	74%	72%



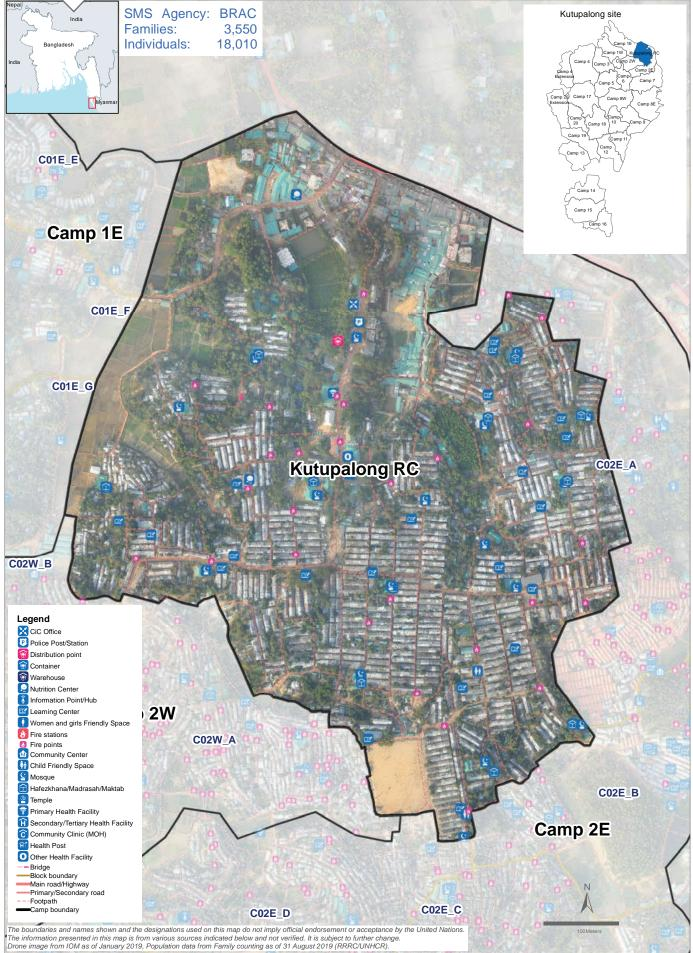
Less than 50%/minimum standard



50-80%/minimum standard









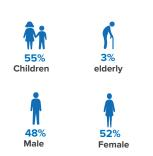
### Camp profile: Nayapara RC

Camp 27

August 2019

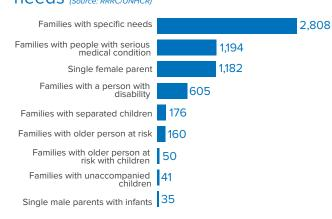
Nayapara RC

# Refugees (individuals) by age and qender breakdown (Source: RRRC/UNHCR)



	Female (14,5	65)	Male (1	2,657)	
		86 - <1	90		
	1,489	1-4	1,	529	
	2,840	5-11		2,958	
	2,322	12-17		2,380	
7,368		18-59			5,279
	46	60+	421		

# Refugees (HHs) with specific needs (Source: RRRC/UNHCR)



### **Camp in Charge RRRC** Nayapara RC Mr. Md. Hannan nyp@rrrc.gov.bd +880 18 4746 6804 **SMS** Agency **ADRA** Camp 25 Md. Tariqul Islam Chowdhury c.tariqul@adrabd.org Camp 24 ++880 18 1647 8422 322,311 sq.m Camp area Total households 5,697 Camp 26 Total individuals 27,222 Population density (sq.m per person) 13.916 Children under 17 yrs. Elephant watch towers Fire points 18 Information points 1 Distribution centers (all type) Police posts 1 Registered Camp Refugees (individuals) 0 Camp centroid GPS point 20.9573; 92.2499 relocated from the camp

# Site Management (SM) (Source: UNHCR/ADRA)

Camp coordination meeting	Bi-weekly
■ Emergency response coordination meeting	Bi-weekly
Presence of service monitoring agency	Yes
■ Feedback / complaint mechanism functioning	Yes
<ul><li>Safety Unit Volunteer (SUVs) functioning</li></ul>	Yes
No. of partners reached by CCCM trainings	1
No. of refugees committees	0

# No. of partners' presence by sector (19)

(Source: Sector/Sub-sector 4Ws, ADRA)					
<b>A</b>	Site Management	ADRA (SMS)			
	Protection	TAI, HI			
*1	GBV	RI, TAI, IRC, BRAC, MUKTI			
<b>S</b>	Child Protection	SCI			
	Shelter/NFI	ADRA, BDRCS			
-	WASH	NGOF, OXFAM			
<b>©</b>	Nutrition	ACF			
***	Health	GK, MDMR/RRRC, RTMI			
	Education	CODEC, NRC, SCI, TAI, HI			
	CwC	BRAC, TAI, AFF/BBC MA			
de la	Food Security	ACF, WFP			
· 10	Environment	IUCN			

HELVETAS/REACH, NPM/IOM

Assessment

# Protection (Source: Protection Sector, UNHCR/ADRA)

No. of child friendly spaces	2
No. of counselling centres	6
No. of mental health service centres (MHSC)	1
No. of health facility with GBV CM/PSS	2
No. of integrated community centres	1
No. of children benefitting from PSS activities	1
No. of individuals benefitting from life skills and	155
resilience programming	
No. of safe space for women and girls (SSWG)	0
No. of women led community centre (WLCC)	0

Camp Profile focused on the effective & efficient rolling out coordination and good governance at camp level, continuity and measuring of services & its minimum standard as being agreed by the respective sectors.

The data used in the camp profile have been extracted from secondary and tertiary sources such as ISCG/Sector/WGs,



## Camp profile: Nayapara RC

August 2019

	<b>V</b>				
	Shelter/Site Infrastructure/NFI (Source: Shelter Sector, UNHCR)			Health (Source: Health Sector, UNHCR, ADRA)	
	No. of HHs received partial shelter kits	100		No. of health facilities	2
	No. of HHs received tie-down kits	1	•	No. of outpatients for medical consultations * from the existing total health facility	12,500
	No. of HHs received LPG assistance (Stove+Cylinder)  No. of HHs received portable light	4,903 0	•	No. of Community Health Workers (CHWs)	27
	No. of street lights installed No. of functional street lights	207 198			
	Bridge (including bamboo/culvert) construction (m.) * Retaining wall construction (running m.) *	84 <b>7</b> 98		Education (Source: Education Sector)	
	Footpath/Pathway construction (running m.) *	6,194	•	No. of learning facilities established	33
	Drainage construction (running m.) * Stair construction (running m.) *	522 15	•	% of children aged 3-5 enrolled in learning spaces	7
<b>4</b>	WASH (Source: UNHCR)		•	% of children aged 6-14 enrolled in learning spaces	30
•	No. of water points	110	•	% of children aged 15-17 enrolled in learning spaces	4
	No. of functional water points	94	•	No. of teachers' received foundational	16
	No. of latrines	252		teaching and content	
•	No. of functional latrines (chambers)	238		Food Security (Source: WFP)	
6	Nutrition (Source: Nutrition Sector, ADRA)			No. of HHs received general food distribution/e-vouchers	5,144
	No. of nutritional facilities	3		general rood distribution/e-vouchers	
•	No. of children treated with severe acute malnutrition	75			

# Site management service monitoring

Secto	or	Indicator	Sector standard	June, 2019 achievement	August, 2019 achievement
	Site Management	Presence of camp manager/administrator	Yes/No	Yes	Yes
	Protection	% of persons reached by community-led messaging on key protection risks	100%	29%	38%
	Shelter	Usable area per person (sq.m)	20	12	12
-	WASH	No. of persons per water point	250	245	247
		No. of persons per latrine	20	107	108
***************************************	Health	No. of persons per health facility	6,000	13,461	13,611
	Education	% of children access to teaching & learning centre	100%	40%	40%
	Food Security	% of HHs received general food distribution/e-vouchers	100%	85%	90%



Less than 50%/minimum standard



50-80%/minimum standard





