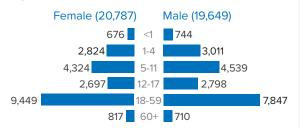
December 2018

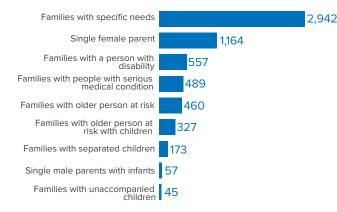
Refugees (individuals) by age and gender breakdown (Source: RRRC/UNHCR)



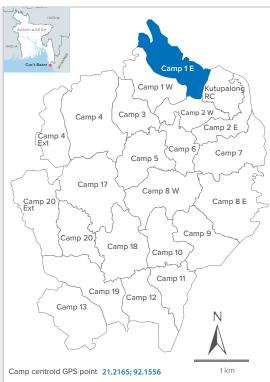
Trend of new arrivals (individuals) in 2018 (Source: RRRC/UNHCR)



Refugees (HHs) with specific needs (Source: RRRC/UNHCR)



Camp in Charge RRRC Shamimul Haq Pavel paveladmin24@gmail.com; camp3rrrc@gmail.com +880 17 1331 4757/18 4746 6803 **SMS** Agency **BRAC** Roberts Sila Muthini rs.muthini@brac.net +880 18 4745 5995 Camp area 633,583 sq.m Total households 9,303 Total individuals 40,436 Population density 12 (sq.m per person) Children under 17 yrs. 21,451 2 Elephant watch towers Fire points 60 Information points 2 5 Distribution centers 0 Police posts 253 Refugees (individuals) relocated from the camp



Site Management (SM) (Source: UNHCR/BRAC)

Camp coordination meeting	Weekly
■ Emergency response coordination meeting	Weekly
Presence of service monitoring agency	Yes
■ Feedback / complaint mechanism functioning	Yes
Safety Unit Volunteer (SUVs) functioning	Yes
No. of partners reached by CCCM trainings	22
No. of refugees committees	2

No. of partners' presence by sector (36) Protection (Source: Protection Sector/BRAC)

Assessment

(Source: Sector/Sub-sector 4Ws, BRAC)					
AND	Site Management	BRAC			
	Protection	HI, TAI, BRAC, CODEC, RI, BITA, BRAC, DSS, GK			
*1	GBV	RTMI, TAI, COAST, MUKTI, MOWCA, HI, GK			
S il	Child Protection	HI, BITA			
	Shelter	BRAC, SMEP			
*	WASH	BRAC, CCDB, COAST, TDH, ACF, BGS, MSF			
*	NFIs/CRIs	BDRCS			
6	Nutrition	TDH, BRAC, GK/MI, ACF			
**	Health	RTMI, BRAC, PSTC, Help the Needy, GK, HI, MSF, FRIENDSHIP, Humanity First, Muslim Aid Bangladesh, ASEAB			
	Education	CODEC, Sesame Street, COAST, MUKTI, TAI, MOWCA, HI, GK			
dis-	Food Security	WFP, MUKTI			
· P	Environment	IUCN, BRAC			

No. of child friendly spaces	9
No. of multipurpose centres	1
No. of community centers	1
No. of women friendly spaces	5
No. of individuals benefitting from life skills	0
and resilience programme	
No. of individuals at risk of GBV receiving	6,019
PSS services	
No. of individuals participating in GBV	13,685
prevention programs	
No. of individuals benefitting from legal assistance/	23
counselling	
Presence of camp protection focal point	Yes
	No. of multipurpose centres No. of community centers No. of women friendly spaces No. of individuals benefitting from life skills and resilience programme No. of individuals at risk of GBV receiving PSS services No. of individuals participating in GBV prevention programs No. of individuals benefitting from legal assistance/ counselling

Camp Profile focused on the effective & efficient rolling out coordination and good governance at camp level, continuity and measuring of services & its minimum standard as being agreed by the respective sectors.

The data used in the camp profile have been extracted from secondary and tertiary sources such as ISCG/Sector/WGs,

HELVETAS/REACH, NPM/IOM



December 2018

	Shelter/Site Infrastructure/NFI (Source: Shelter Sector, UNHCR, BRAC)	*
	% of HHs received upgraded shelter kits	133
	No. of HHs received tie-down kits	8,613
	No. of HHs received LPG assistance (Stove+Cylinder)	756
	No. of HHs received solar lamp	1,260
	No. of street lights installed	205
	No. of functioning street lights	19
	Bridge (including bamboo/culvert) construction (m.)	24
	Retaining wall construction (running m.)	2,340
	Footpath/Pathway construction (running m.)	1,519
	Drainage construction (running m.)	12,985
	Stair construction (running m.)	1,918
-	WASH (Source: UNHCR)	
	No. of water points	807
	No. of functional water points	564
	No. of latrines	1,980
	No. of functional latrines	1,480
0	Nutrition (Source: Nutrition Sector, BRAC) *	

***************************************	Health (Source: Health Sector, UNHCR, Protection Sector	or, BRAC) *
	No. of health facilities	7
•	No. of children benefitted from psycho-social activities	14,350
	No. of outpatients for medical consultations from the existing total health facility	158,991
	No. of Community Health Workers (CHWs)	56
\square	Education (Source: Education Sector, BRAC)	
	No. of learning facilities established	98
	% of children aged 3-5 enrolled in learning spaces	20
•	% of children aged 6-14 enrolled in learning spaces	30
•	% of children aged 15-17 enrolled in learning spaces	1
•	No. of teachers' received foundational teaching and content	250
	Food Security (Source: WFP) *	14.592
	general food distribution/e-vouchers	. 1,552

Site management service monitoring

No. of nutritional facilities

No. of children treated with severe acute

Secto	r	Indicator	Sector standard	November achievement	Current achievement
I	Site Management	Presence of camp manager/administrator	Yes/No	Yes	Yes
	Protection	% of persons benefitted from community based protection	100%	100%	159%
	Shelter	Usable area per person (sq.m)	20	12	12
-	WASH	No. of persons per water point	250	45	50
		No. of persons per latrine	20	26	20
**	Health	No. of persons per health facility	6,000	5,730	5,777
	Education	% of children access to teaching & learning centre	100%	39%	44%
	Food Security	% of HHs received general food distribution/e-vouchers	100%	152%	157%

6

90



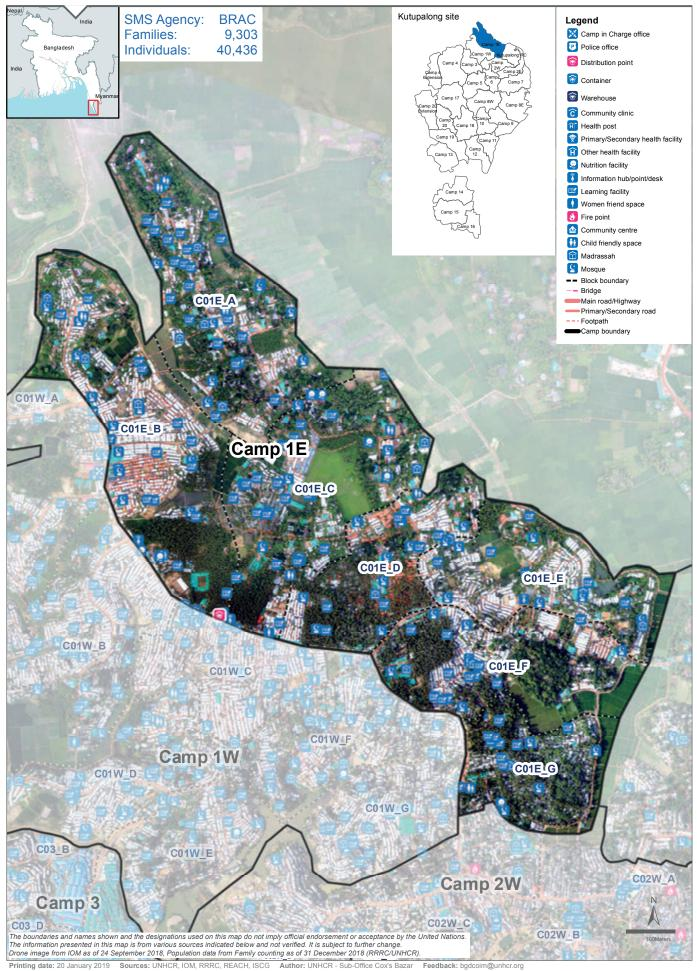
Less than 50%/minimum standard



50-80%/minimum standard



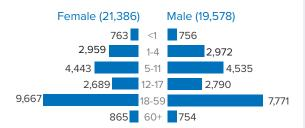




December 2018

Di wa akhi

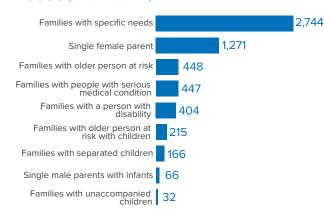
Refugees (individuals) by age and gender breakdown (Source: RRRC/UNHCR)



Trend of new arrivals (individuals) in 2018 (Source: RRRC/UNHCR)

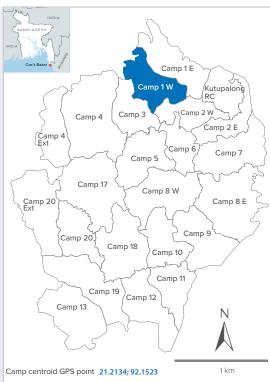


Refugees (HHs) with specific needs (Source: RRRC/UNHCR)



Camp in Charge Shamimul Haq Pavel paveladmin24@gmail.com; camp3rrrc@gmail.com +880 17 1331 4757/18 4746 6803 **SMS** Agency **ACTED** Mariga marija.joffe@acted.org TBC 534,394 sq.m Camp area 9,456 Total households Total individuals 40,964 Population density 9 (sq.m per person) 21,907 Children under 17 yrs. Elephant watch towers 0 Fire points 30 Information points Distribution centers 0 Police posts 782 Refugees (individuals) relocated from the camp

RRRC



Site Management (SM) (Source: UNHCR/BRAC)

Camp coordination meeting	Bi-weekiy
Emergency response coordination meeting	Weekly
Presence of service monitoring agency	Yes
Feedback / complaint mechanism functioning	Yes
Safety Unit Volunteer (SUVs) functioning	Yes
No. of partners reached by CCCM trainings	22
No. of refugees committees	3



Assessment

(0	ource.	. Sector/Sub-sector 4Ws, L	in AC)
•	A	Site Management	BRAC (SMS)
	4	Protection	HI, TAI, MoWCA
,	*1	GBV	RI, TAI, MUKTI, MoWCA, CARE, BRAC
	S	Child Protection	RI, CODEC, COAST, MoWCA, CARE, BRAC
		Shelter	BRAC, HI, CCDB
	~	WASH	BRAC, NGOF, COAST, SHED, ACF, BGS
	*	NFIs/CRIs	BDRCS
	9	Nutrition	ACF, BRAC, TDH, Media World Action
	***************************************	Health	GK, HI, HAEFA, RTMI, Global One, DGHS
	\square	Education	CODEC, MUKTI, YPSA, PLAN, COAST, BRAC
	b	Food Security	WFP, MUKTI
	- 4		
	*	Environment	IUCN,BRAC

HELVETAS/REACH, NPM/IOM

No. of partners' presence by sector (30) Protection (Source: Protection Sector, UNHCR/BRAC)

No. of child friendly spaces	7
No. of multipurpose centres	0
No. of community centers	1
No. of women friendly spaces	1
No. of individuals benefitting from life skills	4,097
and resilience programme	
No. of individuals at risk of GBV receiving	12,881
PSS services	
No. of individuals participating in GBV	32,717
prevention programs	
No. of individuals benefitting from legal assistance/	50
counselling	
Presence of camp protection focal point	Yes



December 2018

	Shelter/Site Infrastructure/NFI (Source: Shelter Sector, UNHCR)	*	*************************************	Health (Source: Health Sector, UNHCR, Protection Sector) *	
	% of HHs received upgraded shelter kits	130	•	No. of health facilities	11
	No. of HHs received tie-down kits	9,916	•	No. of children benefitted from psycho-social activities	71,174
	No. of HHs received LPG assistance (Stove+Cylinder) No. of HHs received solar lamp	5,923 660	•	No. of outpatients for medical consultations from the existing total health facility	34,416
	No. of street lights installed	103	•	No. of Community Health Workers (CHWs)	57
	No. of functional street lights Bridge (including bamboo/culvert) construction (m.)	29 215		Education (Source: Education Sector)	
	Retaining wall construction (running m.) Footpath/Pathway construction (running m.)	6,287 1557		No. of learning facilities established	161
	Drainage construction (running m.) Stair construction (running m.)	13,805 3,298	•	% of children aged 3-5 enrolled in learning spaces	17
-	WASH (Source: UNHCR)		•	% of children aged 6-14 enrolled in learning spaces	25
•	No. of water points	703	•	% of children aged 15-17 enrolled in learning spaces	1
	No. of functional water points	492	•	No. of teachers' received foundational teaching and content	218
	No. of latrines	1,496		teaching and content	
•	No. of functional latrines	1,099		Food Security (Source: WFP) *	
©	Nutrition (Source: Nutrition Sector, BRAC) *			No. of HHs received general food distribution/e-vouchers	3,458
	No. of nutritional facilities	3			
•	No. of children treated with severe acute malnutrition	78			

Site management service monitoring

Secto	or	Indicator	Sector standard	November achievement	Current achievement	
AND	Site Management	Presence of camp manager/administrator	Yes/No	Yes	Yes	
	Protection	% of persons benefitted from community based protection	100%	100%	147%	
	Shelter	Usable area per person (sq.m)	20	10	10	
-	WASH	No. of persons per water point	250	51	58	
		No. of persons per latrine	20	30	27	
	Health	No. of persons per health facility	6,000	3,664	3,724	
	Education	% of children access to teaching & learning centre	100%	39%	37%)
	Food Security	% of HHs received general food distribution/e-vouchers	100%	58%	98%	



Less than 50%/minimum standard

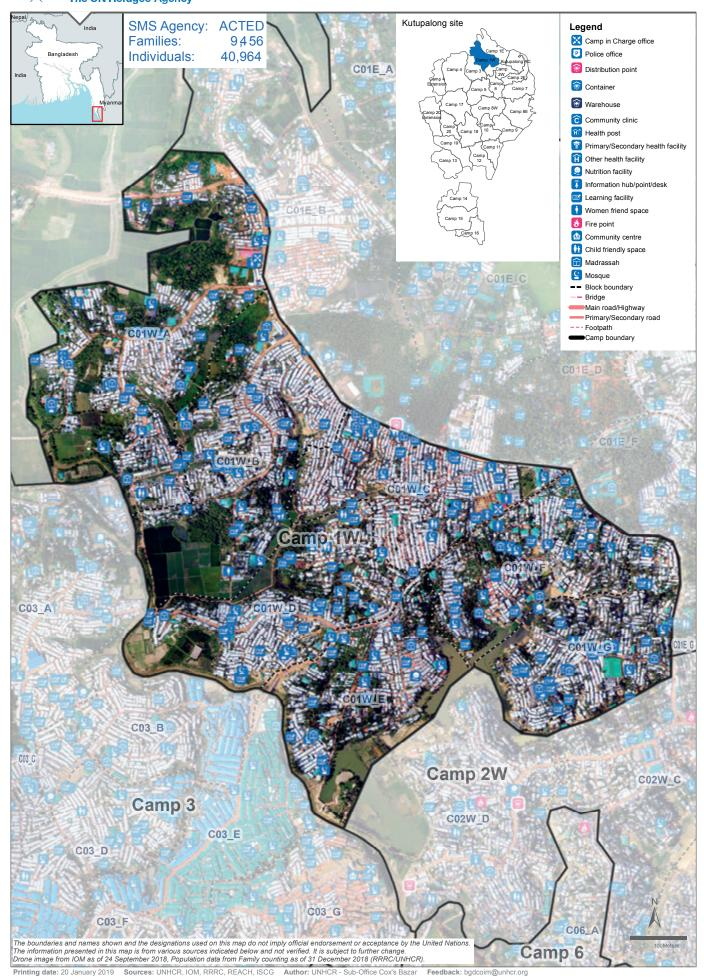


50-80%/minimum standard



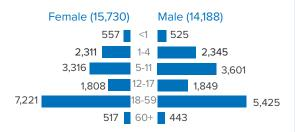


BANGLADESH REFUGEE EMERGENCY Monthly camp profile - Camp 1W



December 2018

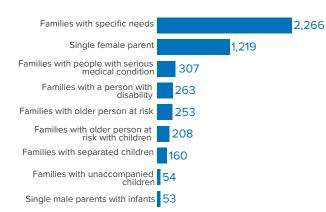
Refugees (individuals) by age and gender breakdown (Source: RRRC/UNHCR)



Trend of new arrivals (individuals) in 2018 (Source: RRRC/UNHCR)



Refugees (HHs) with specific needs (Source: RRRC/UNHCR)



Camp in Charge RRRC Md. Rezaul Karim camp2rrrc@gmail.com +880 18 1935 9953 **SMS** Agency DRC Fazlur Rahman fazlur.rahman@drc.ngo +880 18 6871 0443 389,322 sq.m Camp area Total households 7,237 Total individuals 29,918 Population density 10 (sq.m per person) 16,312 Children under 17 yrs. Elephant watch towers 0 Fire points 194 Information points 2 Distribution centers 0 0 Police posts 257 Refugees (individuals) relocated from the camp



Site Management (SM) (Source: UNHCR/DRC)

Camp coordination meeting	Weekly
■ Emergency response coordination meeting	Bi-weekly
Presence of service monitoring agency	Yes
■ Feedback / complaint mechanism functioning	Yes
Safety Unit Volunteer (SUVs) functioning	Yes
No. of partners reached by CCCM trainings	5
No. of refugees committees	13

No. of partners' presence by sector (17) Protection (Source: Protection Sector, UNHCR)

(Oource.	00000,7000 00000, 7770, 2	
ÎM	Site Management	DRC (SMS)
*	Protection	TAI, DRC, MoWCA, RTC
*1	GBV	MUKTI, TAI
S	Child Protection	DRC, CODEC
	Shelter	DRC, MUKTI, ACF, WATERAID
=	WASH	BRAC, ACF, MUKTI, WATERAID
*	NFIs/CRIs	BDRCS
.	Nutrition	ACF, SAPRV
***	Health	MSF
	Education	COAST, MUKTI, TRUST, BRAC
	Food Security	MUKTI, WFP
	Assessment	HELVETAS/REACH, NPM/IOM, ACF, SHED/IOM

No. of child friendly spaces	4
No. of multipurpose centres	0
No. of community centers	0
No. of women friendly spaces	1
No. of individuals benefitting from life skills	200
and resilience programme	
No. of individuals at risk of GBV receiving	3,168
PSS services	
No. of individuals participating in GBV	10,121
prevention programs	
No. of individuals benefitting from legal assistance/	28
counselling	
Presence of camp protection focal point	Yes



December 2018

	Shelter/Site Infrastructure/NFI (Source: Shelter Sector, UNHCR, DRC)	*		Health (Source: Health Sector, UNHCR, Protection Sector) ★	
	% of HHs received upgraded shelter kits	99		No. of health facilities	1
	No. of HHs received tie-down kits	6,846		No. of children benefitted from psycho-social activities	6,183
	No. of HHs received LPG assistance (Stove+Cylinder)	3,137		No. of outpatients for medical consultations	ТВС
	No. of HHs received solar lamp	6,422		from the existing total health facility	
	No. of street lights installed	69	•	No. of Community Health Workers (CHWs)	51
	No. of functional street lights	55			
	Bridge (including bamboo/culvert) construction (m.)	0	\bigcap	Education (Source: Education Sector, DRC)	
	Retaining wall construction (running m.)	154		γ,	
	Footpath/Pathway construction (running m.)	1,420		No. of learning facilities established	32
	Drainage construction (running m.)	2,804		% of children aged 3-5 enrolled in	12
	Stair construction (running m.)	1,795		learning spaces	
₹	WASH (Source: UNHCR)			% of children aged 6-14 enrolled in learning spaces	13
•	No. of water points	462	•	% of children aged 15-17 enrolled in learning spaces	0
	No. of functional water points	352		No. of teachers' received foundational	104
	No. of latrines	889		teaching and content	
•	No. of functional latrines	788		Food Security (Source: WFP) *	
6	Nutrition (Source: Nutrition Sector, DRC) *			No. of HHs received general food distribution/e-vouchers	5,882
	No. of nutritional facilities	5			
•	No. of children treated with severe acute malnutrition	70			

Site management service monitoring

Secto	or	Indicator	Sector standard	November achievement	Current achievement	
	Site Management	Presence of camp manager/administrator	Yes/No	Yes	Yes	
	Protection	% of persons benefitted from community based protection	100%	54%	69%	
	Shelter	Usable area per person (sq.m)	20	10	10	
-	WASH	No. of persons per water point	250	20	65	
		No. of persons per latrine	20	42	34	
	Health	No. of persons per health facility	6,000	29,522	29,918	
	Education	% of children access to teaching & learning centre	100%	25%	25%	
	Food Security	% of HHs received general food distribution/e-vouchers	100%	86%	81%	



Less than 50%/minimum standard

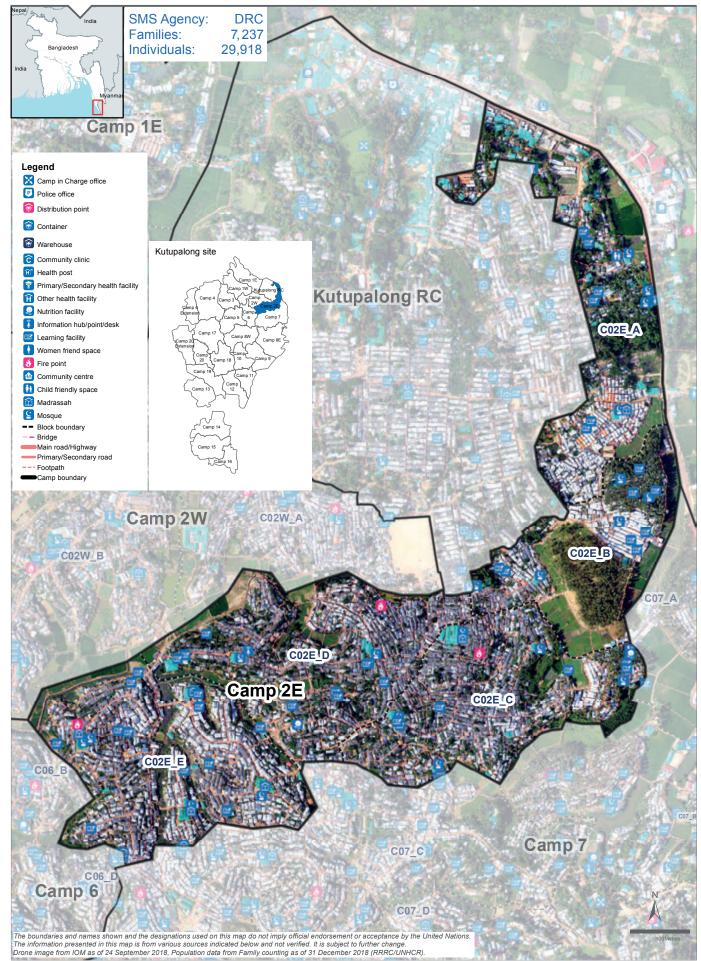


50-80%/minimum standard



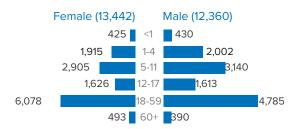
★Beneficiaries presented are estimated and may vary among camps due to change in zone system to camp





December 2018

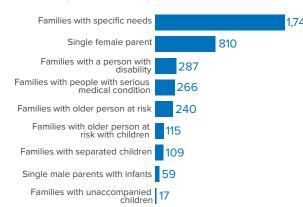
Refugees (individuals) by age and gender breakdown (Source: RRRC/UNHCR)



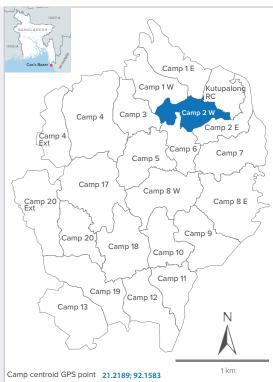
Trend of new arrivals (individuals) in 2018 (Source: RRRC/UNHCR)



Refugees (HHs) with specific needs (Source: RRRC/UNHCR)



Camp in Charge **RRRC** Md. Rezaul Karim camp2rrrc@gmail.com +880 18 1935 9953 **SMS** Agency DRC **Lindsey Grimshaw** Iindsey.grimshaw@drc.ngo +880 18 8598 0242 398,445 sq.m Camp area 5,920 Total households Total individuals 25,802 Population density 11 (sq.m per person) 14,056 Children under 17 yrs. Elephant watch towers 0 Fire points 213 5 Information points Distribution centers 6 0 Police posts Refugees (individuals) 424 relocated from the camp



Site Management (SM) (Source: UNHCR/DRC)

Camp coordination meeting	Fortnightly
■ Emergency response coordination meeting	N/A
Presence of service monitoring agency	Yes
■ Feedback / complaint mechanism functioning	Yes
Safety Unit Volunteer (SUVs) functioning	Yes
No. of partners reached by CCCM trainings	20
No. of refugees committees	4

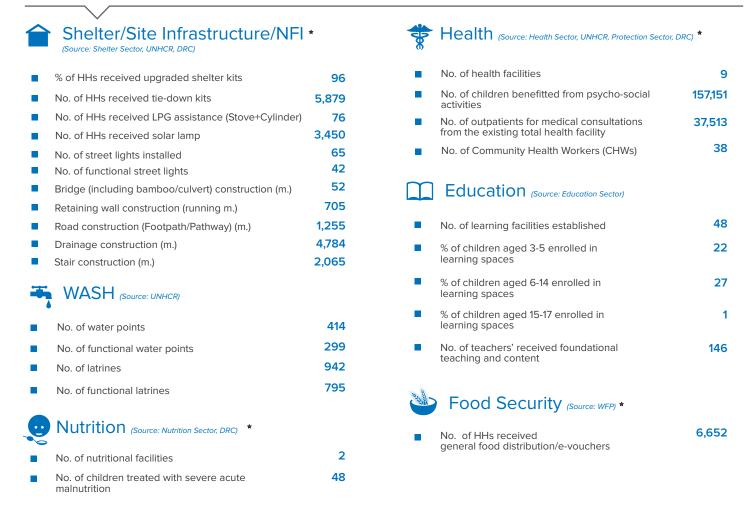
No. of partners' presence by sector (20) Protection (Source: Protection Sector, UNHCR)



No. of child friendly spaces	4
No. of multipurpose centres	0
No. of community centers	1
No. of women friendly spaces	2
No. of individuals benefitting from life skills	19,854
and resilience programme	
No. of individuals at risk of GBV receiving	6,702
PSS services	
No. of individuals participating in GBV	13,579
prevention programs	
No. of individuals benefitting from legal assistance/	120
counselling	
Presence of camp protection focal point	Yes



December 2018



Site management service monitoring

Secto	or	Indicator	Sector standard	November achievement	Current achievement
	Site Management	Presence of camp manager/administrator	Yes/No	Yes	Yes
	Protection	% of persons benefitted from community based protection	100%	62%	200%
	Shelter	Usable area per person (sq.m)	20	11	11
-	WASH	No. of persons per water point	250	59	62
		No. of persons per latrine	20	40	27
	Health	No. of persons per health facility	6,000	4,237	2,867
	Education	% of children access to teaching & learning centre	100%	50%	43%
	Food Security	% of HHs received general food distribution/e-vouchers	100%	109%	112%







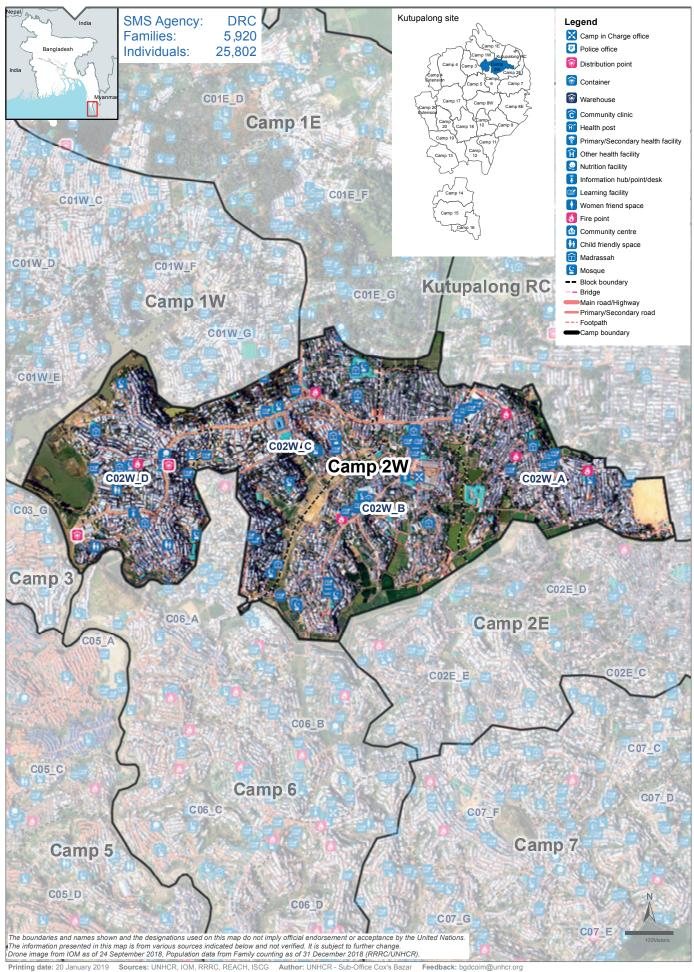
Note: ■ TBC (To Be Confirmed)

■ Cumulative data as of Dec 2018 unless specified

★ Beneficiaries presented are estimated and may vary among camps due to change in zone system to camp boundaries during 2018

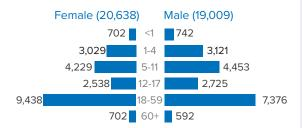


BANGLADESH REFUGEE EMERGENCY Monthly camp profile - Camp 2W December 2018

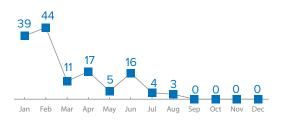


December 2018

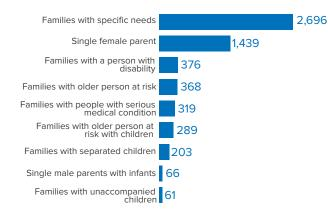
Refugees (individuals) by age and gender breakdown (Source: RRRC/UNHCR)



Trend of new arrivals (individuals) in 2018 (Source: RRRC/UNHCR)



Refugees (HHs) with specific needs (Source: RRRC/UNHCR)



Camp in Charge RRRC Shamimul Haq Pavel paveladmin24@gmail.com; camp3rrrc@gmail.com +880 17 1331 4757/18 4746 6803 **SMS** Agency **ACTED** Kathryn Newberg kathryn.newberg@acted.org +880 16 4815 4819 453,561 sq.m Camp area Total households 9,206 Total individuals 39,647 Population density 10 (sq.m per person) 21.539 Children under 17 yrs. Elephant watch towers Fire points 60 Information points Distribution centers 2 Police posts 1,243 Refugees (individuals) relocated from the camp



Site Management (SM) (Source: UNHCR/ACTED)

Camp coordination meeting	weekly
Emergency response coordination meeting	Bi-weekly
Presence of service monitoring agency	Yes
Feedback / complaint mechanism functioning	Yes
Safety Unit Volunteer (SUVs) functioning	Yes
No. of partners reached by CCCM trainings	2
No. of refugees committees	3

No. of partners' presence by sector (40) Protection (Source: Protection Sector, UNHCR/ACTED)

Assessment

000007000000077770,770	5.25)
Site Management	HELVETAS/ACTED (SMS)
Protection	BNWLA, BRAC, OXFAM
GBV	BNWLA, BRAC, RTMI, CCDB, MoWCA, RI, OXFAM
Child Protection	BRAC, RI, HI, MUKTI, ACF, BITA
Shelter	BRAC, ACF
WASH	"NGOF, OXFAM, ACF, BA, PLAN, SCI, WATERAID, OBAT, CARITAS, MUKTI
NFIs/CRIs	BDRCS, CARITAS, OXFAM
Nutrition	TDH, SARPV, CWW/MEDAIR, KA
Health	RI, RTMI, BRAC, HI, PHD, DALIT, TMSS, FRIENDSHIP, IRC, MSF, IOM, AFF, DAM, RCDS, CI
Education	CODEC, MUKTI, PLAN
Food Security	MUKTI, OXFAM, SCI, YPSA, WFP
Environment	IUCN, BRAC
	Site Management Protection GBV Child Protection Shelter WASH NFIs/CRIs Nutrition Health Education Food Security

No. of child friendly spaces	32
No. of multipurpose centres	0
No. of community centers	1
No. of women friendly spaces	3
No. of individuals benefitting from life skills	36,047
and resilience programme	
No. of individuals at risk of GBV receiving	2,805
PSS services	
No. of individuals participating in GBV	30,111
prevention programs	
No. of individuals benefitting from legal assista	ince/ 2,124
counselling	
Presence of camp protection focal point	Yes

Camp Profile focused on the effective & efficient rolling out coordination and good governance at camp level, continuity and measuring of services & its minimum standard as being agreed by the respective sectors.

The data used in the camp profile have been extracted from secondary and tertiary sources such as ISCG/Sector/WGs,

UN Agencies, SMS Agencies and regular or periodic assessment and subject to change

HELVETAS/REACH, NPM/IOM

December 2018

	V				
	Shelter/Site Infrastructure/NFI * (Source: Shelter Sector, UNHCR)	ŧ		Health (Source: Health Sector, UNHCR, Protection Sector	or, ACTED) ★
	% of HHs received upgraded shelter kits	72	•	No. of health facilities	8
	No. of HHs received tie-down kits	6,151	•	No. of children benefitted from psycho-social activities	101,124
	No. of HHs received LPG assistance (Stove+Cylinder)	901	•	No. of outpatients for medical consultations	52,607
	No. of HHs received solar lamp	8,246		from the existing total health facility	F2
	No. of street lights installed	505	•	No. of Community Health Workers (CHWs)	52
	No. of functional street lights	147			
	Bridge (including bamboo/culvert) construction (m.)	335		Education (Source: Education Sector, ACTED)	
	Retaining wall construction (running m.)	2,958			
	Footpath/Pathway construction (running m.)	918		No. of learning facilities established	240
	Drainage construction (running m.)	6,715		% of children aged 3-5 enrolled in	16
	Stair construction (running m.)	2,597		learning spaces	
~	WASH (Source: UNHCR)			% of children aged 6-14 enrolled in learning spaces % of children aged 15-17 enrolled in	24
_	No. of water points	779		learning spaces	
_	•			No. of teachers' received foundational	250
	No. of functional water points	587		teaching and content	
	No. of latrines	2,171			
	No. of functional latrines	1,645		Food Security (Source: WFP) *	
.	Nutrition (Source: Nutrition Sector, ACTED) *		•	No. of HHs received general food distribution/e-vouchers	7,529
	No. of nutritional facilities	6			
	No. of children treated with severe acute malnutrition	96			

Site management service monitoring

Secto	or	Indicator	Sector standard	November achievement	Current achievement
	Site Management	Presence of camp manager/administrator	Yes/No	Yes	Yes
	Protection	% of persons benefitted from community based protection	100%	79%	92%
	Shelter	Usable area per person (sq.m)	20	10	10
=	WASH	No. of persons per water point	250	56	51
		No. of persons per latrine	20	23	18
*	Health	No. of persons per health facility	6,000	4,846	4,956
	Education	% of children access to teaching & learning centre	100%	38%	34%
	Food Security	% of HHs received general food distribution/e-vouchers	100%	84%	82%



Less than 50%/minimum standard



50-80%/minimum standard



>80%/minimum standard reached

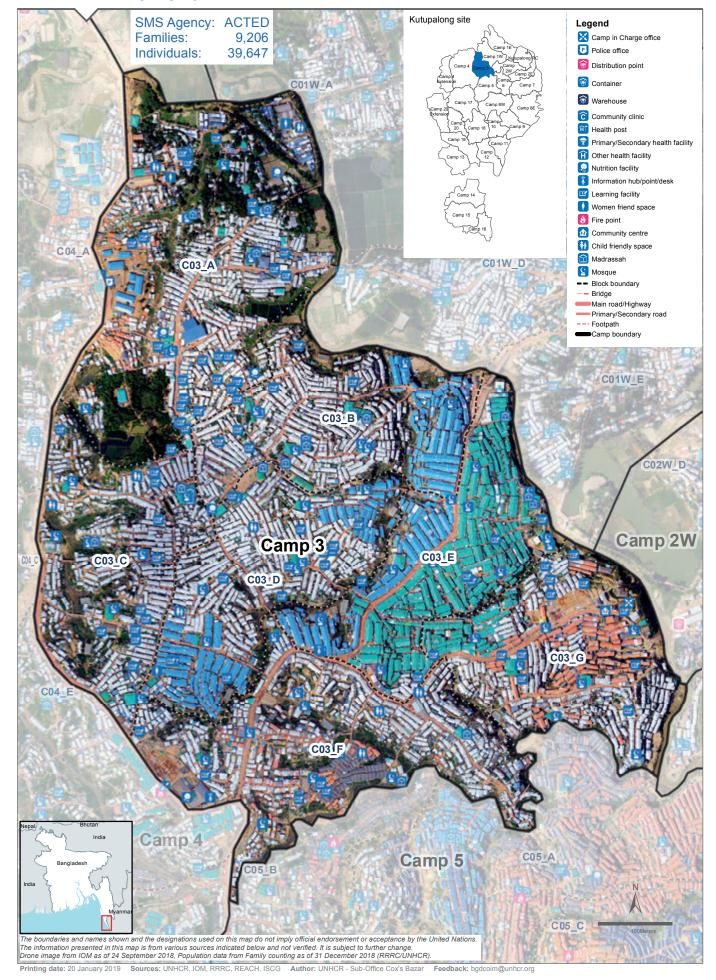
Note: ■ TBC (To Be Confirmed)

■ Cumulative data as of Dec 2018 unless specified

★ Beneficiaries presented are estimated and may vary among camps due to change in zone system to camp boundaries during 2018



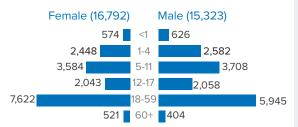
BANGLADESH REFUGEE EMERGENCY Monthly camp profile - Camp 3





December 2018

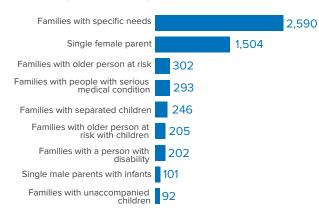
Refugees (individuals) by age and gender breakdown (Source: RRRC/UNHCR)



Trend of new arrivals (individuals) in 2018 (Source: RRRC/UNHCR)



Refugees (HHs) with specific needs (Source: RRRC/UNHCR)



Shamimul Haq Pavel paveladmin24@gmail.com; camp3rrrc@gmail.com +880 17 1331 4757/18 4746 6803 **SMS** Agency **ACTED** Kathryn Newberg kathryn.newberg@acted.org +880 16 4815 4819 1,155,140 sq.m Camp area 7,891 Total households Total individuals 32,115 Population density 26 (sq.m per person) Children under 17 yrs. 17,623 Elephant watch towers 60 Fire points 5 Information points 2 Distribution centers 0 Police posts 804 Refugees (individuals) relocated from the camp

RRRC

Camp in Charge



Site Management (SM) (Source: UNHCR/ACTED)

Camp coordination meeting	Bi-weekly
Emergency response coordination meeting	Bi-weekly
Presence of service monitoring agency	Yes
Feedback / complaint mechanism functioning	Yes
Safety Unit Volunteer (SUVs) functioning	Yes
No. of partners reached by CCCM trainings	1
No. of refugees committees	3

Assessment

AND	Site Management	HELVETAS/ACTED (SMS)
	Protection	BNWLA, BRAC, OXFAM
*1	GBV	BNWLA, BRAC, RTMI, MoWCA
L Î	Child Protection	TDH, SCI, CODEC, MUKTI, UTSA
	Shelter	CARITAS, SSTS, Allama Faizullah Foundation, APCD
=	WASH	OXFAM, BRAC, CARITAS
*	NFIs/CRIs	BDRCS, CARITAS, OXFAM, DCA
6	Nutrition	SCI, TDH, ACF, SARPV, WVI
***	Health	HOPE, SCI, GK, PRANTIC/OBAT, PHD, RTMI, BDRCS
	Education	CODEC, DAM, MUKTI, PRANTIC, YPSA, UTSA, Allama Faizullah Foundation
b	Food Security	AAB/YPSA, BRAC, OXFAM, SCI, WFP
P	Environment	IUCN, BRAC, Caritas, SSS

HELVETAS/REACH, NPM/IOM,

No. of partners' presence by sector (32) Protection (Source: Protection Sector, UNHCR/ACTED)

No. of child friendly spaces	22
No. of multipurpose centres	4
No. of community centers	6
No. of women friendly spaces	6
No. of individuals benefitting from life skills	6,907
and resilience programme	
No. of individuals at risk of GBV receiving	21,753
PSS services	
No. of individuals participating in GBV	31,624
prevention programs	
No. of individuals benefitting from legal assistance/	5,854
counselling	
Presence of camp protection focal point	Yes



December 2018

	nelter/Site Infrastructure/NFI urce: Shelter Sector, UNHCR)	*		Health (Source: Health Sector, UNHCR, Protection Sector) *	
■ % of	HHs received upgraded shelter kits	137	•	No. of health facilities	7
■ No. o	of HHs received tie-down kits	10,059	•	No. of children benefitted from psycho-social activities	95,887
■ No. o	of HHs received LPG assistance (Stove+Cylinder)	2,570			26,483
No. o	of HHs received solar lamp	11,437		from the existing total health facility	•
No. o	of street lights installed	575	•	No. of Community Health Workers (CHWs)	123
No. o	of functional street lights	130			
Bridg	ge (including bamboo/culvert) construction (m.)	568	\square	Education (Source: Education Sector, ACTED)	
Retai	ining wall construction (running m.)	45,240			
Foot	path/Pathway construction (running m.)	9,373	•	No. of learning facilities established	74
Drain	nage construction (running m.)	35,454		% of children aged 3-5 enrolled in	19
Stair	construction (running m.)	10,864		learning spaces	
			•	% of children aged 6-14 enrolled in learning spaces	44
₩ W	/ASH (Source: UNHCR)		•	% of children aged 15-17 enrolled in learning spaces	3
No.	of water points	919	•	No. of teachers' received foundational teaching and content	202
No.	of functional water points	677			
No.	of latrines	2,447		Food Security (Source: WFP) *	
No.	of functional latrines	1,991		i dda dddarrty (starte: Wil)	
● Nu	Itrition (Source: Nutrition Sector, ACTED) *		•	No. of HHs received general food distribution/e-vouchers	8,867
■ No. o	of nutritional facilities	5			

91

Site management service monitoring

No. of children treated with severe acute

malnutrition

Secto	r	Indicator	Sector standard	November achievement	Current achievement
	Site Management	Presence of camp manager/administrator	Yes/No	Yes	Yes
	Protection	% of persons benefitted from community based protection	100%	78%	89%
	Shelter	Usable area per person (sq.m)	20	26	26
-	WASH	No. of persons per water point	250	27	35
		No. of persons per latrine	20	14	13
***************************************	Health	No. of persons per health facility	6,000	3,190	4,588
	Education	% of children access to teaching & learning centre	100%	60%	57%
	Food Security	% of HHs received general food distribution/e-vouchers	100%	113%	112%



Less than 50%/minimum standard



50-80%/minimum standard





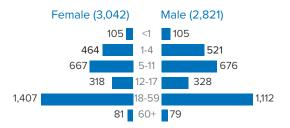
Kutupalong site SMS Agency: ACTED Legend Families: 7,891 X Camp in Charge office 32,115 Police office Individuals: Distribution point © Container Warehouse Community clinic Health post Primary/Secondary health facility (i) Other health facility Nutrition facility Learning facility Women friend space Fire point 1 Community centre Child friendly space Madrassah C04_A Mosque -- Block boundary - Bridge ■Main road/Highway Primary/Secondary road --- Footpath Camp boundary C03_B Camp 3 C03 C C04 C C03 D C03_E C04 D Camp 4 C03 F C04_F C04_G C05_B Camp 5 Camp 17 C17_A C05_E The boundaries and names shown and the designations used on this map do not imply official endorsement or acceptance by the United Nations. The information presented in this map is from various sources indicated below and not verified. It is subject to further change. Drone image from IOM as of 24 September 2018, Population data from Family counting as of 31 December 2018 (RRRC/UNHCR).

Printing date: 21 January 2019 Sources: UNHCR, IOM, RRRC, REACH, ISCG Author: UNHCR - Sub-Office Cox's Bazar Feedback: bgdcoim@unhcr.org

Monthly camp profile: Camp 4 Extension

December 2018

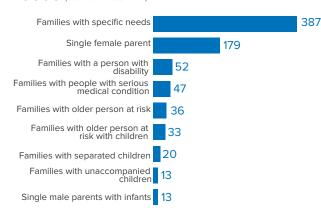
Refugees (individuals) by age and gender breakdown (Source: RRRC/UNHCR)



Trend of new arrivals (individuals) in 2018 (Source: RRRC/UNHCR)



Refugees (HHs) with specific needs (Source: RRRC/UNHCR)




Camp in Charge RRRC Shamimul Haq Pavel paveladmin24@gmail.com; camp3rrrc@gmail.com +880 17 1331 4757/18 4746 6803 **SMS** Agency **ACTED Lawcence Trey** lawcence.trey-johnson@acted.org +880 18 8089 7567 Camp area Total households Total individuals 5,863 Population density 83 (sq.m per person) Children under 17 yrs. 3.184 Elephant watch towers 9 Fire points 60 Information points 0 Distribution centers 0 Police posts Refugees (individuals) relocated from the camp



Site Management (SM) (Source: UNHCR/ACTED)

Camp coordination meeting	Bi-weekly
Emergency response coordination meeting	Bi-weekly
Presence of service monitoring agency	Yes
Feedback / complaint mechanism functioning	Yes
Safety Unit Volunteer (SUVs) functioning	Yes
No. of partners reached by CCCM trainings	2
No. of refugees committees	2

No. of partners' presence by sector (10) Protection (Source: Protection Sector, UNHCR/ACTED)



No. of child friendly spaces	0
No. of multipurpose centres	0
No. of community centers	0
No. of women friendly spaces	0
 No. of individuals benefitting from life skills and resilience programme 	0
 No. of individuals at risk of GBV receiving PSS services 	0
 No. of individuals participating in GBV prevention programs 	831
 No. of individuals benefitting from legal assistance/ counselling 	0
Presence of camp protection focal point	Yes



Monthly camp profile: Camp 4 Extension

December 2018

	Shelter/Site Infrastructure/NFI (Source: Shelter Sector, UNHCR, ACTED)	*		Health (Source: Health Sector, UNHCR, Protection Sector) *	
	% of HHs received upgraded shelter kits	0	•	No. of health facilities	1
	No. of HHs received tie-down kits	TBC	•	No. of children benefitted from psycho-social activities	TBC
	No. of HHs received LPG assistance (Stove+Cylinder)	1,133		No. of outpatients for medical consultations	12,228
	No. of HHs received solar lamp	7		from the existing total health facility	
	No. of street lights installed	124	•	No. of Community Health Workers (CHWs)	8
	No. of functional street lights	TBC			
	Bridge (including bamboo/culvert) construction (m.)	106	\bigcap	Education (Source: Education Sector, ACTED)	
	Retaining wall construction (running m.)	TBC		,,,,,,,,,,,,,,,,,,,,,,,,,,,,,,,,,,,,,,,	
	Footpath/Pathway construction (running m.)	1,970		No. of learning facilities established	21
	Drainage construction (running m.)	3,165		% of children aged 3-5 enrolled in	30
	Stair construction (running m.)	TBC		learning spaces	
•=•			•	% of children aged 6-14 enrolled in learning spaces	45
	WASH (Source: UNHCR)			% of children aged 15-17 enrolled in learning spaces	0
	No. of water points	49	_	No. of teachers' received foundational	40
	No. of functional water points	47	•	teaching and content	42
	No. of latrines	423			
•	No. of functional latrines	410		Food Security (Source: WFP) *	
©	Nutrition (Source: Nutrition Sector, ACTED) *			No. of HHs received general food distribution/e-vouchers	1,344
	No. of nutritional facilities	1			
•	No. of children treated with severe acute malnutrition	12			

Site management service monitoring

Secto	or	Indicator	Sector standard	November achievement	Current achievement
	Site Management	Presence of camp manager/administrator	Yes/No	Yes	Yes
	Protection	% of persons benefitted from community based protection	100%	0%	19%
	Shelter	Usable area per person (sq.m)	20	90	84
-	WASH	No. of persons per water point	250	23	120
		No. of persons per latrine	20	15	16
	Health	No. of persons per health facility	6,000	5,555	5,863
	Education	% of children access to teaching & learning centre	100%	87%	61%
	Food Security	% of HHs received general food distribution/e-vouchers	100%	100%	95%



Less than 50%/minimum standard



50-80%/minimum standard



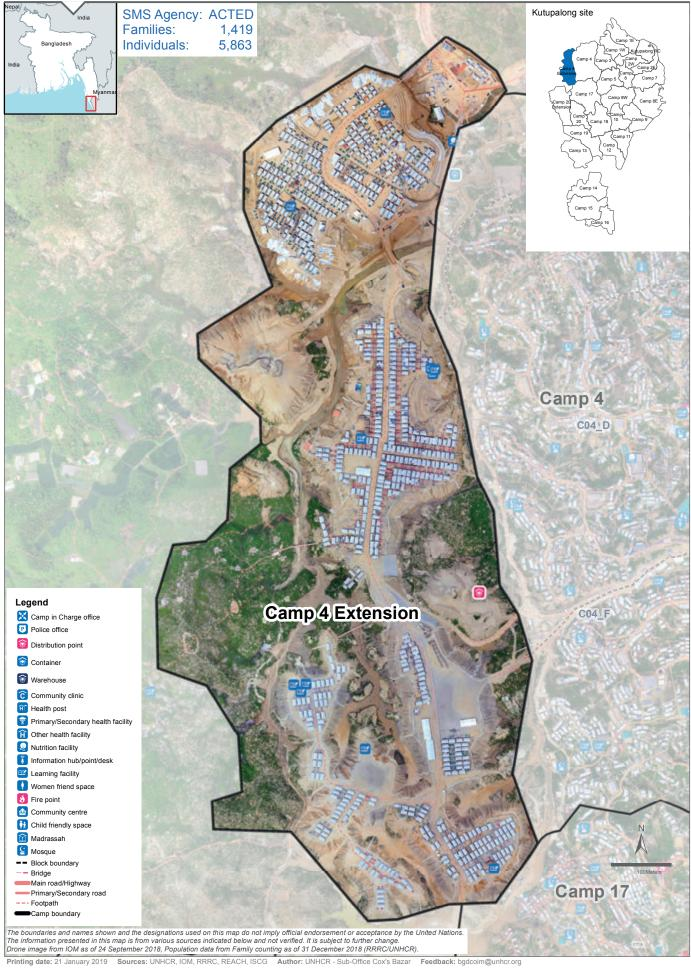
>80%/minimum standard reached

■ Cumulative data as of Dec 2018 unless specified

[★] Beneficiaries presented are estimated and may vary among camps due to change in zone system to camp boundaries during 2018

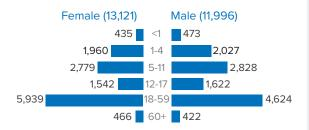


BANGLADESH REFUGEE EMERGENCY Monthly camp profile - Camp 4 Extension December 2018

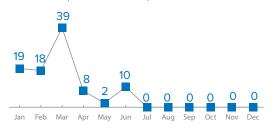


December 2018

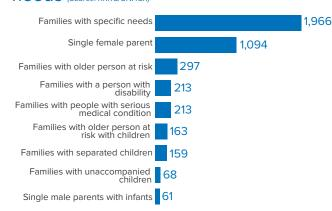
Refugees (individuals) by age and gender breakdown (Source: RRRC/UNHCR)



Trend of new arrivals (individuals) in 2018 (Source: RRRC/UNHCR)



Refugees (HHs) with specific needs (Source: RRRC/UNHCR)



Abu Saleh Md. Obaidullah obaidollah@gmail.com; camp5rrrc@gmail.com +880 17 3129 1855/18 4746 6805 **SMS** Agency DRC Ali Saleh ali.saleh@drc.ngo +880 18 8002 9822 Camp area 615,297 sq.m 6,044 Total households Total individuals 25,117 Population density 16 (sq.m per person) 13,666 Children under 17 yrs. Elephant watch towers 0 219 Fire points 1 Information points 0 Distribution centers 0 Police posts 2,509 Refugees (individuals) relocated from the camp

RRRC

Camp in Charge



Site Management (SM) (Source: UNHCR/DRC)

Camp coordination meeting	Bi-weekly
■ Emergency response coordination meeting	Ad-hoc
Presence of service monitoring agency	Yes
■ Feedback / complaint mechanism functioning	Yes
Safety Unit Volunteer (SUVs) functioning	Yes
No. of partners reached by CCCM trainings	TBC
No. of refugees committees	4

No. of partners' presence by sector (30) Protection (Source: Protection Sector, UNHCR/DRC)

Assessment





No. of child friendly spaces	12
No. of multipurpose centres	0
No. of community centers	2
No. of women friendly spaces	1
No. of individuals benefitting from life skills	2,732
and resilience programme	
No. of individuals at risk of GBV receiving	652
PSS services	
No. of individuals participating in GBV	35,547
prevention programs	
 No. of individuals benefitting from legal assistance/ counselling 	289
Presence of camp protection focal point	Yes

December 2018

Shelter/Site Infrastructure/NFI (Source: Shelter Sector, UNHCR)	k	Health (Source: Health Sector, UNHCR, Protection Sector, DRC) *	
% of HHs received upgraded shelter kits	91	No. of health facilities	5
No. of HHs received tie-down kits	6,047	 No. of children benefitted from psycho-social activities 	5
No. of HHs received LPG assistance (Stove+Cylinder)	4,276	No. of outpatients for medical consultations 57.524	1
No. of HHs received solar lamp	5,473	from the existing total health facility	•
No. of street lights installed	52	No. of Community Health Workers (CHWs)	5
No. of functional street lights	47		
Bridge (including bamboo/culvert) construction (m.)	687	Education (Source: Education Sector, DRC)	
Retaining wall construction (running m.)	490	2 d d d d d d l l	
Footpath/Pathway construction (running m.)	3,289	No. of learning facilities established)
Drainage construction (running m.)	4,269	% of children aged 3-5 enrolled in 2	1
Stair construction (running m.)	2,799	learning spaces	
WASH (Source: UNHCR)		% of children aged 6-14 enrolled in learning spaces)
No. of water points	669	% of children aged 15-17 enrolled in learning spaces	1
No. of functional water points	451	No. of teachers' received foundational	3
No. of latrines	1,869	teaching and content	
No. of functional latrines	1,444	Food Security (Source: WFP)*	
Nutrition (Source: Nutrition Sector, DRC) *		 No. of HHs received general food distribution/e-vouchers 	1
No. of nutritional facilities	2		
 No. of children treated with severe acute malnutrition 	92		

Site management service monitoring

Secto	or	Indicator	Sector standard	November achievement	Current achievement
	Site Management	Presence of camp manager/administrator	Yes/No	Yes	Yes
	Protection	% of persons benefitted from community based protection	100%	100%	217%
	Shelter	Usable area per person (sq.m)	20	16	16
-	WASH	No. of persons per water point	250	33	38
		No. of persons per latrine	20	15	13
	Health	No. of persons per health facility	6,000	6,260	5,023
	Education	% of children access to teaching & learning centre	100%	57%	44%
	Food Security	% of HHs received general food distribution/e-vouchers	100%	92%	91%



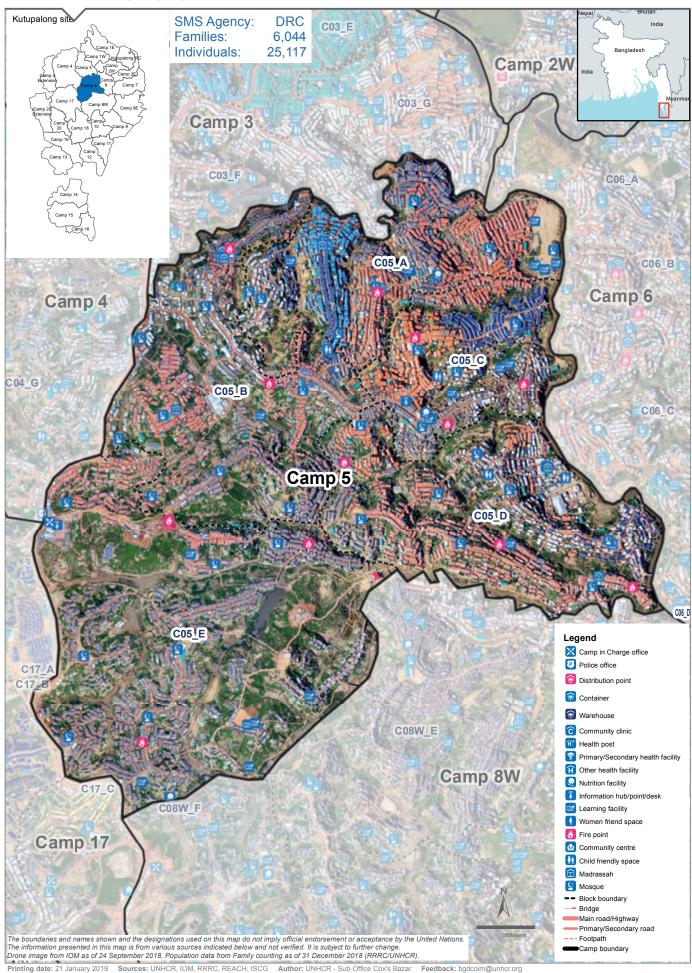
Less than 50%/minimum standard



50-80%/minimum standard

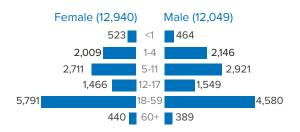






December 2018

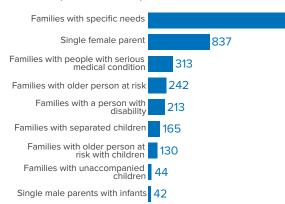
Refugees (individuals) by age and gender breakdown (Source: RRRC/UNHCR)



Trend of new arrivals (individuals) in 2018 (Source: RRRC/UNHCR)



Refugees (HHs) with specific needs (Source: RRRC/UNHCR)



Camp in Charge RRRC Md. AtiquI Islam atiqpostcueb@gmail.com +880 17 3101 1964 **SMS** Agency DRC Md. Shabbir Mortuja shabbir.mortuja@drc.ngo +880 17 7750 0746 Camp area 362,014 sq.m Total households 5,815 Total individuals 24,989 Population density 10 (sq.m per person) 13.789 Children under 17 yrs. Elephant watch towers 0 202 Fire points Information points 0 Distribution centers 0 Police posts 659 Refugees (individuals) relocated from the camp

1.842



Site Management (SM) (Source: UNHCR/DRC)

Camp coordination meeting	Bi-weekly
■ Emergency response coordination meeting	Bi-weekly
Presence of service monitoring agency	Yes
■ Feedback / complaint mechanism functioning	Yes
Safety Unit Volunteer (SUVs) functioning	Yes
No. of partners reached by CCCM trainings	17
No. of refugees committees	5

No. of partners' presence by sector (27) Protection (Source: Protection Sector, UNHCR/DRC)

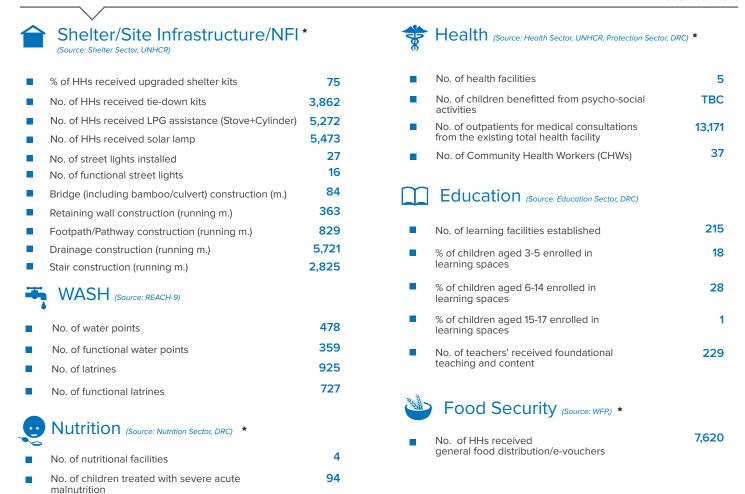




No. of child friendly spaces	2
No. of multipurpose centres	0
No. of community centers	0
No. of women friendly spaces	1
 No. of individuals benefitting from life skills and resilience programme 	575
 No. of individuals at risk of GBV receiving PSS services 	251
 No. of individuals participating in GBV prevention programs 	1,160
 No. of individuals benefitting from legal assistance/ counselling 	0
Presence of camp protection focal point	Yes



December 2018



Site management service monitoring

Sector		Indicator	Sector standard	November achievement	Current achievement
	Site Management	Presence of camp manager/administrator	Yes/No	Yes	Yes
F F	Protection	% of persons benefitted from community based protection	100%	8%	15%
1 9	Shelter	Usable area per person (sq.m)	20	11	11
→ ∨	WASH	No. of persons per water point	250	49	52
		No. of persons per latrine	20	27	27
*	Health	No. of persons per health facility	6,000	4,945	4,998
	Education	% of children access to teaching & learning centre	100%	42%	40%
F	Food Security	% of HHs received general food distribution/e-vouchers	100%	126%	131%



Less than 50%/minimum standard

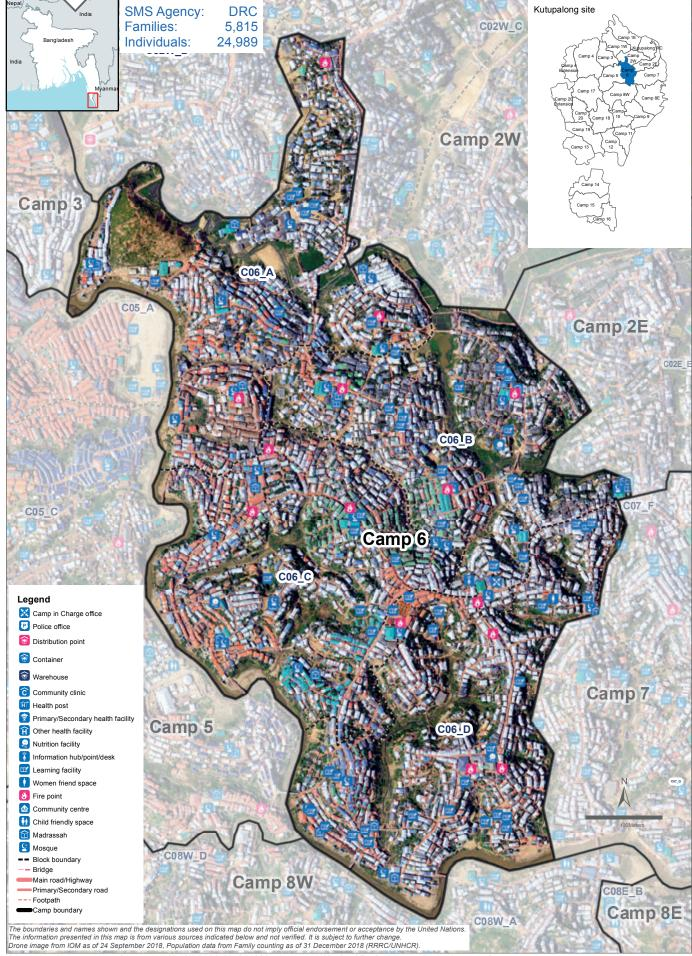


50-80%/minimum standard



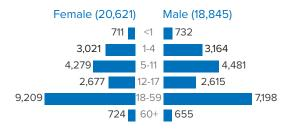






December 2018

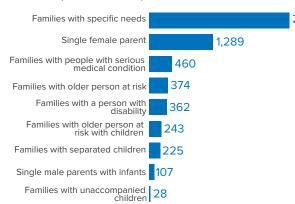
Refugees (individuals) by age and gender breakdown (Source: RRRC/UNHCR)



Trend of new arrivals (individuals) in 2018 (Source: RRRC/UNHCR)



Refugees (HHs) with specific needs (Source: RRRC/UNHCR)



Mr. Md. Mizanur Rahman dr.mizanur71@gmail.com +880 17 3339 9190 **SMS** Agency BRAC Roberts Sila Muthini rs.muthini@brac.net +880 18 4745 5995 Camp area 714,085 sq.m Total households 9,370 Total individuals 39,466 Population density 11 (sq.m per person) 21.680 Children under 17 yrs. Elephant watch towers 0 60 Fire points 2 Information points Distribution centers 2 0 Police posts 3.668 Refugees (individuals) relocated from the camp

RRRC

Camp in Charge



Site Management (SM) (Source: UNHCR/DRC)

Camp coordination meeting	Bi-weekly
■ Emergency response coordination meeting	Ad-hoc
Presence of service monitoring agency	Yes
■ Feedback / complaint mechanism functioning	Yes
Safety Unit Volunteer (SUVs) functioning	Yes
No. of partners reached by CCCM trainings	TBC
No. of refugees committees	5

No. of partners' presence by sector (33) Protection (Source: Protection Sector, UNHCR/DRC)

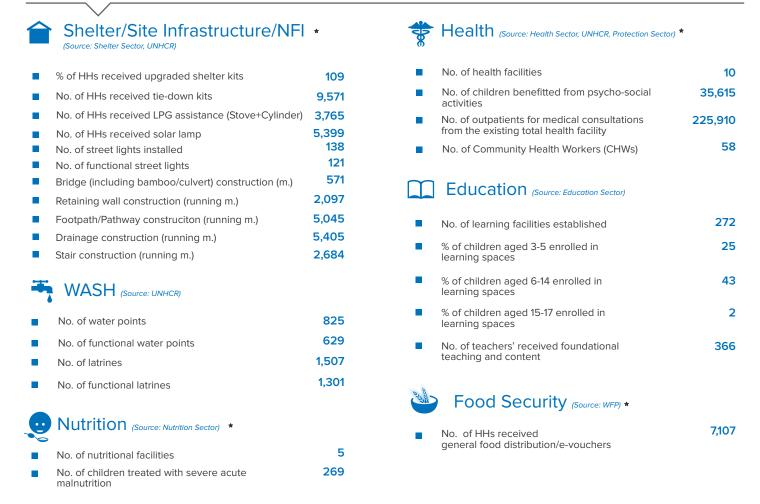
(Source: Sector/Sub-sector 4Ws, DRC)					
AND	Site Management	DRC (SMS)			
	Protection	DRC, BNWLA, MoWCA, MUKTI , PULSE, IOM, SS,			
*	GBV	MUKTI, PULSE, MoWCA			
Liv	Child Protection	DRC, CODEC, MUKTI, PULSE			
	Shelter	DRC, ADRA, BRAC			
=	WASH	BRAC, ACF, DPHE, FRIENDSHIP, NGO Forum, TDH, WVI, Practical Action.			
	NFIs/CRIs	BDRCS, SKB			
.	Nutrition	BRAC, SHED, ACF			
*	Health	CZM, FRIENDSHIP, IOM, SKB, DGHS, BDRC, BRAC			
	Education	CODEC, MUKTI, FRIENDSHIP, DAM, PLAN , SKB, JCF, BRAC			
	Food Security	MUKTI			
O	Assessment	HELVETAS/REACH, NPM/IOM			

No. of child friendly spaces	5
No. of multipurpose centres	0
No. of community centers	0
No. of women friendly spaces	2
No. of individuals benefitting from life skills	2,301
and resilience programme	
No. of individuals at risk of GBV receiving	6,778
PSS services	
No. of individuals participating in GBV	16,313
prevention programs	
No. of individuals benefitting from legal assistance/	0
counselling	
Presence of camp protection focal point	Yes

Camp Profile focused on the effective & efficient rolling out coordination and good governance at camp level, continuity and measuring of services & its minimum standard as being agreed by the respective sectors.

The data used in the camp profile have been extracted from secondary and tertiary sources such as ISCG/Sector/WGs,

December 2018



Site management service monitoring

Secto	r	Indicator	Sector standard	November achievement	Current achievement
	Site Management	Presence of camp manager/administrator	Yes/No	Yes	Yes
	Protection	% of persons benefitted from community based protection	100%	0%	90%
	Shelter	Usable area per person (sq.m)	20	12	12
=	WASH	No. of persons per water point	250	41	48
_		No. of persons per latrine	20	28	26
	Health	No. of persons per health facility	6,000	3,874	3,947
	Education	% of children access to teaching & learning centre	100%	51%	59%
	Food Security	% of HHs received general food distribution/e-vouchers	100%	79%	76%



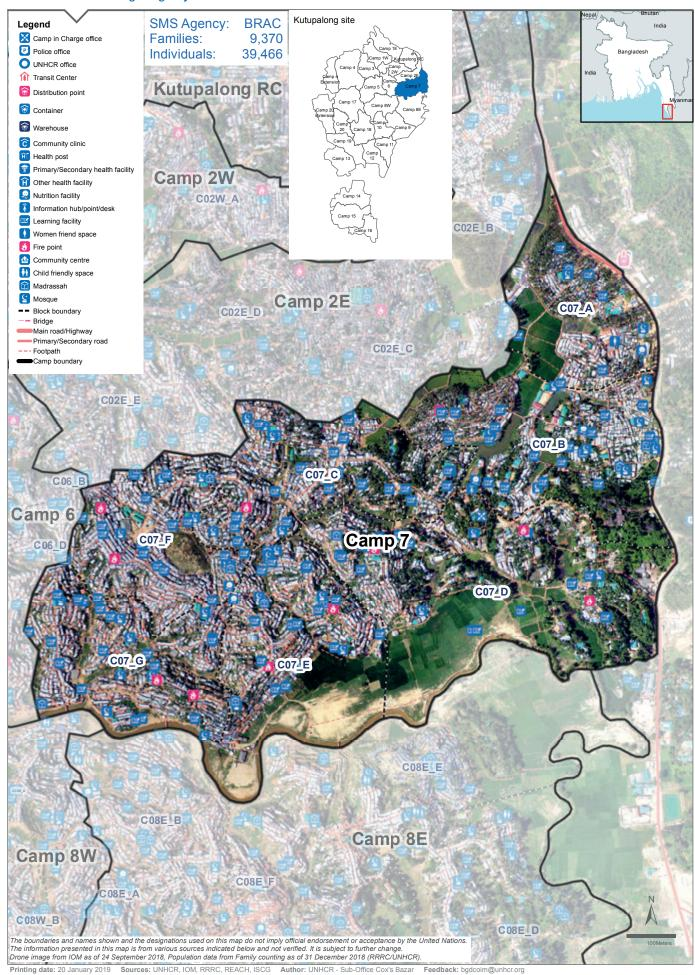
Less than 50%/minimum standard



50-80%/minimum standard

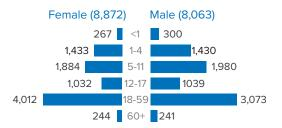




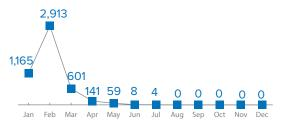


December 2018

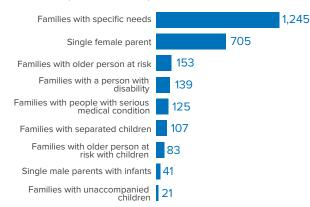
Refugees (individuals) by age and gender breakdown (Source: RRRC/UNHCR)



Trend of new arrivals (individuals) in 2018 (Source: RRRC/UNHCR)



Refugees (HHs) with specific needs (Source: RRRC/UNHCR)



Abu Saleh Md. Obaidullah obaidollah@gmail.com; camp5rrrc@gmail.com +880 17 3129 1855/18 4746 6805 **SMS** Agency **ACTED** Christian Keilbach christian.keilbach@acted.org +880 18 5145 0509 Camp area 954,134 sq.m Total households 4,004 Total individuals 16,935 Population density 42 (sq.m per person) Children under 17 yrs. 9,365 Elephant watch towers 0 Fire points 60 Information points 2 2 Distribution centers 0 Police posts 148 Refugees (individuals) relocated from the camp

Camp in Charge

RRRC



Site Management (SM) (Source: UNHCR/ACTED)

Camp coordination meeting	Monthly
Emergency response coordination meeting	Bi-weekly
Presence of service monitoring agency	Yes
Feedback / complaint mechanism functioning	Yes
Safety Unit Volunteer (SUVs) functioning	Yes
No. of partners reached by CCCM trainings	4
No. of refugees committees	2

No. of partners' presence by sector (35) Protection (Source: Protection Sector, UNHCR/ACTED)

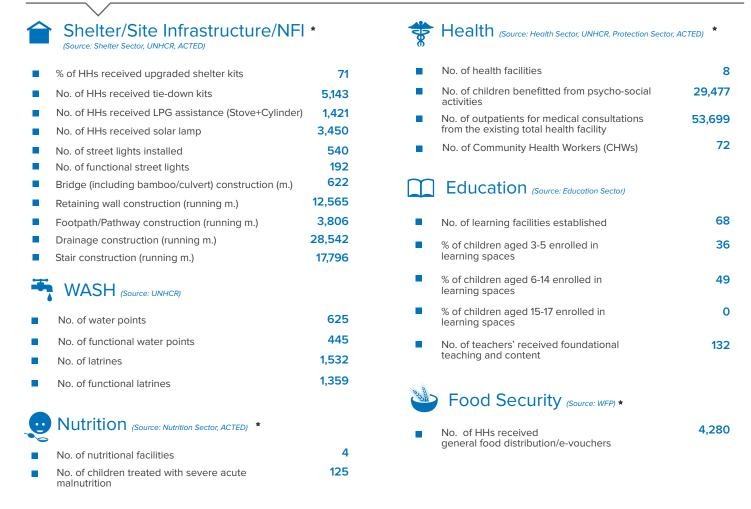
Assessment

(Source: Sector/Sub-sector 4Ws, ACTED)					
AN	Site Management	HELVETAS/ACTED			
*	Protection	BRAC, RI, HI			
*1	GBV	RI			
47	Child Protection	RI, PLAN, HI, AMURT/SKUS, BRAC			
	Shelter	BRAC			
7	WASH	NGOF, CARITAS, DSK, SCI, FRIENDSHIP, MSF-F, Love Army, SPACE, TRC			
	NFIs/CRIs	BDRCS, BRAC			
.	Nutrition	SCI, CWW, SARPV, SHED			
*	Health	RI, SCI, HCB, Global one, RTMI, MSF			
	Education	BRAC, DAM, MUKTI, CODEC, JCF, Friendship International			
3	Food Security	SCI, RIC, WFP, YPSA			
	Environment	IUCN, AF, SSS, BRAC			

HELVETAS/REACH NPM/IOM

No. of child friendly spaces	11
No. of multipurpose centres	2
No. of community centers	2
No. of women friendly spaces	8
No. of individuals benefitting from life skills	15,797
and resilience programme	
No. of individuals at risk of GBV receiving	7,909
PSS services	
No. of individuals participating in GBV	7,919
prevention programs	
No. of individuals benefitting from legal assistance/	0
counselling	
Presence of camp protection focal point	Yes

December 2018



Site management service monitoring

Secto	or	Indicator	Sector standard	November achievement	Current achievement
	Site Management	Presence of camp manager/administrator	Yes/No	Yes	Yes
	Protection	% of persons benefitted from community based protection	100%	91%	98%
	Shelter	Usable area per person (sq.m)	20	45	42
-	WASH	No. of persons per water point	250	22	27
		No. of persons per latrine	20	11	11
	Health	No. of persons per health facility	6,000	2,661	2,117
	Education	% of children access to teaching & learning centre	100%	60%	69%
	Food Security	% of HHs received general food distribution/e-vouchers	100%	114%	107%



Less than 50%/minimum standard



50-80%/minimum standard

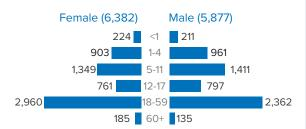




Kutupalong site SMS Agency: ACTED C04 E Families: 4,004 Individuals: 16,935 CO4 F Camp 4 C04_G Camp 5 C17_A C05_E C17_B **Camp 17** Legend X Camp in Charge office C17_C Police office i Distribution point Container Warehouse © Community clinic Health post C20_A Primary/Secondary health facility Other health facility C18 A Nutrition facility Camp 20 Information hub/point/desk Learning facility Women friend space Fire point ⚠ Community centre Child friendly space Madrassah Camp 18 Mosque -- Block boundary - Bridge Main road/Highway Primary/Secondary road -- Footpath Camp boundary C18_B The boundaries and names shown and the designations used on this map do not imply official endorsement or acceptance by the United Nations The information presented in this map is from various sources indicated below and not verified. It is subject to further change. Drone image from IOM as of 24 September 2018, Population data from Family counting as of 31 December 2018 (RRRC/UNHCR).

December 2018

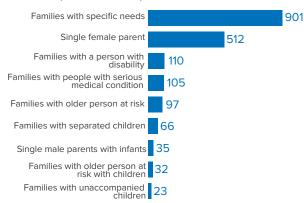
Refugees (individuals) by age and gender breakdown (Source: RRRC/UNHCR)



Trend of new arrivals (individuals) in 2018 (Source: RRRC/UNHCR)



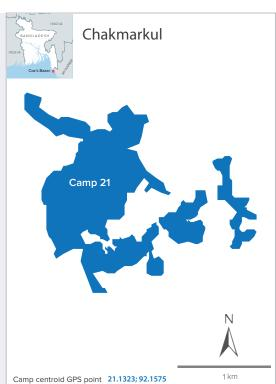
Refugees (HHs) with specific needs (Source: RRRC/UNHCR)



No. of partners' presence by sector (24) Protection (Source: Protection Sector, UNHCR/ADRA)



Camp in Charge	RRRC				
Kazi Faruk Ahmed					
kazifarukdae@gmail.com					
+880 17 1102 1107					
SMS Agency	ADRA				
Anwar Hossain					
anwar@adrabd.org					
+880 17 1246 9105					
Camp area 404,103 sq.m					
Total households	3,010				
Total individuals	12,259				
Population density	33				
(sq.m per person)					
Children under 17 yrs.	6,632				
Elephant watch towers	6				
Fire points	60				
Information points	2				
Distribution centers	1				
Police posts	0				
Refugees (individuals) relocated from the camp	1,186				



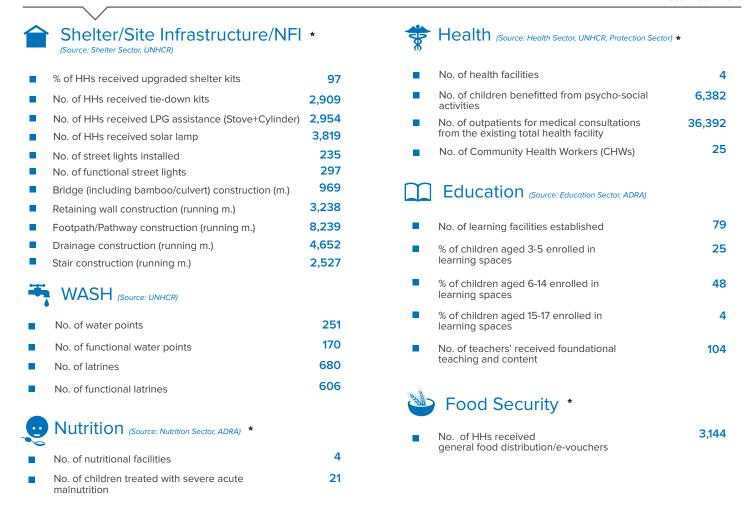
Site Management (SM) (Source: UNHCR/ADRA)

Camp coordination meeting	Bi-weekly
Emergency response coordination meeting	Bi-weekly
Presence of service monitoring agency	Yes
Feedback / complaint mechanism functioning	Yes
Safety Unit Volunteer (SUVs) functioning	Yes
No. of partners reached by CCCM trainings	0
No. of refugees committees	3

No. of child friendly spaces	12
No. of multipurpose centres	0
No. of community centers	1
No. of women friendly spaces	1
No. of individuals benefitting from life skills	1,292
and resilience programme	
No. of individuals at risk of GBV receiving	675
PSS services	
No. of individuals participating in GBV	11,859
prevention programs	
No. of individuals benefitting from legal assistance/	1,013
counselling	
Presence of camp protection focal point	Yes



December 2018



Site management service monitoring

Secto	or	Indicator	Sector standard	November achievement	Current achievement
	Site Management	Presence of camp manager/administrator	Yes/No	Yes	Yes
	Protection	% of persons benefitted from community based protection	100%	100%	139%
	Shelter	Usable area per person (sq.m)	20	22	33
-	WASH	No. of persons per water point	250	50	49
		No. of persons per latrine	20	21	18
	Health	No. of persons per health facility	6,000	4,095	3,065
	Education	% of children access to teaching & learning centre	100%	38%	66%
	Food Security	% of HHs received general food distribution/e-vouchers	100%	103%	104%



Less than 50%/minimum standard



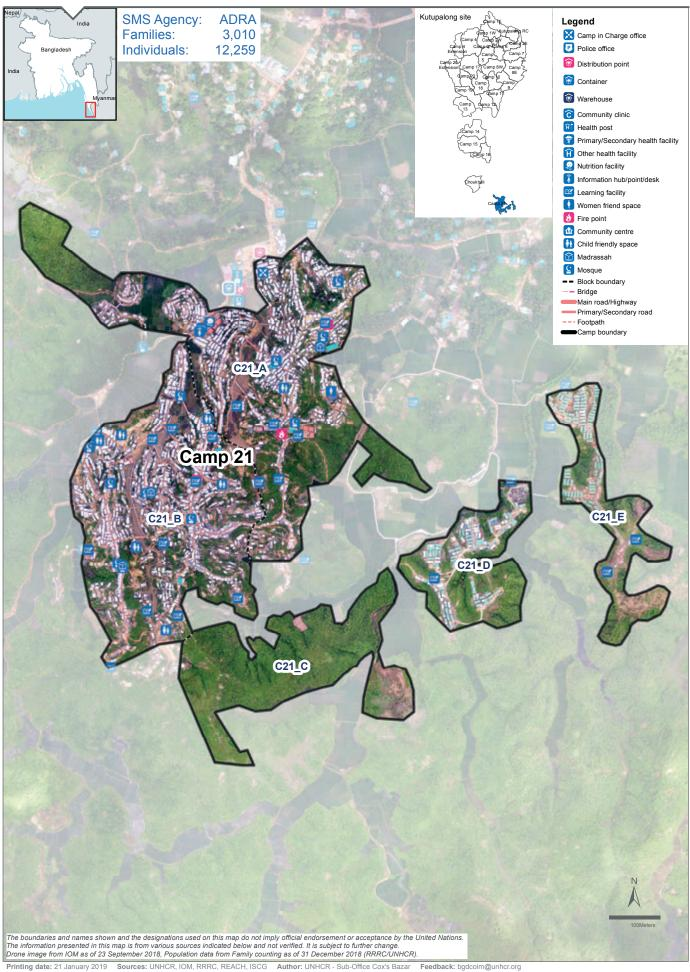
50-80%/minimum standard





BANGLADESH REFUGEE EMERGENCY Monthly camp profile - Camp 21

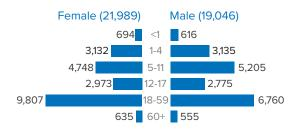
December 2018



Monthly camp profile: Camp 26 (NYP EXT)

December 2018

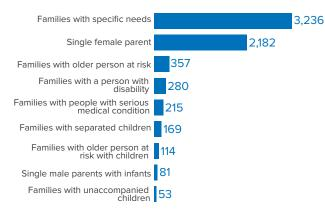
Refugees (individuals) by age and gender breakdown (Source: RRRC/UNHCR)

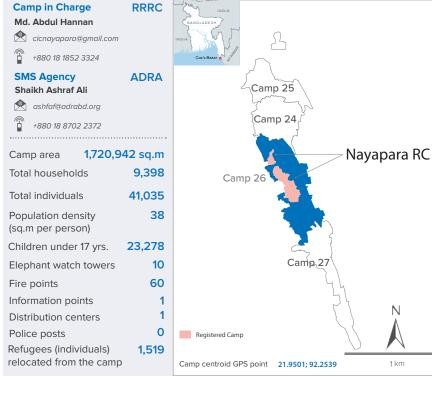


Trend of new arrivals (individuals) in 2018 (Source: RRRC/UNHCR)



Refugees (HHs) with specific needs (Source: RRRC/UNHCR)





Site Management (SM) (Source: UNHCR/ADRA)

Camp co	pordination meeting	Bi-weekly
■ Emergen	cy response coordination meeting	Bi-weekly
Presence	e of service monitoring agency	Yes
Feedbac	k / complaint mechanism functioning	Yes
Safety United States 1	nit Volunteer (SUVs) functioning	Yes
No. of pa	artners reached by CCCM trainings	TBC
No. of re	fugees committees	3

No. of partners' presence by sector (23) Protection (Source: Protection Sector, UNHCR/ADRA)

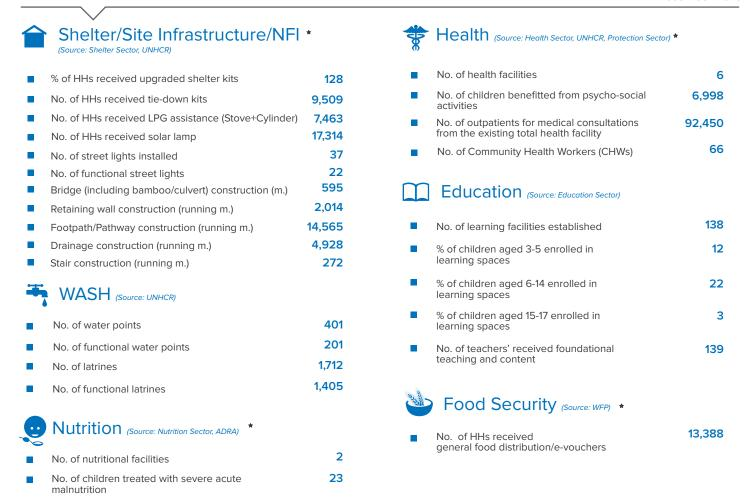


No. of child friendly spaces	10
No. of multipurpose centres	0
No. of community centers	1
No. of women friendly spaces	3
No. of individuals benefitting from life skills	459
and resilience programme	
No. of individuals at risk of GBV receiving	3,744
PSS services	
No. of individuals participating in GBV	2,546
prevention programs	
No. of individuals benefitting from legal assistance/	28
counselling	
Presence of camp protection focal point	Yes



Monthly camp profile: Camp 26 (NYP EXT)

December 2018



Site management service monitoring

Secto	r	Indicator	Sector standard	November achievement	Current achievement
	Site Management	Presence of camp manager/administrator	Yes/No	Yes	Yes
	Protection	% of persons benefitted from community based protection	100%	38%	39%
	Shelter	Usable area per person (sq.m)	20	42	42
-	WASH	No. of persons per water point	250	153	102
		No. of persons per latrine	20	27	24
	Health	No. of persons per health facility	6,000	6,877	6,839
	Education	% of children access to teaching & learning centre	100%	23%	32%
	Food Security	% of HHs received general food distribution/e-vouchers	100%	107%	142%



Less than 50%/minimum standard



50-80%/minimum standard



>80%/minimum standard reached



Nayapara site C24 D SMS Agency: **ADRA** Families: 9,398 41,035 Individuals: Camp 24 C24 G C26_H Nayapara RC Legend X Camp in Charge office Police office O UNHCR office S Distribution point **Camp 26** Container Warehouse Community clinic C26 D Health post Primary/Secondary health facility (i) Other health facility Nutrition facility Information hub/point/desk Learning facility Women friend space Fire point C27_A iii Child friendly space Madrassah Mosque Camp 27 -- Block boundary ─ Bridge
Main road/Highway Primary/Secondary road -- Footpath

■Camp boundary The boundaries and names shown and the designations used on this map do not imply official endorsement or acceptance by the United Nations The information presented in this map is from various sources indicated below and not verified. It is subject to further change. Drone image from IOM as of 10 September 2018, Population data from Family counting as of 31 December 2018 (RRRC/UNHCR).

Printing date: 21 January 2019 Sources: UNHCR, IOM, RRRC, REACH, ISCG Author: UNHCR - Sub-Office Cox's Bazar Feedback: bgdcoim@unhcr.org

Jadimura

Camp 25

Camp 24

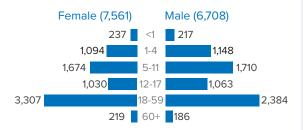
Camp 26

Camp 27

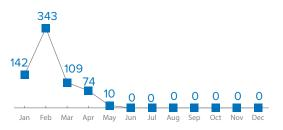
Monthly camp profile: Camp 27

December 2018

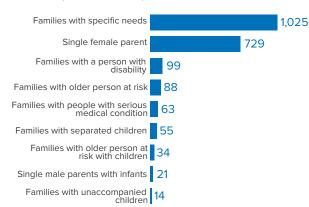
Refugees (individuals) by age and gender breakdown (Source: RRRC/UNHCR)



Trend of new arrivals (individuals) in 2018 (Source: RRRC/UNHCR)



Refugees (HHs) with specific needs (Source: RRRC/UNHCR)




Camp in Charge RRRC Mr. Md. Rafiqul Islam rafiquesaratoil@gmail.com +880 17 1210 4779 **SMS** Agency **ADRA** Md. Rafiqul Islam rofiq@adrabd.org +880 17 1802 7690 Camp area 1,334,319 sq.m Total households Total individuals 14,269 Population density 65 (sq.m per person) 8.173 Children under 17 yrs. Elephant watch towers 2 60 Fire points 1 Information points 2 Distribution centers 0 Police posts 0 Refugees (individuals) relocated from the camp

Camp centroid GPS point 21.9356; 92.2613 Site Management (SM) (Source: UNHCR/ADRA)

Camp coordination meeting	Bi-weekly
■ Emergency response coordination meeting	Bi-weekly
Presence of service monitoring agency	Yes
■ Feedback / complaint mechanism functioning	Yes
Safety Unit Volunteer (SUVs) functioning	Yes
No. of partners reached by CCCM trainings	1
No. of refugees committees	30

No. of partners' presence by sector (18) Protection (Source: Protection Sector, UNHCR/ADRA)



No. of child friendly spaces	7
No. of multipurpose centres	0
No. of community centers	0
No. of women friendly spaces	1
 No. of individuals benefitting from life skills and resilience programme 	1,931
No. of individuals at risk of GBV receiving PSS services	547
 No. of individuals participating in GBV prevention programs 	589
 No. of individuals benefitting from legal assistar counselling 	nce/ 5
Presence of camp protection focal point	Yes



Monthly camp profile: Camp 27

December 2018

	Shelter/Site Infrastructure/NFI (Source: Shelter Sector, UNHCR)	*		Health (Source: Health Sector, UNHCR, Protection Sector)	*
	% of HHs received upgraded shelter kits	113	•	No. of health facilities	2
	No. of HHs received tie-down kits	4,693	•	No. of children benefitted from psycho-social activities	8,024
	No. of HHs received LPG assistance (Stove+Cylinder)	2,387		No. of outpatients for medical consultations	22,918
	No. of HHs received solar lamp	7,511	_	from the existing total health facility	22,310
	No. of street lights installed	276	•	No. of Community Health Workers (CHWs)	28
	No. of functional street lights	174			
	Bridge (including bamboo/culvert) construction (m.)	318	\bigcap	Education (Source: Education Sector, ADRA)	
	Retaining wall construction (running m.)	570			
	Footpath/Pathway construction (running m.)	12,537		No. of learning facilities established	59
	Drainage construction (running m.)	4,407		% of children aged 3-5 enrolled in	22
	Stair construction (running m.)	488		learning spaces	
=	WASH (Source: REACH-9)		•	% of children aged 6-14 enrolled in learning spaces	34
•	No. of water points	256	•	% of children aged 15-17 enrolled in learning spaces	1
	No. of functional water points	194		No. of teachers' received foundational	71
	No. of latrines	1,386		teaching and content	
•	No. of functional latrines	1,106		Food Security (Source: WFP) *	
O	Nutrition (Source: Nutrition Sector, ADRA) *			No. of HHs received general food distribution/e-vouchers	3,712
	No. of nutritional facilities	1			
	No. of children treated with severe acute malnutrition	40			

Site management service monitoring

Secto	or	Indicator	Sector standard	November achievement	Current achievement	
	Site Management	Presence of camp manager/administrator	Yes/No	Yes	Yes	
	Protection	% of persons benefitted from community based protection	100%	100%	12%)
	Shelter	Usable area per person (sq.m)	20	93	94	
-	WASH	No. of persons per water point	250	77	56	
		No. of persons per latrine	20	19	10	
	Health	No. of persons per health facility	6,000	4,781	4,756	
	Education	% of children access to teaching & learning centre	100%	52%	50%	
	Food Security	% of HHs received general food distribution/e-vouchers	100%	126%	118%	



Less than 50%/minimum standard



50-80%/minimum standard



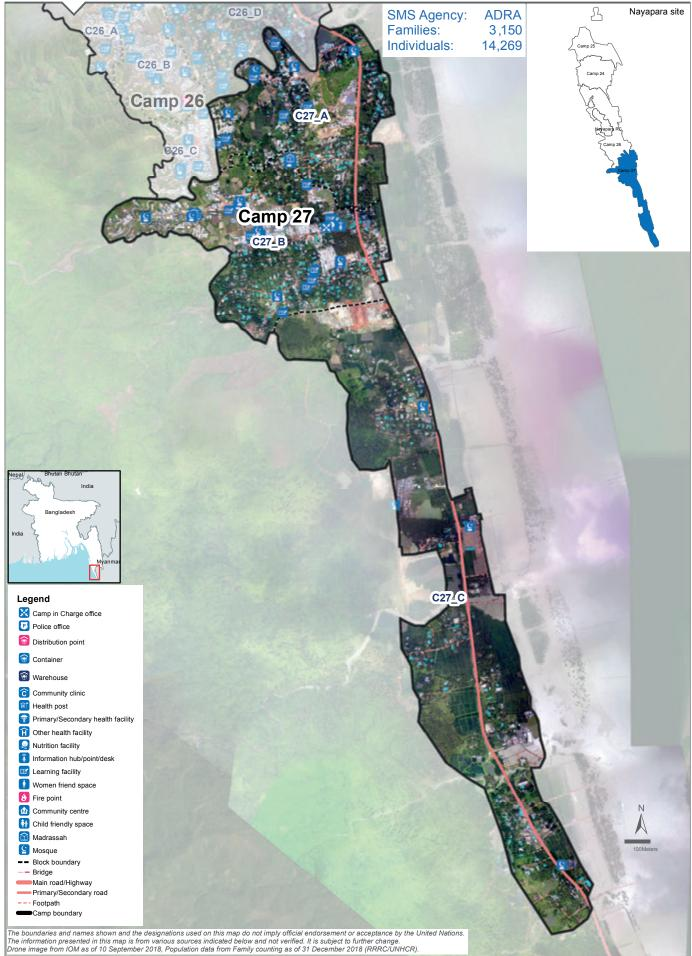
>80%/minimum standard reached

Note: ■ TBC (To Be Confirmed)

[■] Cumulative data as of Dec 2018 unless specified

[★] Beneficiaries presented are estimated and may vary among camps due to change in zone system to camp boundaries during 2018

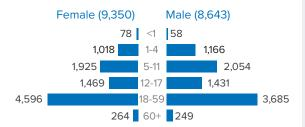




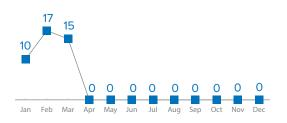
Monthly camp profile: Kutupalong RC

December 2018

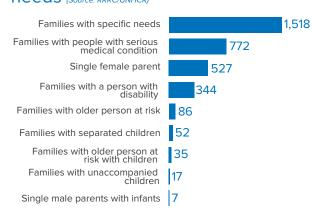
Refugees (individuals) by age and gender breakdown (Source: RRRC/UNHCR)



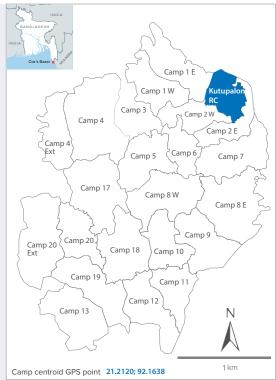
Trend of new arrivals (individuals) in 2018 (Source: RRRC/UNHCR)



Refugees (HHs) with specific needs (Source: RRRC/UNHCR)



Camp in Charge RRRC Md. Rezaul Karim camp2rrrc@gmail.com +880 18 1935 9953 **SMS** Agency **BRAC** Roberts Sila Muthini rs.muthini@brac.net +880 17 0127 0739 Camp area 381,340 sq.m 3,546 Total households Total individuals 17,993 Population density 18 (sq.m per person) 9.199 Children under 17 yrs. Elephant watch towers 0 45 Fire points Information points Distribution centers Police posts 8 Refugees (individuals) relocated from the camp




Site Management (SM) (Source: UNHCR/BRAC)

Camp coordination meeting	Monthly
Emergency response coordination meeting	Ad-hoc
Presence of service monitoring agency	Yes
Feedback / complaint mechanism functioning	Yes
Safety Unit Volunteer (SUVs) functioning	Yes
No. of partners reached by CCCM trainings	6
No. of refugees committees	0

No. of partners' presence by sector (14) Protection (Source: Protection Sector, UNHCR)

(Source: Sector/Sub-sector 4Ws, BRAC)

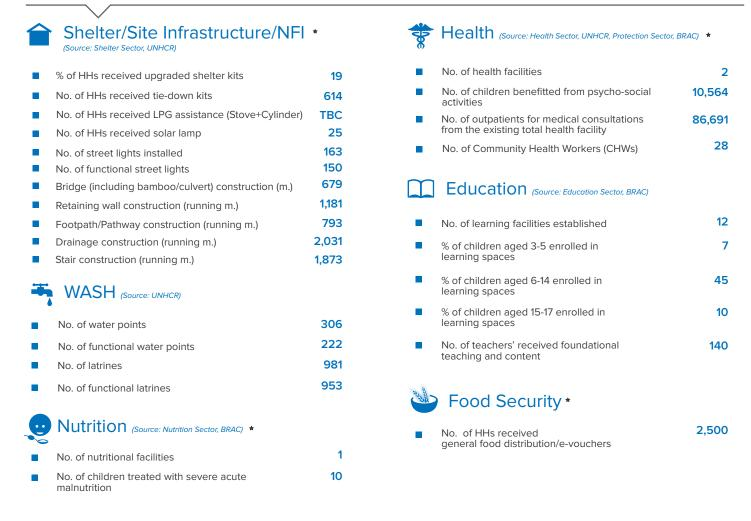


No. of child friendly spaces	1
No. of multipurpose centres	0
No. of community centers	1
No. of women friendly spaces	1
No. of individuals benefitting from life skills	2,957
and resilience programme	
No. of individuals at risk of GBV receiving	5,507
PSS services	
No. of individuals participating in GBV	14,090
prevention programs	
No. of individuals benefitting from legal assistance/	228
counselling	
Presence of camp protection focal point	Yes



Monthly camp profile: Kutupalong RC

December 2018



Site management service monitoring

Secto	r	Indicator	Sector standard	November achievement	Current achievement
	Site Management	Presence of camp manager/administrator	Yes/No	Yes	Yes
	Protection	% of persons benefitted from community based protection	100%	100%	668%
	Shelter	Usable area per person (sq.m)	20	18	18
-	WASH	No. of persons per water point	250	131	59
		No. of persons per latrine	20	51	18
Doc	Health	No. of persons per health facility	6,000	8,972	8,997
	Education	% of children access to teaching & learning centre	100%	61%	57%
	Food Security	% of HHs received general food distribution/e-vouchers	100%	71%	71%



Less than 50%/minimum standard



50-80%/minimum standard



>80%/minimum standard reached

Note: ■ TBC (To Be Confirmed)

Cumulative data as of Dec 2018 unless specified

Beneficiaries presented are estimated and may vary among camps due to change in zone system to camp boundaries during 2018

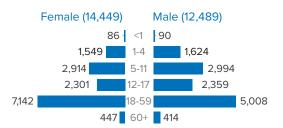


SMS Agency: **BRAC** Legend Families: 3,546 XX Camp in Charge office Police office Individuals: 17,993 UNHCR office istribution point Container Warehouse Community clinic ז Health post Primary/Secondary health facility (i) Other health facility Nutrition facility Information hub/point/desk Learning facility Women friend space Fire point thild friendly space C01E_F Madrassah Mosque Camp 1E -- Block boundary Bridge ■Main road/Highway Primary/Secondary road -- Footpath C01E_G Kutupalong RC CO2E A Kutupalong site Camp 2W C02W A CO2E B Camp 2E C02E_D The boundaries and names shown and the designations used on this map do not imply official endorsement or acceptance by the United The information presented in this map is from various sources indicated below and not verified. It is subject to further change. Drone image from IOM as of 24 September 2018, Population data from Family counting as of 31 December 2018 (RRRC/UNHCR). CO2E C Printing date: 21 January 2019 Sources: UNHCR, IOM, RRRC, REACH, ISCG Author: UNHCR - Sub-Office Cox's Bazar

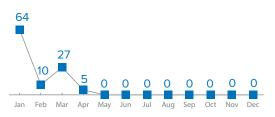
Monthly camp profile: Nayapara RC

December 2018

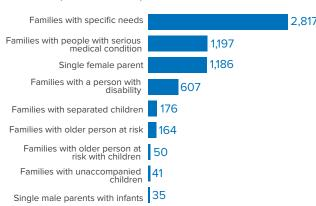
Refugees (individuals) by age and gender breakdown (Source: RRRC/UNHCR)



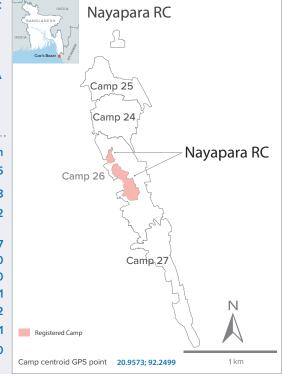
Trend of new arrivals (individuals) in 2018 (Source: RRRC/UNHCR)



Refugees (HHs) with specific needs (Source: RRRC/UNHCR)

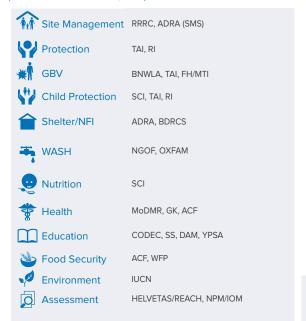


Camp in Charge RRRC Md. Abdul Hannan cicnayapara@gmail.com +880 18 1852 3324 **SMS** Agency **ADRA** Manzur-UL-Hasan manzur@adrabd.org +880 17 1194 3817 Camp area 322,311 sq.m Total households 5,705 Total individuals 26,928 Population density (sq.m per person) 13.917 Children under 17 yrs. Elephant watch towers 0 Fire points 60 Information points 2 Distribution centers Police posts 1 Refugees (individuals) 0 relocated from the camp



Site Management (SM) (Source: UNHCR/ADRA)

Camp coordination meeting	Bi-weekly
■ Emergency response coordination meeting	Bi-weekly
■ Presence of service monitoring agency	Yes
■ Feedback / complaint mechanism functioning	Yes
Safety Unit Volunteer (SUVs) functioning	Yes
No. of partners reached by CCCM trainings	0
No. of refugees committees	1

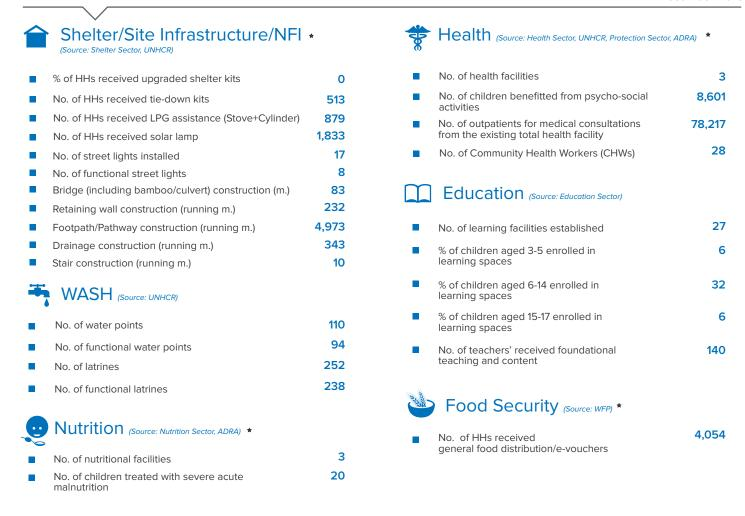


No. of partners' presence by sector (19) Protection (Source: Protection Sector, UNHCR/ADRA)

No. of child friendly spaces	1
No. of multipurpose centres	0
No. of community centers	0
No. of women friendly spaces	1
No. of individuals benefitting from life skills	3,877
and resilience programme	
No. of individuals at risk of GBV receiving	450
PSS services	
No. of individuals participating in GBV	680
prevention programs	
No. of individuals benefitting from legal assistance/	204
counselling	
Presence of camp protection focal point	Yes

Monthly camp profile: Nayapara RC

December 2018



Site management service monitoring

Sector	Indicator	Sector standard	November achievement	Current achievement
Site Management	Presence of camp manager/administrator	Yes/No	Yes	Yes
Protection	% of persons benefitted from community based protection	100%	100%	152%
Shelter	Usable area per person (sq.m)	20	12	10
WASH	No. of persons per water point	250	220	245
	No. of persons per latrine	20	33	107
Health	No. of persons per health facility	6,000	13,500	8,976
Education	% of children access to teaching & learning centre	100%	42%	40%
Food Security	% of HHs received general food distribution/e-vouchers	100%	71%	71%



Less than 50%/minimum standard



50-80%/minimum standard



>80%/minimum standard reached



