

MUNHCR North-West Tanzania

Nyarugusu Camp Profile 31 0ct 17

TANZANIA

Camp Opened: 16 November 1996

CAMP OVERVIEW

Coordinates: Lat 4°12'44.951"S Lon 30°23'22.191"E Camp Extent: 1,199.8 Hectares

Av. Camp Area/Person 90 m² Distance from border: 37 km

Region/District: Kigoma / Kasulu

of Partners: 24 Admin divisions: 12 Zones, 142 Villages

Authority: Ministry of Home Affairs (MHA) - Government of

United Rep. of Tanzania

CURRENT SERVICES

Following Services are available in the camp:

1Hospital, 2 Health Centers, 5 Health Posts; 20 Primary Schools (12 for the congolease popuplation and 8 for the burudian population); 6 Secondary Schools (4 for the congolese population and 2 for the burundian population); 3 Youth Centers, 2 Women's Centers; 3 Distribution Centers; 2 Police Posts; 1 Common Market; 2 Community based Rehabilitation Centers; 148 Solars Streets lights.

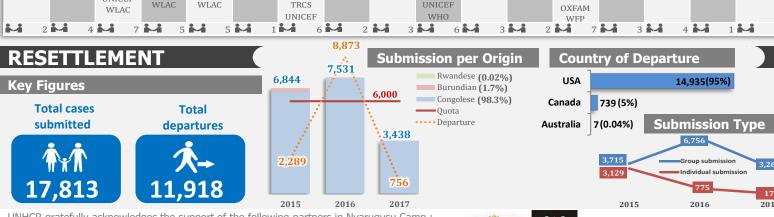
COMMUNITY ORGANIZATION

The Camp Community Organization is structured around three administrative layers, which are Zones, Villages and Clusters. Each organizational level has its representatives with currently 631 clusters leaders, 142 Village leaders and 12 Zonal leaders.

SECTORS OVERVIEW Reporting Month: September 2017 for Minimum Sector Achieved Indicator **Target Actors** Livelihood and eduction Standard 100% 60% % of families receiving CRIs CCCM UNHCR, NRC 8 % of actors regularly participating in CCCM meetings 100% % of PoCs registered and documentation issued according to UNHCR 100% 100% Protection standards UNHCR, IRC \otimes 1350 948 # of individuals who received SGBV MSR support % of households living in adequate dwellings (Transitional Shelters) Shelter **AIRD** \bigcirc # of Km of road constructed and maintained (Burundian) 20 # litres of safe drinking water per persons per day **WASH OXFAM** \bigcirc 40% 54% % of households with family latrines % of refugees receive timely monthly food assistance 100% 100% Food ADRA, WFP 100% 100% % of required food quantity distributed (2,100 kcal) \bigcirc Crude Mortality Rate (CMR) - per 1,000 population/mth (Burundian) 0.7 MSF-CH. TRCS Health \bigcirc Crude Mortality Rate (CMR) - per 1,000 population/mth (Congolese) 0.7 0.4 <1 % of children (6-14 yrs) enrolled in primary education (Burundian) 100% 75% **Education IRC** % of children (6-14 yrs) enrolled in primary education (Congolese) 100% 92% # of start-up kits/cash provided (Burundian) 1,060 1,453 GNTZ. IRC. Livelihood **OXFAM** # of refugees provided with financial services (Burundian) ① Target borderline (≥75% of the target) Target reached or exceeded Target not met (<75% of the target)</p>

WHO DOES WHAT WHERE (3W)



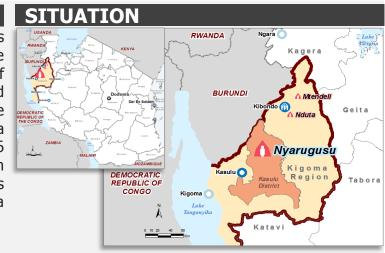


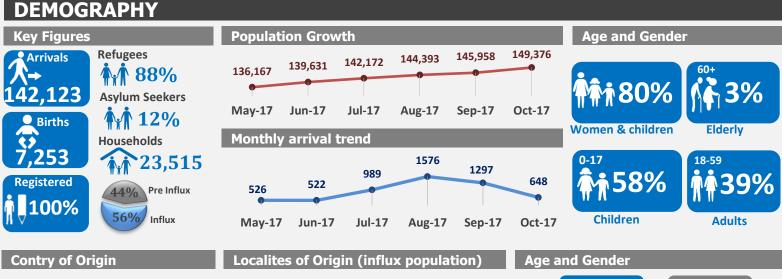
Population: 149,376

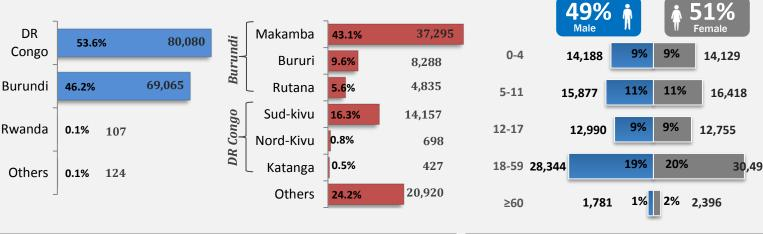
BACKGROUND

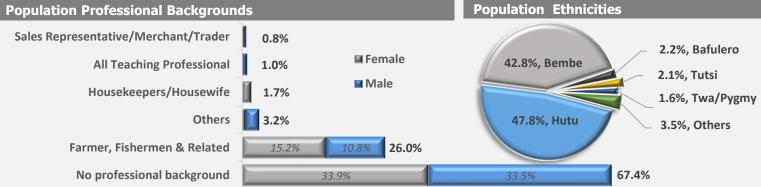
The Camp was opened in November 1996 to host Persons of Concern fleeing conflicts in DRC. Prior to April 2015, the camp hosted 65,000 DRC and 2,400 Burundian Persons of Concern. 84,961 Burundians arrived between April and October 2015 were being hosted in Nyarugusu before relocation of close to 40,000 Burundian refugees to Nduta and Mtendeli between October 2015 and February 2016 The camp continues to receive Asylum Seekers mainly from DRC, amidst a resettlement process that is mainly targeting Congolese who arrived in Tanzania between 1994 and 2005.

Camp Phase: Emergency









UNHCR gratefully acknowledges the support of the following partners in Nyarugusu Camp





































This document is prepared by Creation Date: 06 Nov. 2017 KHOKHAR@unhcr.org, ZOLAV@unhcr.org or visit